3740 W. Colorado Avenue

Acquisition of Property for the West Colorado Avenue Reconstruction Project 31st Street to U.S. Highway 24

City Council Work Session Monday, May 22, 2017





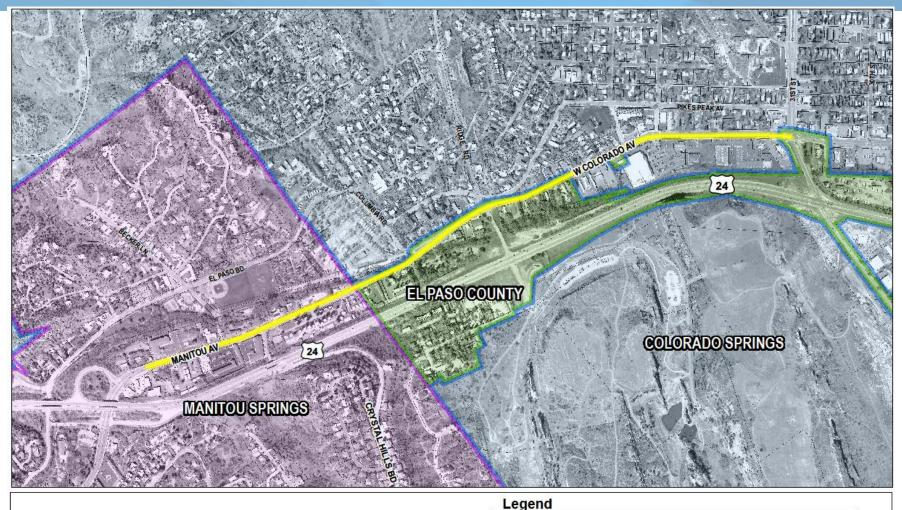
PRESENTATION OUTLINE

- West Colorado Avenue Project Overview
- Property Overview
- City's Appraisal
- Negotiations with Owner
- Staff Request

WEST COLORADO AVENUE PROJECT Spans 3 Jurisdictions

Colorado Avenue





WEST COLORADO AVENUE PROJECT ELEMENTS



- "Slow and social" 3-lane roadway with bike lanes
- Sidewalk with curb and gutter both sides
- Underground electric and street lighting
- New storm sewer system Upgraded sanitary sewer
- Adams Crossing Bridge and Creek re-alignment
- Continuous Midland trail, with pedestrian bridge
- New/upgraded signalized intersections at Ridge Road and Columbia Street

Columbia Road/Adams Crossing



- Road shift north (former trolley alignment)
- New Adams Crossing Bridge to accommodate 100-yr flood event
- Midland Trail underpass at Adams Crossing Bridge
- New wall along north side of Colorado Avenue adjacent to Fountain Creek
- 1,000 feet of Fountain Creek realignment
- New pedestrian bridge over Fountain Creek near the Manitou sign

WEST COLORADO AVENUE PROJECT BUDGET - SOURCES



Current Project Budget:	\$30,930,475
PPRTA	\$24,078,000
RAMP Devolution Funds	\$2,602,475
CDOT RPP Funds	\$800,000
CSU Water and Sanitary	\$2,670,000
Other (MS URA, City Parks)	\$780,000

PROPERTY LOCATION





PROPERTY CONFIGURATION 2 APNS





3740 WEST COLORADO – PROPERTY DATA



- 14,235 square foot lot (0.29 acres)
- Zoned C5
- Irregularly shaped Approximately 55-60 feet wide (north/south)
- Setbacks make it difficult to develop
- 534 Square feet of improvements, constructed 1954
- Property not served by municipal water/sewer
- Sold to current Owner July 31, 2014 \$60,000
- Subject to seller-carry promissory note and deed of trust

PANORAMIC VIEW OF PROPERTY FROM WEST COLORADO AVENUE (JUNE 2016)






STRUCTURE FIRE – FEBRUARY 25, 2017 POST – FIRE PANORAMA






VIEW FROM MIDLAND TRAIL (MAY 2017)







WEST COLORADO – APPRAISAL DATA



- Appraised by City March 3, 2017 -\$64,100 - \$4.50/SF
- Improvements do not contribute value (before or after fire)


Columbia Road Intersection - Present





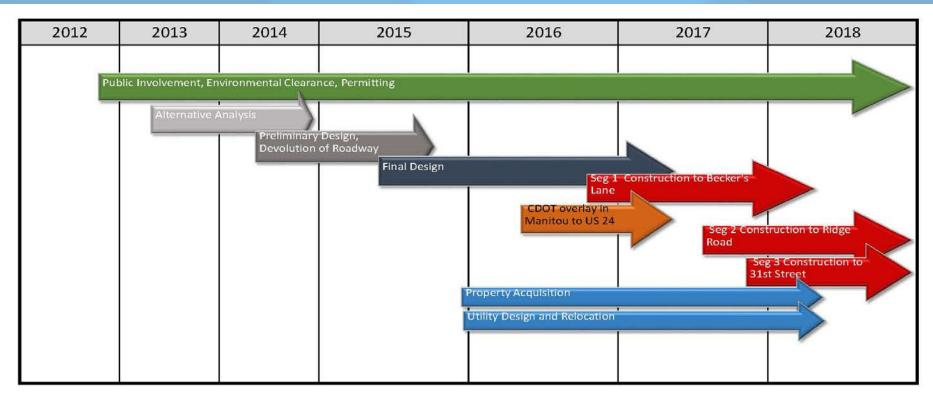
Columbia Road Intersection - Future





WEST COLORADO AVENUE PROJECT SCHEDULE





- Adams Crossing Bridge/Creek/Trail Improvements
 Commence Fall 2017
- Require possession of 3740 West Colorado Avenue September 2017

3740 WEST COLORADO – CITY ACQUISITION PROCESS



- Notice of Intent to Acquire Property
 - August 1, 2016 Mailed to address of record undeliverable
 - September 30, 2016 Emailed Notice to Owner
 - Notice disclosed Owner's option to have property appraised at City expense
- Web meeting with Owner review need for property Nov. 23, 2016
- Appraisal Site Inspection (access to structure prohibited) Dec. 1, 2016
- Structure Fire at Property February 25, 2017
- Appraisal Post-fire inspection (external inspection) March 3, 2017
- Offer to Acquire Property Mar. 22, 2017 (based on March 3, 2017 appraisal)
- Final Offer May 4, 2017 (based on March 3, 2017 appraisal)
- 90 Day Relocation Notice May 4, 2017
 - Offer of move benefits if owner has personal property
- Total contacts/attempts to contact Owner: 37
- Owner has not provided independent appraisal or counteroffer.
 Owner wants to redesign project.

3740 WEST COLORADO – STAFF REQUEST



- Resolution to Authorize
 - Possession & Use Agreement <u>and</u>
 Eminent Domain
- Timing
 - June 13, 2017 Formal Council Meeting