

FIGURE 3

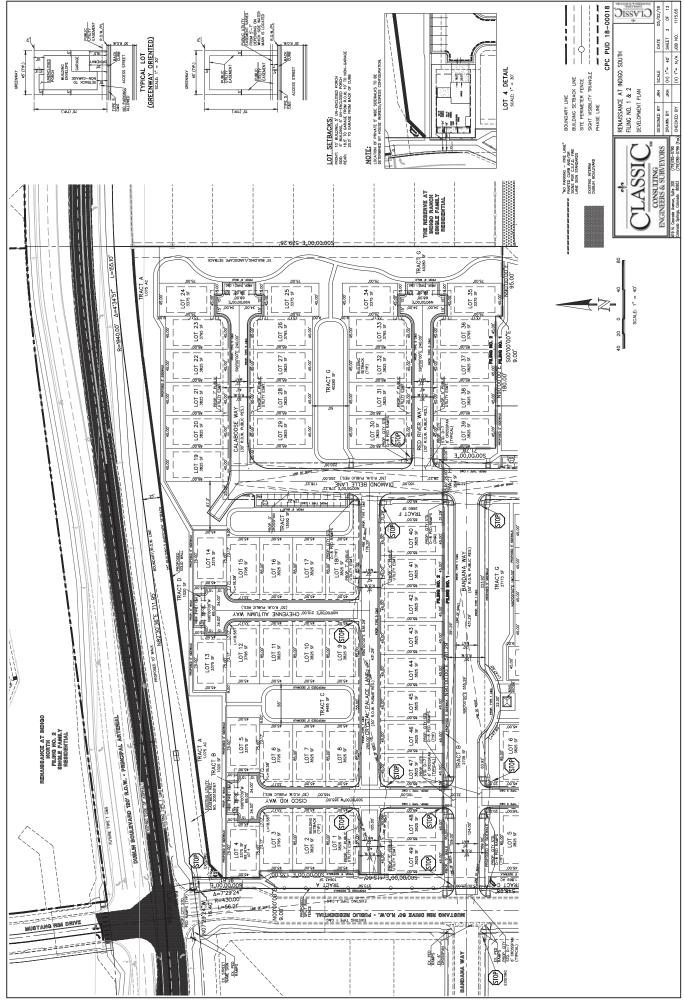


FIGURE 3

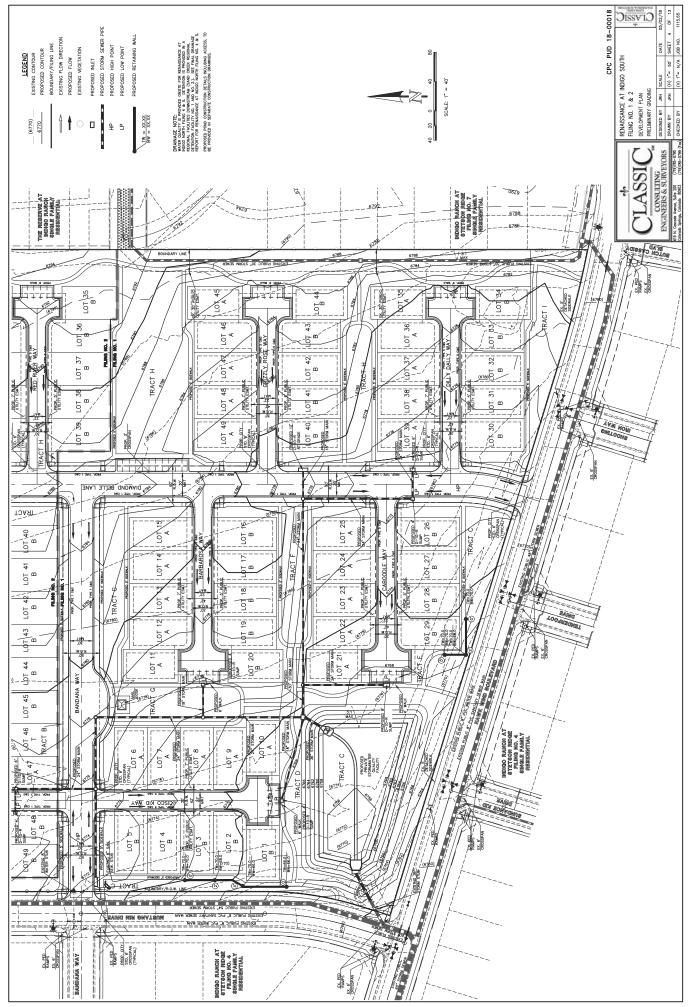


FIGURE 3

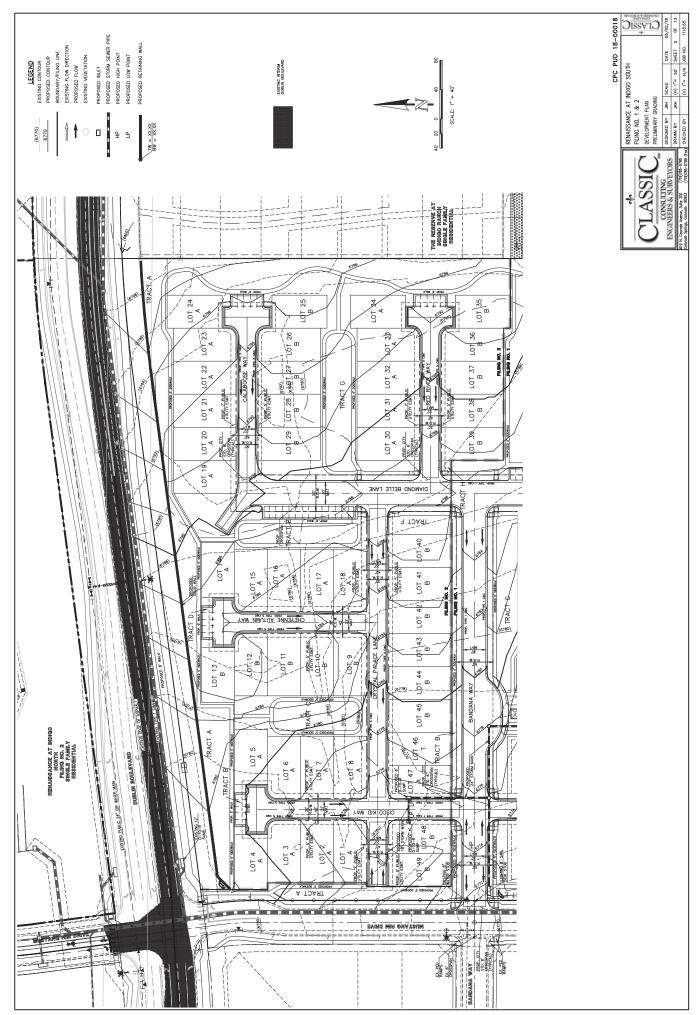


FIGURE 3

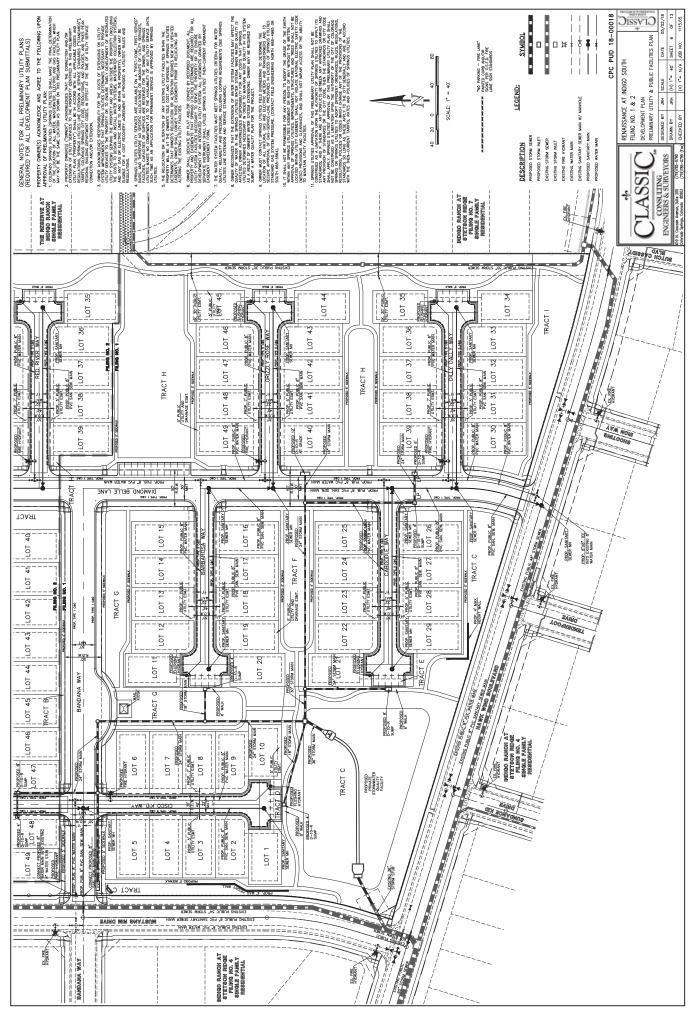


FIGURE 3

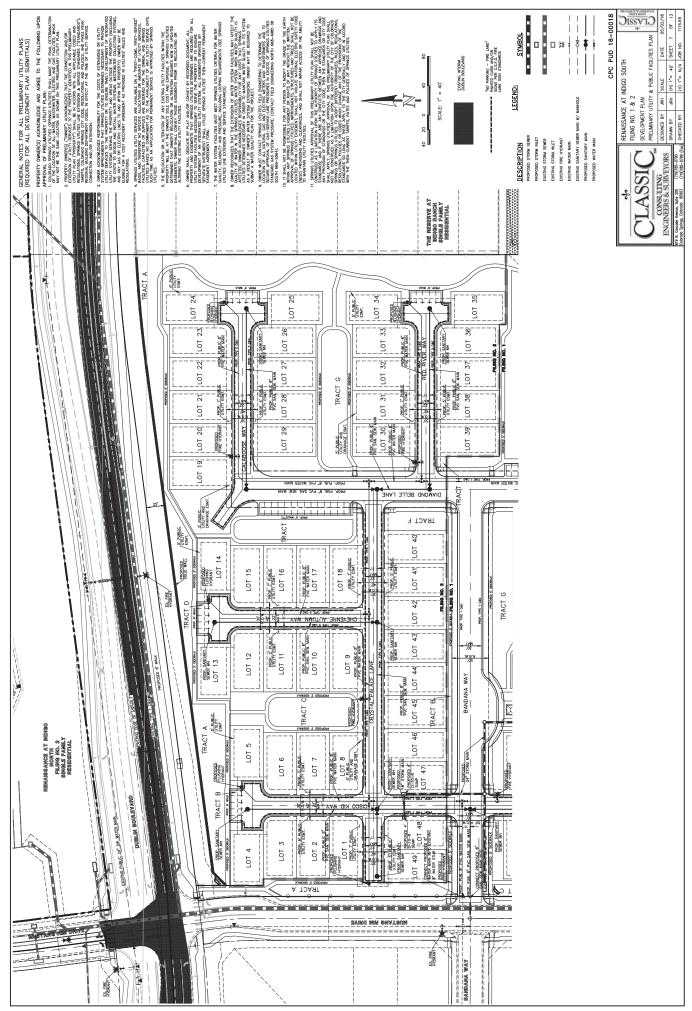
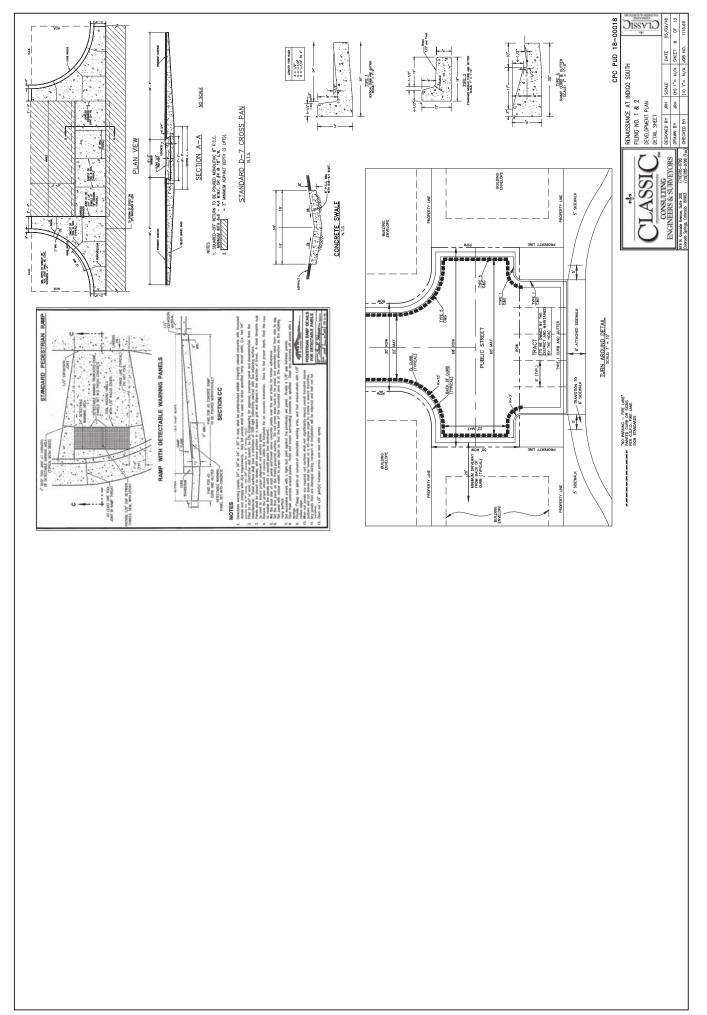


FIGURE 3



LANDSCAPE NOTES

- REPORT IN CORPORATE TO GRAN WORK DATE AREA OF THE CORPORATE TO A MANIONE DEBUG OF THE WORK OF THE WORK
 - - SIGN CONTING MARKET DE REALIND ON ALESSE, DESCRIPTE CARREST, MAN ALS SIGNES.

 LANCES DE RESEAU TO TRAILED IN A MATINE BERS TO ESCRIPT CARREST, MAN ALS SIGNES.

 LE STODE RECAL A MAN OF THE MATINE BERS TO ESCRIPTE CARREST, MATINE BERS TO ESCRIPTE DE STERRE DOUGH.

 LE STODE RECAL A MAN OF THE MATINE BERS TO ESCRIPTE CARREST, MATINE BERS TO ESCRIPTE DE STERRE DOUGH.

 LANCES DE ROUGHES STODE SE STONES AND ASSET DE STERRE DOUGH.

 LANCES TO BE COMPARE DE MATINE BERS TO ESCRIPTE COMMUNITIES BERS TO THE BERS TO THE MATINE DE STERRE DOUGH.

 LANCES TO BE COMPARE DE MATINE SE STERRE DOUGH.

 LANCES TO BE COMPARE DE MATINE SE STERRE DOUGH.

 LANCES TO BE COMPARE DE MATINE SE STERRE DOUGH.

 LANCES TO BE COMPARE DE MATINE SE STERRE DOUGH.

 LANCES TO BE COMPARE DE MATINE SE STERRE DOUGH.

 LANCES TO BE COMPARE DE MATINE SE STERRE DOUGH.

 LANCES TO BE COMPARE DE MATINE SE STERRE DOUGH.

 LANCES TO BE COMPARE DE MATINE SE STERRE DOUGH.

 LANCES TO BE COMPARE DE MATINE SE STERRE DOUGH.

 LANCES TO BE COMPARE DE MATINE SE STERRE DOUGH.

 LANCES TO BE COMPARE DE MATINE SE STERRE DOUGH.

 LANCES TO BE COMPARE DE MATINE SE STERRE DOUGH.

 LANCES TO BE COMPARE DE MATINE SE STERRE DOUGH.

 LANCES TO BE COMPARE DE MATINE SE STERRE DOUGH.

 LANCES TO BE COMPARE DE MATINE SE STERRE DOUGH.

 LANCES TO BE COMPARE DE MATINE SE STERRE DOUGH.

 LANCES TO BE COMPARE SE STERRE DOUGH.

 LANCES TO BE COMPARE DE MATINE SE STERRE DOUGH.

 LANCES TO BE COMPARE DE MATINE SE STERRE DOUGH.

 LANCES TO BE COMPARE DE MATINE SE STERRE DOUGH.

 LANCES TO BE COMPARE DE MATINE SE STERRE DOUGH.

 LANCES TO BE COMPARE DE MATINE SE STERRE DOUGH.

 LANCES TO BE COMPARE DE MATINE SE STERRE DOUGH.

 LANCES TO BE COMPARE DE MATINE SE STERRE DOUGH.

 LANCES TO BE COMPARE DOU

- To LANGEOGR PROVINGENESS & PREASES AS ET FILMER ON IN BETICLIED IN FILMES S SERAMCES AND WILL BE INSTALLED DURING THIND TO THE CONTROL OF THE

SCHEMATIC LANDSCAPE DIAGRAM

Name of Project: Renalssance at Indigo South FII, 182	2 Date: 02/14/201
Climate Zone:	Foothills & Phins
General Vegetation and Soll Association: Sandy Foothills	Sandy Foothills
Plant Communities	Hydrozones
3 Serterti Shrublands	V. Very Low (0 to 7 inches per year
2. Prairie	L. Low (7 to 15 Inches per year)
S - Foothill Shubbads	M - Moderate (15 to 25 Indres per y
7 - Upper Elevation Readan	H High (more than 25 Inches per y

(1272)			
designation of the control of the co	Hydrozones	V Very Care (1 to 7 Yuther per year) (L- Law (7 to 15 Knows per year) (N- Hoderate (15 to 25 knows per year) (N- Hoderate (15 to 25 knows per year)	
	Plant Communities		(323)

	7
MOTE: CAN HOLA MONOTO 2.7. 6 PRESH PATERAL IS ALLOWDO TO BE THE PART OF THE PA	- 10 Ot

	-				 	SCALE: 1/2"= 1'+0"
INSTALLED ON THE INSIDE / HOMEOWIRR SIDE OF THE 3-RAIL CONCRETE FEWER FOR PET CONTROL. SECTION SECTION		180 180	108 India 108 2 10	DI	L 1 COURSE TO L 1 COURSE TO L 2 COURSE TO COUR	1) 4' HT. SPLIT RAIL FENCE

LANDOCAL	LAINDSCAFE REQUIREMENTS LIEING I	IN I S I TETING	т.	
Landscape Setbacks	tbacks			
Street Name or Zone Boundary	Street Classification	Width (In Ft.) Reg./Prov.	Linear Footage	Tree/ Regul
Mustang Rim Dr Hawk Wind Blvd	Zone Boundary Zone Boundary	10/15	786	1/30
Shrub Substitutes Required / Provided	Omamental Grass Sub. Required / Provided	Setback Plant Abbr. Percent Ground Denoted on Plan Veg, Reg. / Prov	Percent Ground Veg, Reg. / Prov	/ Prov
80 / see FLP 80 / see FLP	×/×	MH WH	75% / 75% 75% 75%	8 8

TILCUITA FAILASCAPING	Scape S				
Net Site Areas (Tracts)	Percent Minimum Internal Area (15%)	(%	Small Lot Pt Area Regulr	Small Lot PUD Greenway Area Regulred / Provided	Overall Area (SF) Required /Provided
225,406 SF	33,811 SF		29,200 SF / 67,890 SF	67,890 SF	63,011 / 210,962
Internal Trees (1/500 SF) Regulred /Provided	0 SF)	Shrub Substitutes Required /Provided	utes	Internal Plant Abbr. Denoted on Plan	Percent Ground Plane Veg. Reg. / Prov.
126/89		460 / 866 FLP	9	Ξ	75% / 85%

	Length of Screening Wall or Berm Provided		Percent Ground Plane Veg. Reg. / Prov.
	Length of Wall or	.06	Vehicle Lot Plant Abbr. on Plan
	2/3 Length of Frontage (ft.)	.00	Vehicle
Motor Vehicle Lot Screening	Length of Frontage (excluding driveways)	.08	Evergreen Plants Reg. (50%) / Prov.
Motor Vehicle	Vehide Lot Frontages	East	Min. 3' Screening Plants Reg. /Prov.

LANDSCAPE REQUIREMENTS FILING 1

	Landscap	Landscape Setbacks				
se/Feet No of Trees quired Reg / Prov.	Street Name or Zone Boundary	r Street y Classification	cation	Width (in Ft.) Req./Prov.) Linear Footage	Tree/Feet Required
(30' 27/21 (30' 32/28	Dublin Blvd.	Principal Arterial	rtertal	28/28	.988	1/20
nd Plane rovided	Shrub Subs Req. / Prov.	Orn, Grass Sub Req. / Prov.	Setback Plant Abbr. Denoted on Plan		Percent Ground Plane Veg. Reg. / Provided	e Lengt
	60 / see FLP	×/×	80		75% / 75%	2
	Internal	Internal Landscaping				
verall Area (SF)	Net Site Areas (Tracts)		Percent Minimum Internal Area (15%)	Small Lot PUD Greenway Area Required / Provided	D Greenway d / Provided	Overall A Required
3,011 / 210,982	115,128 SF	17,269 SF		29,200 SF / 30,000 SF	30,000 SF	46,469 /
Percent Ground Plane Veg., Reg. / Prov.	Internal Trees (1/500 SF) Regulred /Provided	(1/500 SF)	Shrub Substitutes Required /Provided		Internal Plant Abbr. Denoted on Plan	Percen Veg. R
75% / 85%	93/72		270 / see FLP	0	INZ	7.5
	Motor Vel	Motor Vehicle Lot Screening	eenIng			
creening m Provided	Vehicle Lot Frontages			Length of Frontages	2/3 Length of Frontage (ft.)	Length (
	nland			,06	-09	-06
	East			206	.09	.06
Percent Ground Plane Veg. Reg. / Prov.	Min, 3' Screening Plants Reg. /Prov.		Evergreen Plants Reg. (50%) / Prov.	> <	Vehicle Lot Plant Abbr. on Plan	Percen Veg. R
75% / 75% Shrube	NA/-		NA /		1	7.6
	NA/-		NA /		1	75

N.E.S. Inc.
Old N. Caccada Avenue, Saite 200
Cadrada Springs, CO 88003
Tel. 719,471,0273
Few 719,471,0267
www.necoolomulo.com
* 2012. All Right Research

SHRUBS Carvonters x clandonensis / Blueheard	HEIGHT	WIDTH	SIZE	OND	
Cercocarpus montanus / Alderleaf Mountain Mahogany	,8	,	5 GAL	CONT	
Comus sericea / Redolser Dogwood	,8	,8	5 GAL	CONT	
Juniperus chinensis 'Holbert' / Holbert Juniper	'n,	.07	5 GAL	CONT	
Juniperus horizontalis 'Huahes' / Huahes Juniper	5,	, 80	5 GAL	CONT	
Juniperus sabina 'Broadmoor' / Broadmoor Juniper	1,5	, 80	5 GAL	CONT	
Juniperus sabina 'Tamariscifolia' / Tamarix Savin Juniper	, 9	, 00	S GAL	CONT	
Ligustrum vulgare 'Lodense' / Lodense Privet	'n	,4 ,	5 GAL	CONT	
Physocarpus opulifolius 'Diablo' / Diablo Ninebark	, 80	, 00	S GAL	CONT	
Plnus mugo 'Big Tuna' / Big Tuna Mugo Pine	, 60	, 9	S GAL	CONT	
Plnus mugo 'Mops' / Mops Mugo Plne	'n	'n	5 GAL	CONT	
Potentilla fruticosa / Bush Cinquefoil	'n	'n	5 GAL	CONT	
Spiraea Japonica 'Little Princess' / Little Princess Japanese Spirea	2.5	'n	5 GAL	CONT	
SyrInga x hyadrithiflora 'Pocahontas' / Pocahontas Lilac	12,	12,	5 GAL	CONT	
Viburnum dentatum / Arrowwood Viburnum	12,	.01	5 GAL	CONT	
ANNUALS/PERENNIALS Achillea millefolium 'Paprika' / Yarrow Paprika Aster alpinus / Apline Aster	HEIGHT 2'.	WIDTH 2' 1.5'	SIZE 1 GAL 1 GAL	CONT	

04:26:18 KNM FERCITY REVIEW COMMENTS FERCITY REVIEW S1:05:02:18 KNM FERCITY REVIEW COMMENTS

PRELIMINARY Landscape Notes & Details

ENTITLEMENT

Coccional Cardon	,			5	2	
Spiraea japonica 'Little Princess' / Little Princess Japanese Spirea	2.5	'n	5 GAL	CONT	SA	
SyrInga x hyacinthiffora 'Pocahontas' / Pocahontas Lilac	12,	12,	5 GAL	CONT	568A	
Viburnum dentatum / Arrowwood Viburnum	12,	.07	5 GAL	CONT	٧	
ANNUALS/PERENNIALS	HEIGHT	WIDTH	SIZE	COND	KEY	
Achillea millefollum "Paprika" / Yarrow Paprika	2,	5,	1 GAL	CONT	1356D	
Aster alpinus / Apline Aster	, ₋	1,5	1 GAL	CONT	44	
Cerastlum tomentosum / Snow In Summer	-	1.5	1 GAL	CONT	356D	
Galllardia aristata / Common Galllardia	2,	, 2	1 GAL	CONT	35A	
GRASSES	HEIGHT	WIDTH	SIZE	COND	ΚĒΥ	
Andropogon gerardii / Big Blue Stem	é,	'n	1 GAL	CONT	1235D	
Calamagrostis x acutiflora 'Karl Foerster' / Feather Reed Grass	'n	2,	1 GAL	CONT	4	
Calamagrostts x acutiflora `Overdam` / Overdam Feather Reed Grass	m	m	1 GAL	CONT	٧	
Deschampsia cespitosa / Tufted Hair Grass	'n	'n	1 GAL	CONT		
Festuca glauca `Boulder Blue` / Boulder Blue Fescue	·	Ţ.	1 GAL	CONT	23568D	

CPC PUD 18-00018

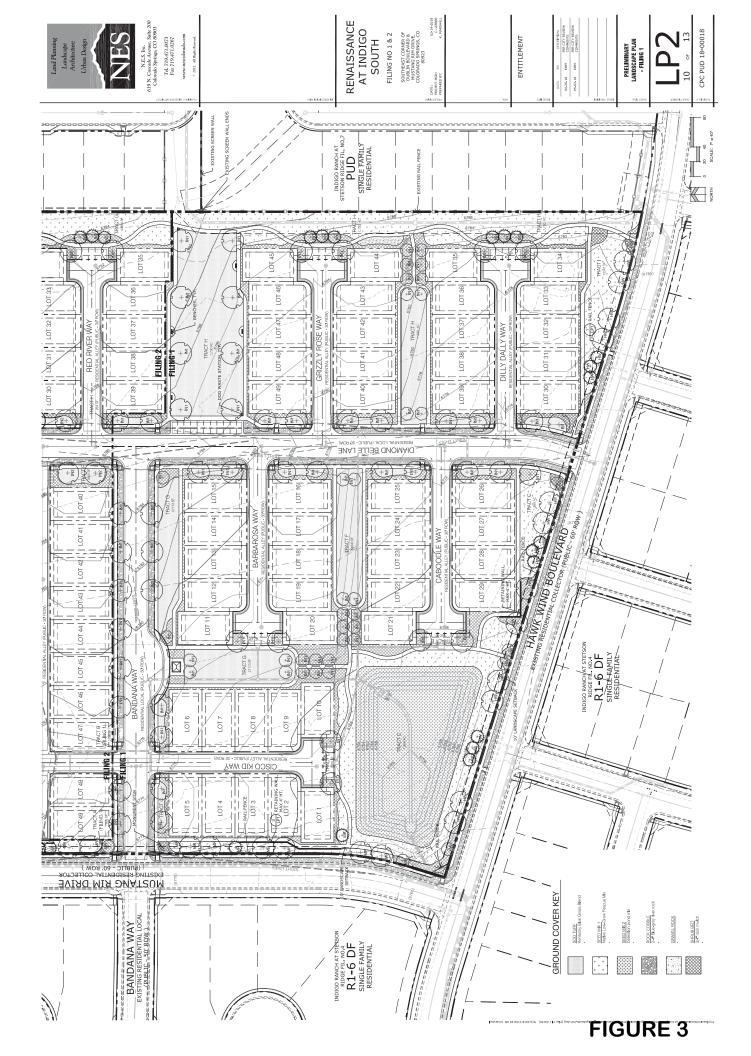
	6' CONCRETE PANEL WALL	SCARE: 1/2"=1"0"	NOTE: YEAR'S WOOLLAND GOOD WILL FOR SEA SERVICE COUCH, RECORD SEASON SERVICE COUCH, RECORD SEASON SERVICE COUCH, RECORD SEASON SERVICE SEASON
--	------------------------	------------------	--

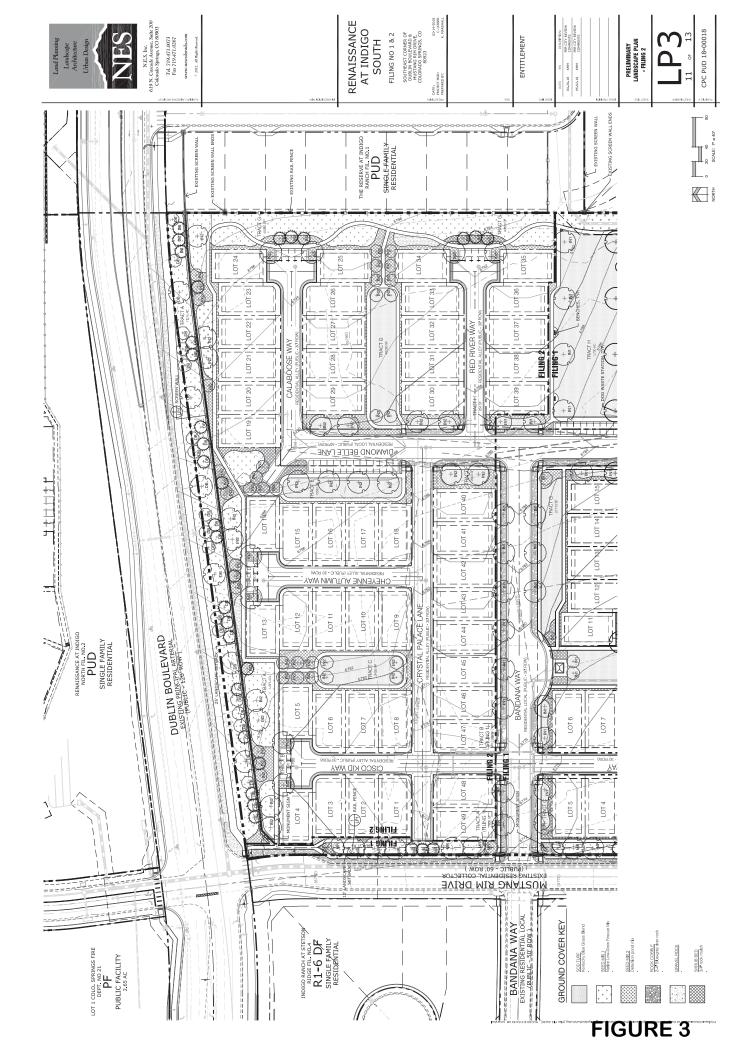
NOSCAPE NGINEER ANY BE THE WALL			SCALE: 1/2" = 1'-0"
AND APPROVALS BY LANDSCAPE ARCHITECT AND ONL I ENGINEER, ANY PERMITS MEDED WILL BE THE RESPONSIBILITY OF THE WALL CONTRACTOR:	TO THE STATE OF TH		
	2018/00/20	XX HT 4'	
NG MASTIC CALUE WALL	N S S S S S S S S S S S S S S S S S S S	RETAINING WALL - MAX HT 4'	
NON-HARDENING MASTIC - ACHESIVE TO GLUE CAPSTONE TO WALL	PACTO FACE COMM. ECONO 108 SETEMOR. ECONO 108 SETEMOR. ECONO SETEMOR. ECON	RETAI	9

																						COND KEY CONT 1285A CONT 1285A CONT 4575 CONT 2568A CONT 568A CONT 768A CONT 768A CONT 768A
of Trees	Req./ Prov. 45 / 40	Length of 6' Opaque Structure Req./Prov.	20	(SF)	606	Percent Ground Plane Veg. Reg. / Prov.	85%	,	Wall or Berm Provided 90	Percent Ground Plane	75% / 75% Shrubs 75% / 75% Shrubs											SIZE 5 GAL 5 GAL 5 GAL 5 GAL 8 GAL 8 GAL 8 GAL
	Required Re	Length of Structure	NA./850	Overall Area (SF) Regulred /Provided	46,469 / 110,	Percent Gr Veg. Reg.	75% / 85%	;	Wall or Ber 90	Percent Gr	75% / 75% /		l				To the					H W 0 9 2 9 9 9 4 9 6
		d Plane ovided		0 11		: Abbr.			e (Lr.)	aut			8	6	8	74,107 sf	113,477 st	33,314 sf	24,823 sf	13,853 sf	62,424 sf	HEGH 8 8 8 8 8 8 8 8 8 8 8 8 8 8 8 8 8 8 8
	Footage	Percent Ground Plane Veg. Reg. / Provided	75% / 75%	Greenway / Provided	1000 SF	Internal Plant Abbr. Denoted on Plan	<u>N</u>		2/3 Length of Frontage 80	Vehide Lot Plant	or, on Man		*	s Spruce								
Width (In Ft.)	Reg./Prov. 25 / 25			Small Lot PUD Greenway Area Required / Provided	29,200 SF / 30,000 SF			:	Frontages 90		A	JE	DECOLUCIS TREE Ader grantal "Rame" / Flame Amus Maple Ader grantal "Rame" / Flame Amus Maple Ader grantal "Red Stares" / Fland Starest Maple Coverse mechanidal (Barmone "In") Heritage Oak Coverse mechanidal (Barmone "In") Heritage Oak Till sametoans / American Inden	EXERGEBY INSE. Advisors scored with the Bile / Wichie Bile Jurber Advisors scored with the Bile / Wichie Bile Jurber Advisors scored with the Bile / Bile Bile Eyes Spruce Files propriet and Austrian Bilack File Bile Eyes Spruce Files production / Porderosa File	OPNAMENTAL TREE Amabacher Canaclan Serkobeny Cotaspus presencymun Vasirique Hawtion Malus x Factari / Radian Crab Apple Punus viigriana "Stubert" (Canacla Bed Chery							SIERLISS CENTOSTERS A dendementa / Blachestral Centosters mentanus / Abdreies foundata habitogany Centra sector / Redelete Downsers Juniques on deletes / Hobert / Hobert / Hobert / Juniques on deletes / Hobert / Hobert / Hobert / Juniques on deletes / Hobert / Hobert / Hobert / Juniques on deletes / Hobert / Hobert / Hobert / Juniques on deletes / Hobert / Hobert / Hobert / Juniques / Juniques on deletes deletes / Juniques deletes / Juniques / Juniques deletes / Juniques deletes / Juniques
į	-	Setback Plant Abbr. Denoted on Plan	80			Shrub Substitutes Required /Provided	270 / see FLP	ScreenIng		Evergreen Plants	NA /	SCHEDI	EE ame / Hame An did Sunset / Red of Sunset / Red of triell Clemons Red Oak / American Under	IEE Wichia B ana 'Burkii' / Bu Baby Blueyrs' Arian Black Fine A / Ponderosa Pin	REEE vadensis / Canac nopyrum / Washi 1' / Radiani Creb n ' Shubert' / Can	irass Blend	v Fescue Mtc	養	ver rock			Bluebeard gwood y Modert Jun es / Hughes Jun es / Hughes J Lodense Pri ilo / Dablo N
Setbacks	Classification Principal Arterial	Orn, Grass Sub. Req. / Prov.		SCaping Percent Minimum Internal Area (15%)	17,269 SF	0 SF)		Lot		Evergr	Ned-1	CONCEPT PLANT SCHEDULE	DECIDIOUS TR Acer upman "R Acer ubmm" R Quercus macda Quercus rubra / Tills americana /	EVERGREEN TE Juniperus scopi Juniperus virgini Pices pungens Pinus nigra / Aux Pinus pondeross	ORNAMENTAL * Amelanchler car Crataegus phae Malus x * Racfan Prunus virgirians	SOO TURE Kentucky Bue Grass Blend	SEED MIX.1 Native Low-Grow Fescue Mix	SEED MIX 2 Detention pond mix	ROCK COBBLE 2-4" Blue grey fiver rock	GPAVEL ROCK	SHRUB BED 3/4" rock mulch	dandonensis / contanus / Alde / Redolera ensis * Hugh rontalis * Hugh na * Broadmoon na * Tamariscif are * Lodense* pulifolius * Dist
	ary		×/×	Land		es (1/50) novided	2	ehicle		enling	/PTOV.	NCEP	~~	يبسو				(00000)	88538	1000		BS capus m capus m s serices erus chine erus chine erus sabir erus sabir erus sabir erus sabir
Landscape Street Name or	Zone Bound Dublin Blvd.	Shrub Subs Req. / Prov.	60 / see FLP	Internal Landscaping Net Site Areas Percent M (Tracts) Internal A	115,126 SF	Internal Trees (1/500 Regulred /Provided	93/72	Motor Vehicle	Frontages Dublin	Min, 3' Screening	NA/-	Ö	(+)	\odot	\odot							SHRU Caryo Comu Junipe Junipe Junipe Junipe Ligust Physo

RENAISSANCE AT INDIGO SOUTH FILING NO 1 & 2

DATE: PROJECT MGR: PREPARED BY:





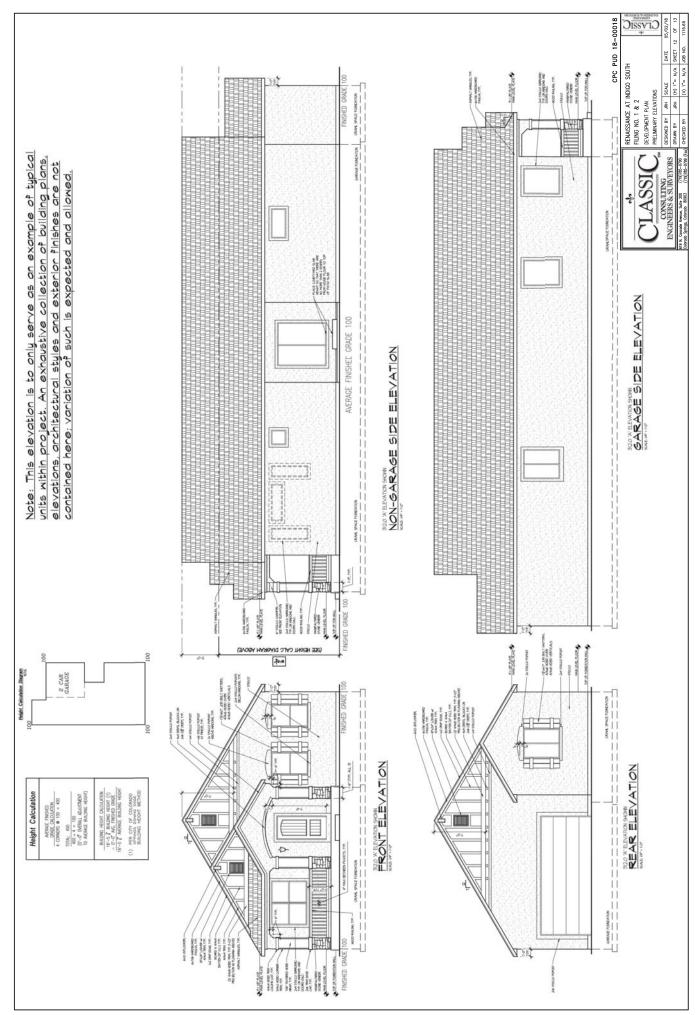


FIGURE 3

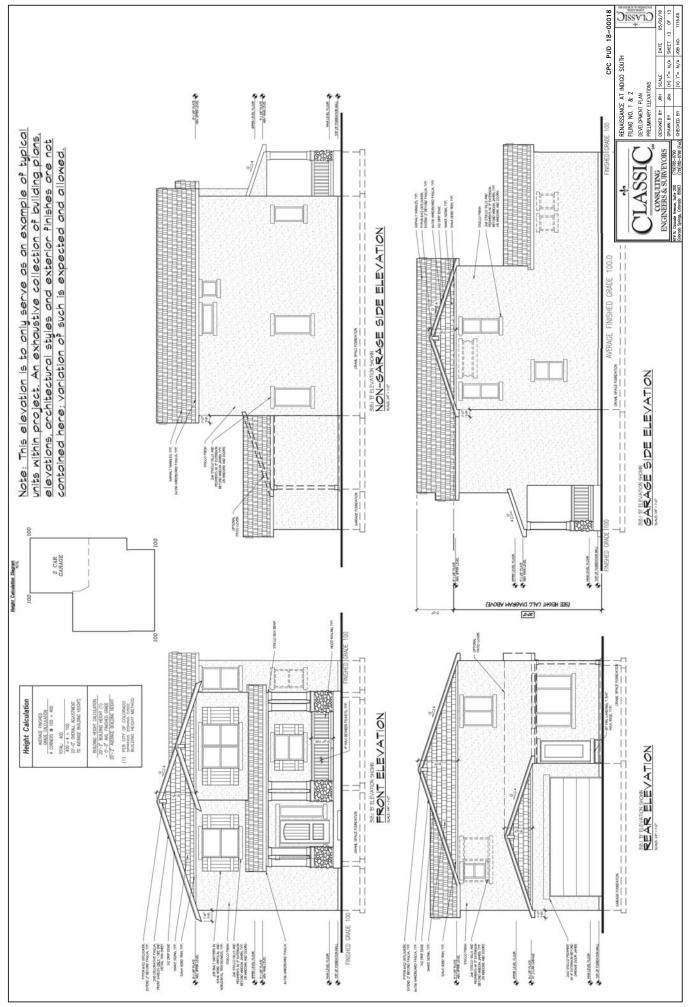


FIGURE 3