South Nevada Urban Renewal Area Streetscape Standards

City Council Adoption Ryan Tefertiller Jariah Walker



October 10, 2017



District formed in November 2015

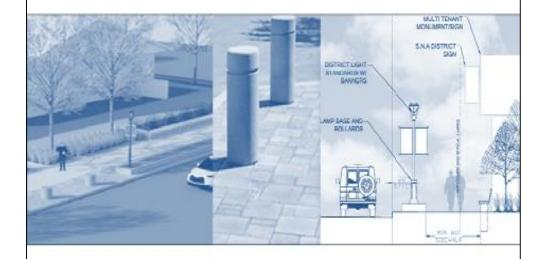




Streetscape Design Standards

- **Developer** initiated
 - Significant feedback and support from **City Staff**
 - Significant coordination among developer groups
- Adopted by URA Board in April 2017

April 25, 2017





South Nevada Urban Renewal District Streetscape Design Standards

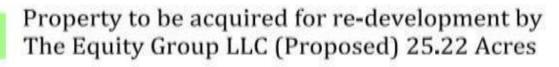


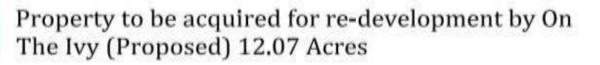
South Nevada Avenue URA Redevelopment Area

LEGEND



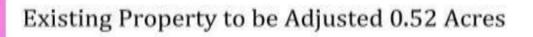
- Overall Project Boundary (Proposed) 151.88 Acre

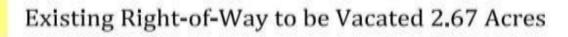




Property to be acquired for re-development by Harder-Diesslin (Proposed) 4.05 Acres

Existing Property to Remain or Developed by Others 54.10 Acres



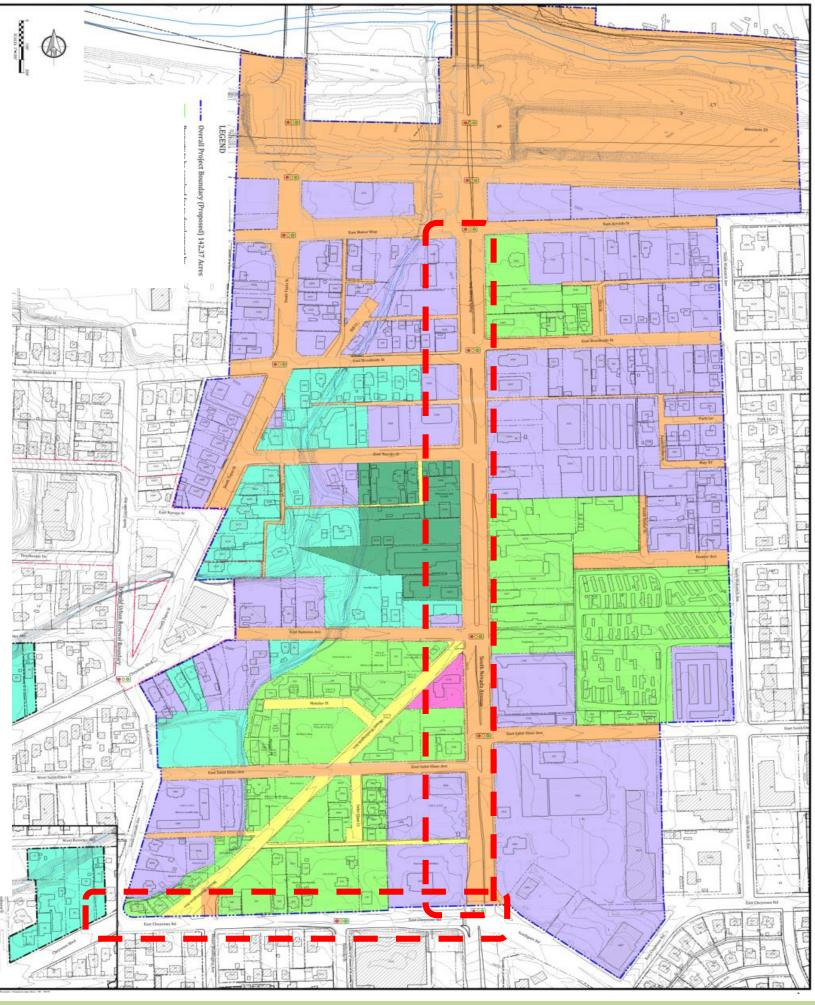


Existing Right-of-Way to Remain 53.04 Acres



Existing Traffic Light/ Proposed Traffic Light

STREETSCAPE ZONES



2017 COLORADO SPRING

South Nevada Streetscape Design Guidelines Study

Equity Group LLC

South Nevada Streetscape Design

Objectives:

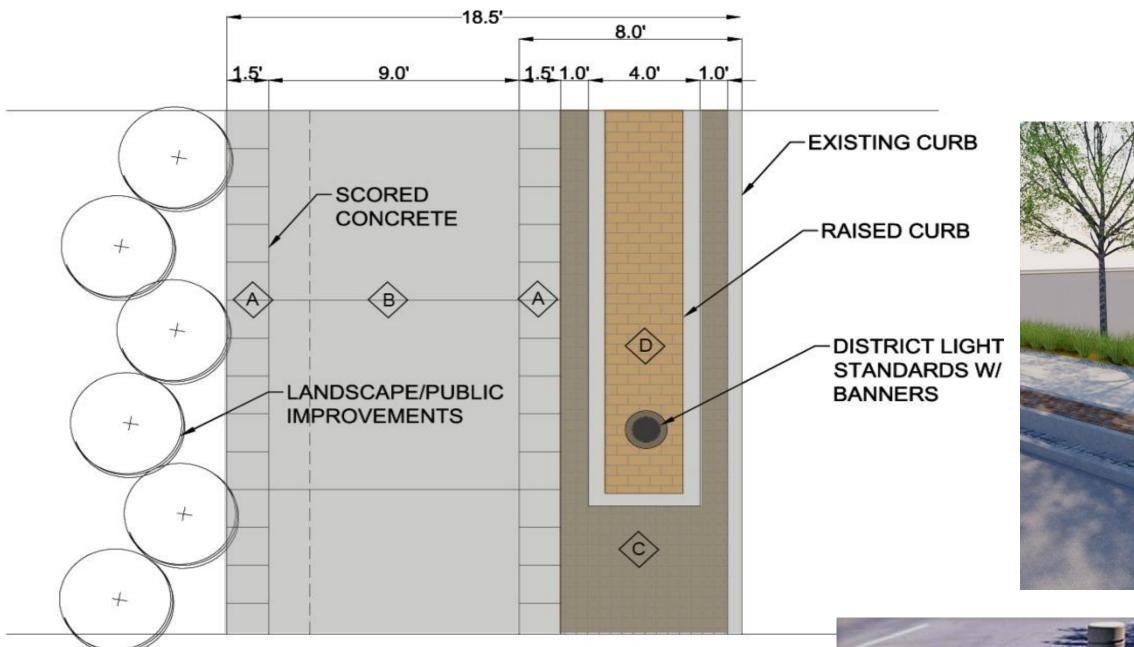
- Provide a strong urban corridor with architectural rhythm and patterns
- Bring the Architecture up to the street to change the long-term character the street corridor
- Provide a safe and well defined pedestrian pathway
- Define a consistent platelet of materials, colors and textures that hold the \bullet corridor together
- Respond to the needs of private investment within the corridor
- Finding balance for marketability, constructability and maintenance
- Provide a predictable and sustainable environment

South Nevada Streetscape Design Guidelines Study HOMAS THOMAS



Equity Group LLC

2017 COLORADO SPRING



- A. CAST-IN-PLACE CONCRETE, 50% GREY, SCORED 18" O.C
- B. COLOR STANDARD GRAY-SCORED 10' O.C, CAST-IN-PLACE
- **C.** STAMPED COBBLE STONE CONCRETE, SUPPLIER: PAVESTONE MODEL NO: 401 OR EQUAL COLOR: DARK GREY
- **D.** STAMPED COBBLE STONE CONCRETE SUPPLIER: PAVESTONE



MATERIALS

Equity Group LLC

STAMP COBBLE (C & D Pavers)

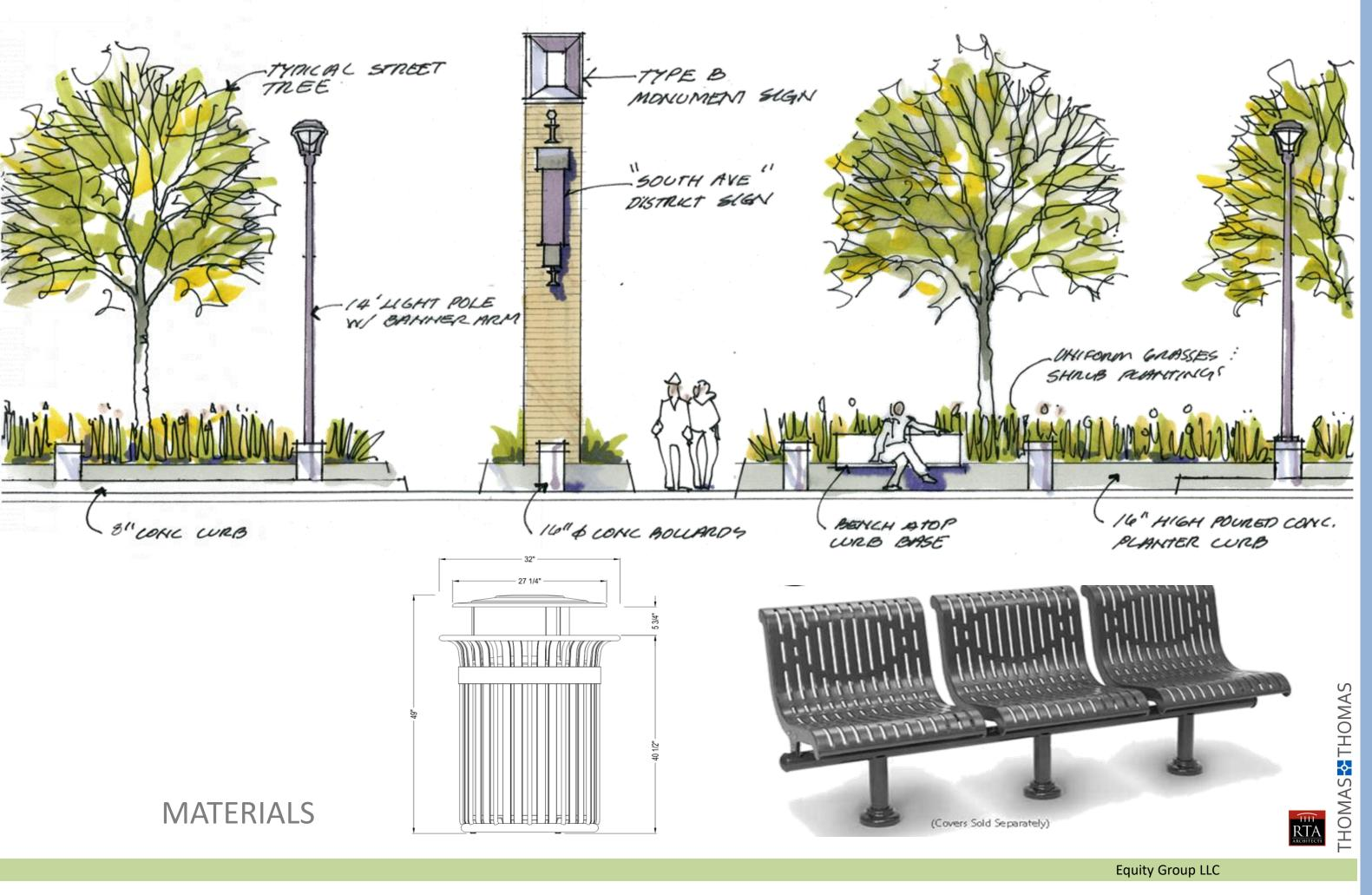


THOMAS THOMAS





South Nevada Streetscape Design Guidelines Study



2017 COLORADO SPRINGS

South Nevada Streetscape Design Guidelines Study



PROPOSED STREETSCAPE



2017 COLORADO SPRINGS

South Nevada Streetscape Design Guidelines Study

Equity Group LLC



PROPOSED STREETSCAPE



THOMAS 🏊 THOMAS

South Nevada Streetscape Design Guidelines Study

2017 COLORADO SPRINGS



PROPOSED STREETSCAPE



South Nevada Streetscape Design Guidelines Study

THOMAS THOMAS

Equity Group LLC

2017 COLORADO SPRINGS



EXISTING STREETSCAPE

South Nevada Streetscape Design Guidelines Study

ADO SP

2017 COL

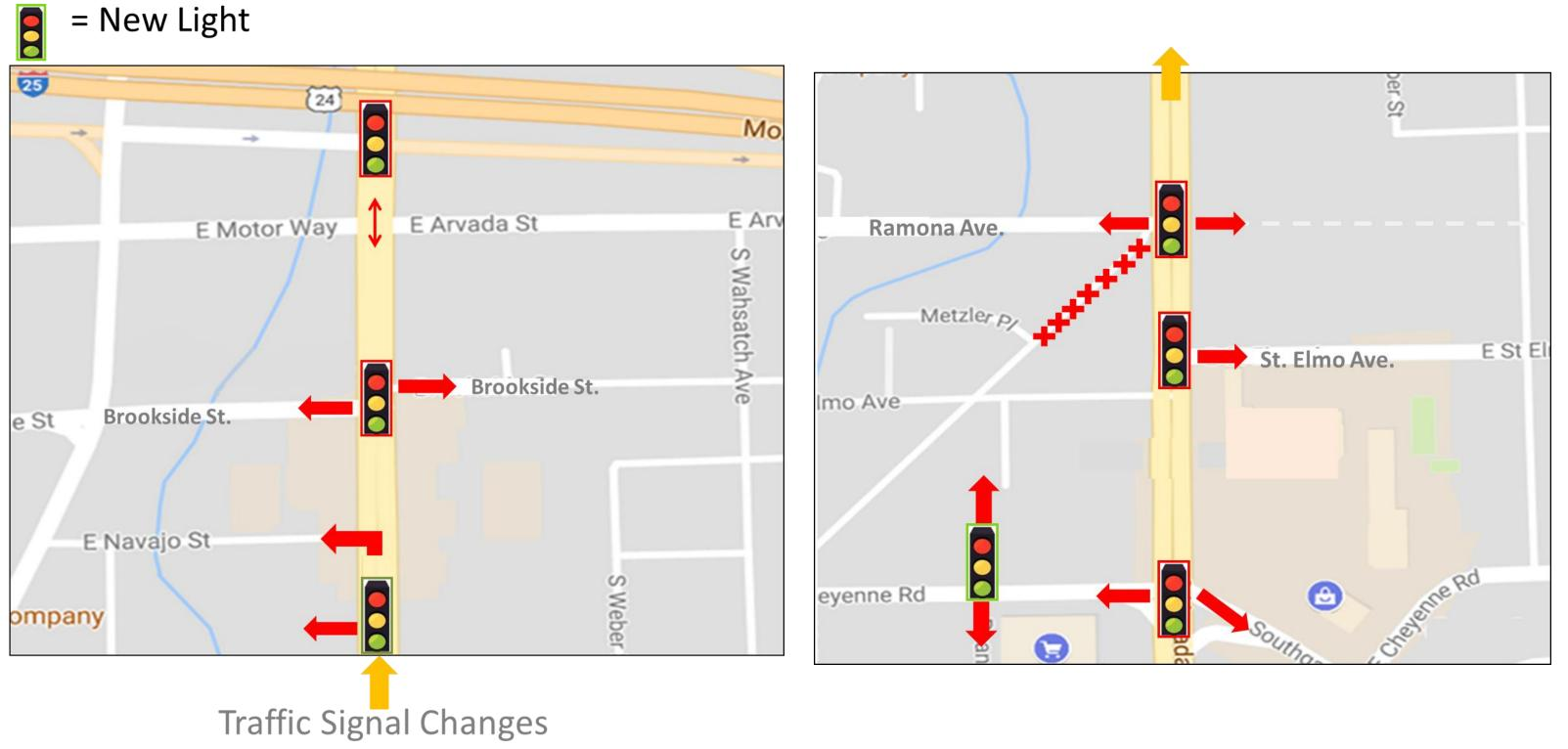




Equity Group LLC

South Nevada Traffic Plan

- = Existing Light
 - = New Light





Trail Connections

- City Parks coordinating with developers to create creek trail connecting to Legacy Loop
- Creek as an amenity
- Mobility improvements throughout corridor



COLORADO SPRINGS

Implementation

 Streetscape design is evaluated at property redevelopment

– Triggers: rezone, plat, DP/CP

- No obligation to upgrade streetscape under status quo
- Standards used to guide designers and reviewers for consistent level of improvement



Evaluation

- URA and Economic Development Staff support
- Ivywild Master Plan considerations
- Comprehensive Plan Objectives, Policies, and **Strategies**
 - Infill Chapter: Efforts on S. Nevada are closely aligned with City's infill priorities
 - Infill Chapter: "enhance the viability of multimodal transportation options including transit use, cycling and walking"



Next Steps

- URA Streetscape Design Approval (Completed)
- Public Meeting 7/14/17 (Completed)
- Planning Commission Meeting 8/17/17 (Completed) lacksquare
- City Council Meetings For Final Approval
 - September Work Session
 - October Formal



Recommendation

Approval of the South Nevada Urban Renewal **District Streetscape Design Standards with new** language added regarding relief per Planning **Commission direction**



QUESTIONS?

