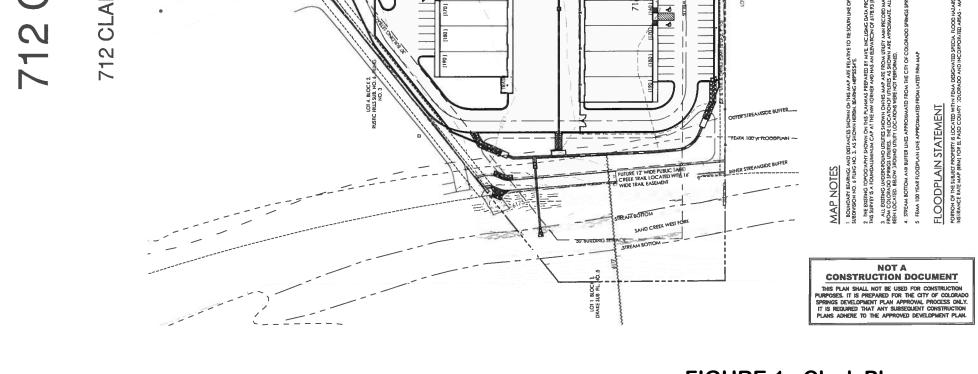
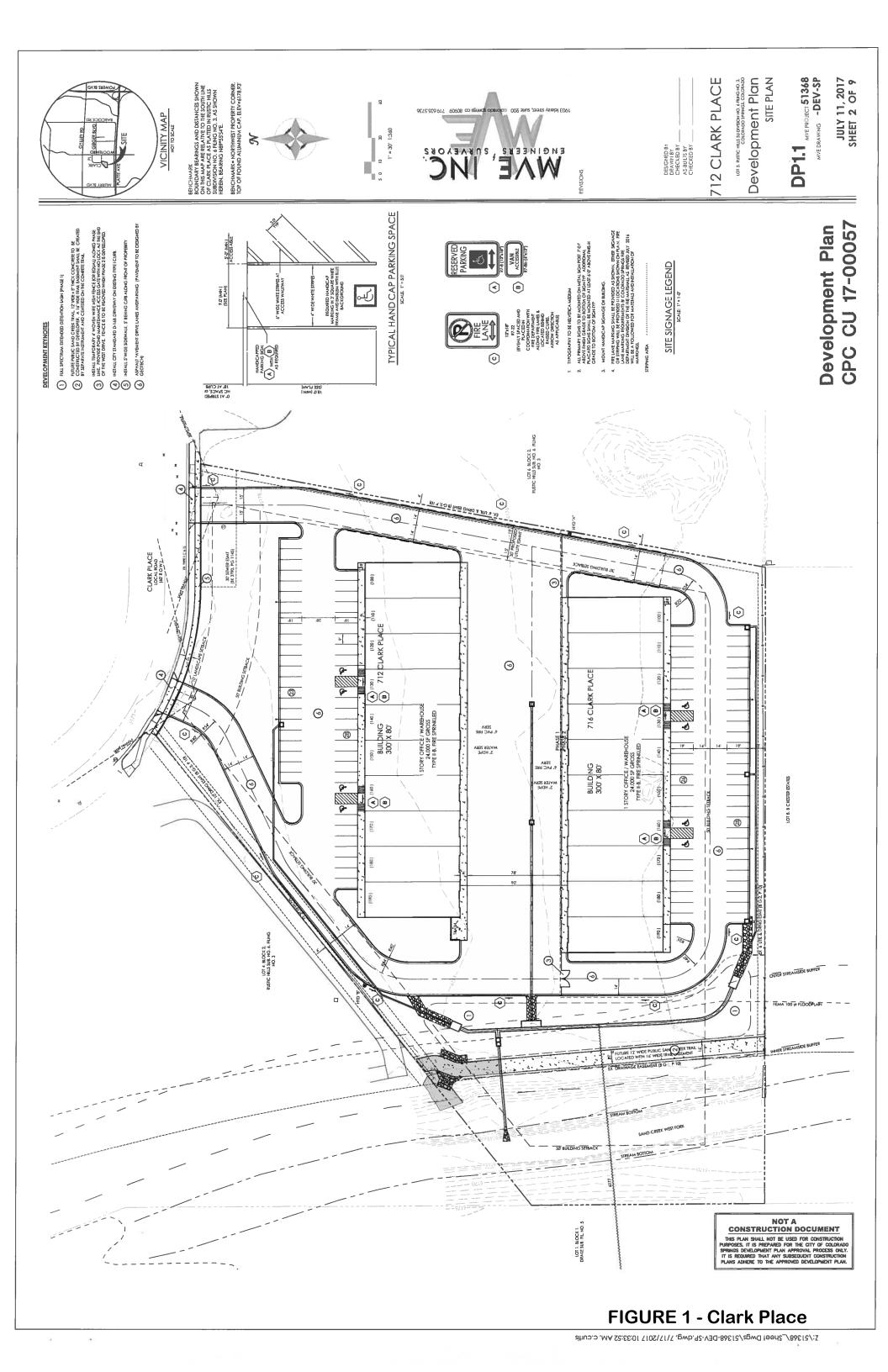
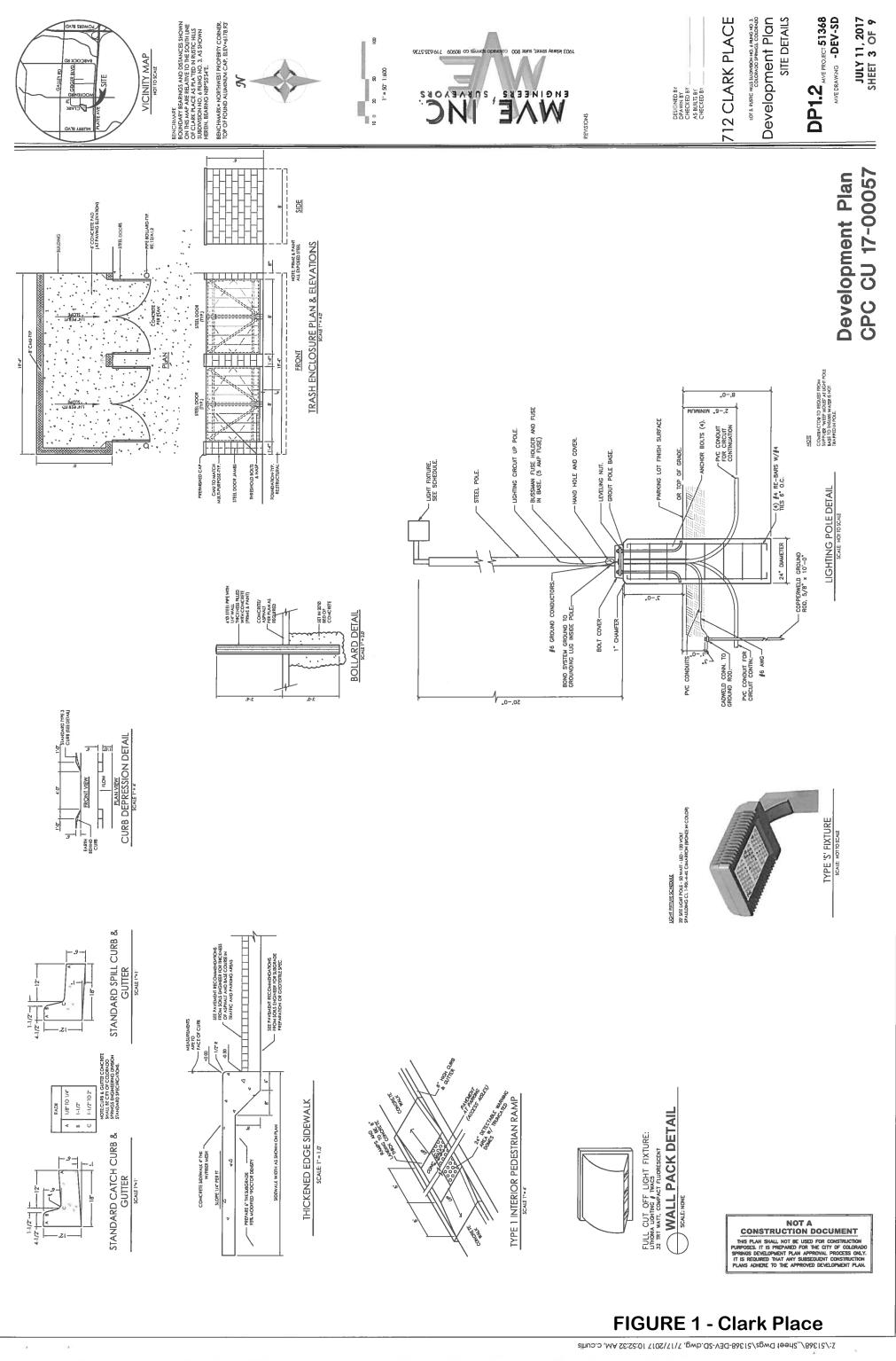
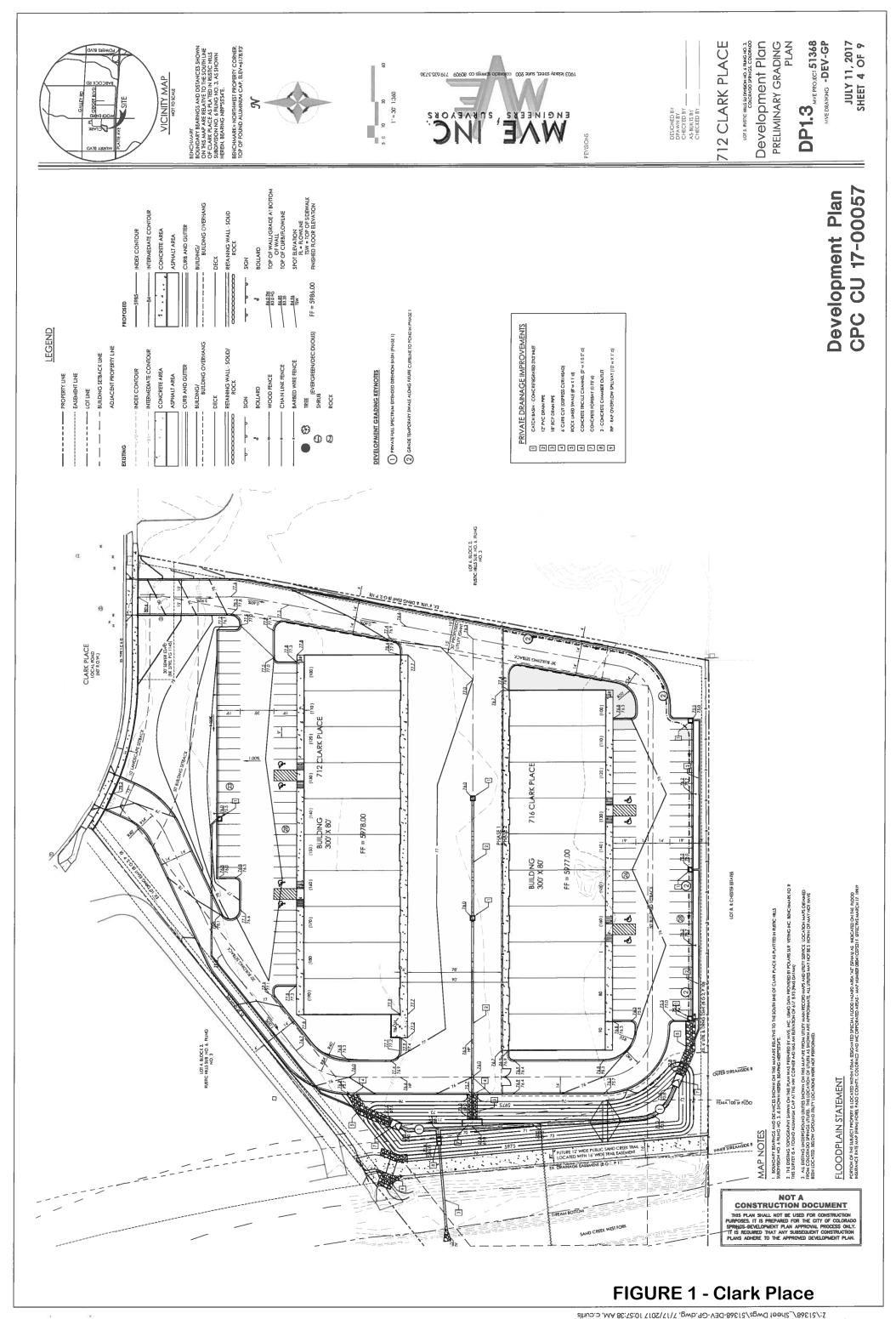

CLARK PLACE - DEVELOPMENT PLAN LOT 5, RUSTIC HILLS SUBDIVISION NO. 6 FILING NO. 3, ARK PLACE, CITY OF COLORADO SPRINGS, EL PASO COUNTY, COLORADO ARK PLACE, CITY OF COLORADO SPRINGS, EL PASO COUNTY, COLORADO	- DEVELOPMENT PLAN UBDIVISION NO. 6 FILING NO. 3, DO SPRINGS, EL PASO COUNTY, COLORADO STEDAT STEDAT ON STERRE COMPANY STEDAT	EDATA EEATA ARING/WALK) 100.005 F (21.0%) ARKING/WALK) 100.002 SF (42.7%) G 00.018 SF (32.5%)	BENCHMARK BENCHMARK ON THE ARR OF A DECIDING TO THE SOUTH UNCLUDENCE SOUTH AND A REFERENCES SHOWN
	IFE 200 IC 80909 LEER THE 200 IC 80909 IC 80909 IC 80909 IC 80909 IC 800401 IC 8004001 IC 800401 IC 800401 IC 8004000000000000	222.9705F [100.054] = 5.244.ACRES = 5.244.ACRES = 5.244.ACRES = 4.0005F = 44.0005F 24.0005F = 44.0005F 24.0005F = 15.0005F 24.0005F = 34.0005F 24.0005F = 34.0005F 5F @ 15.0005F = 34.5PACES 107AL = 71.5PACES 107AL = 71.5PACES 107AL = 71.5PACES	OF THE MARK FACE AS PAY TED IN RUSING UNITABLE SUBDIVISION DO & FILLING DO A STATIONN HERDI, BEARICA ORFESSTS. BENCHMARKS NORTHWEIT PROPERTY CORNER, TOP OF FOUND ALUMINUN CAP, EEV-4(178,97 TOP OF TOP OF T
701 (100) (130) (130) (130) (130) (130) 300 K 80 300 K 80 500 K 80 500 300 K 80 300 K 80 500 K 80 500 300 K 80 300 K 80 500 K 80 500 712 CLARK PLACE 500 K 80 500 K 80 500 300 X 80 100 100 100 500 K 90 600	In Largon Annual Contraction of the contraction of	B HANDICAP SPACES TOTAL = 105 SPACES PROVIDED LECAL DESCRIPTION LOT 5, BLOCK 2, RUSTIC HILLS SUBDIVISION NO. 6 FILING NO. 3 Mo ALL OMES / PARIMG NOR TH COTHE AMO ALL OMES / PARIMG NOR THE SOUTH IOT 5, BLOCK 2, RUSTIC HILLS SUBDIVISION NO. 6 FILING NO. 3 MO ALL OMES / PARIMG NOR THE SOUTH ALL OMER / PARIMG NOR THE SOUTH OF THE SOUTH BULDING. MA ALL OMES / PARIMG NOR THE SOUTH OF THE SOUTH BULDING.	SETATOR OF A STURY SOU CONSIGNATION OF A STURY SOUL
In the characteristic state of		SHEET INDEX: DP1.0 COVER SHEET DP1.1 STEFLAN DP1.3 STEE PLAN DP1.3 STEE PLAN DP1.4 STEE ADING PLAN DP1.4 STEE ADING PLAN DP1.5 STEE ADIN DP1.5 STEE ADIN D	DESCRED BY DESCRED BY ACREED BY CHECKED BY ACREATE BY CHECKED BY ACREATED BY







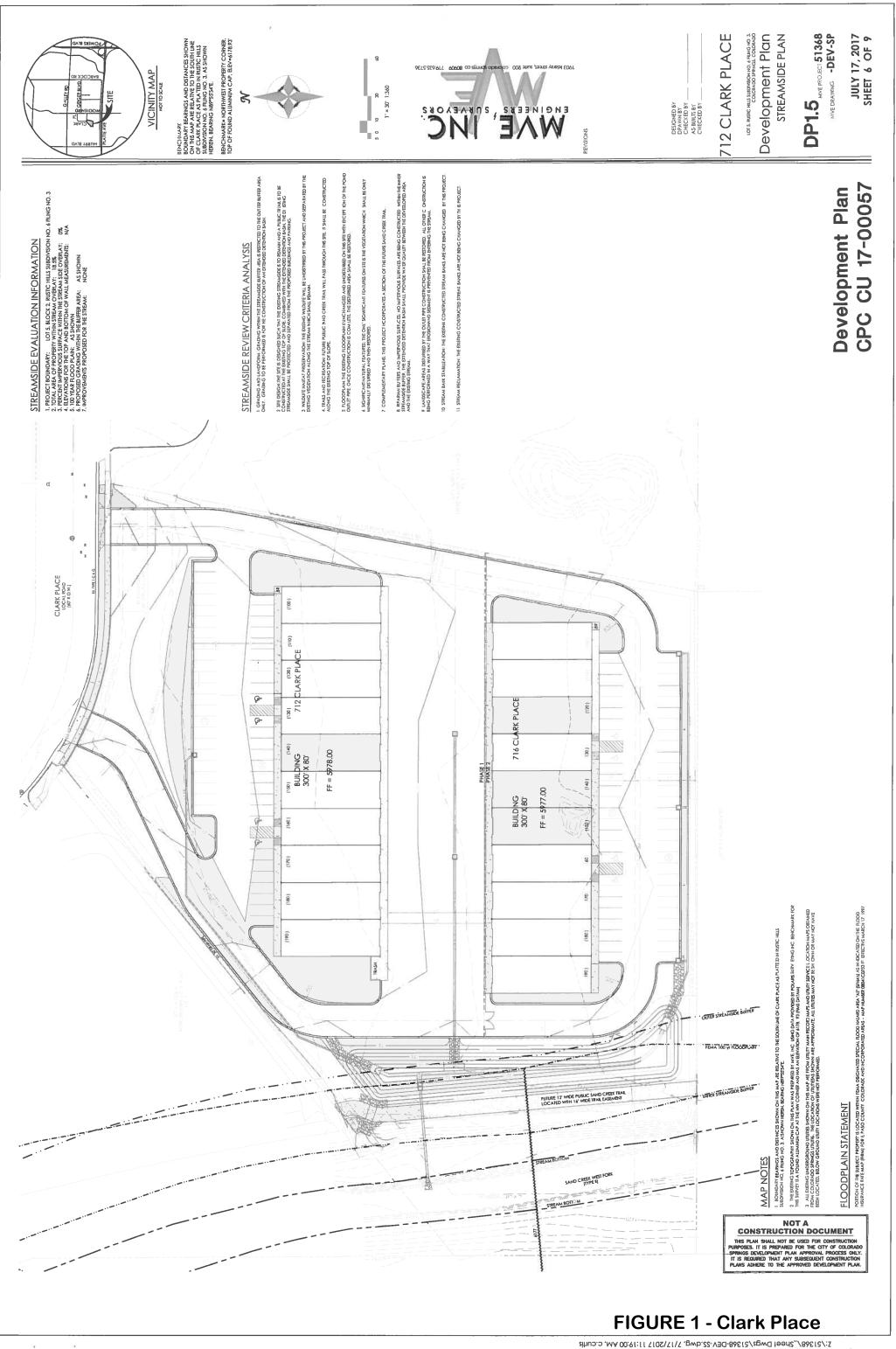




Z:/51368/_5heet Dwgs/51368-DEV-UP.dwg, 7/17/2017 12:07:33 PM, c.curhs

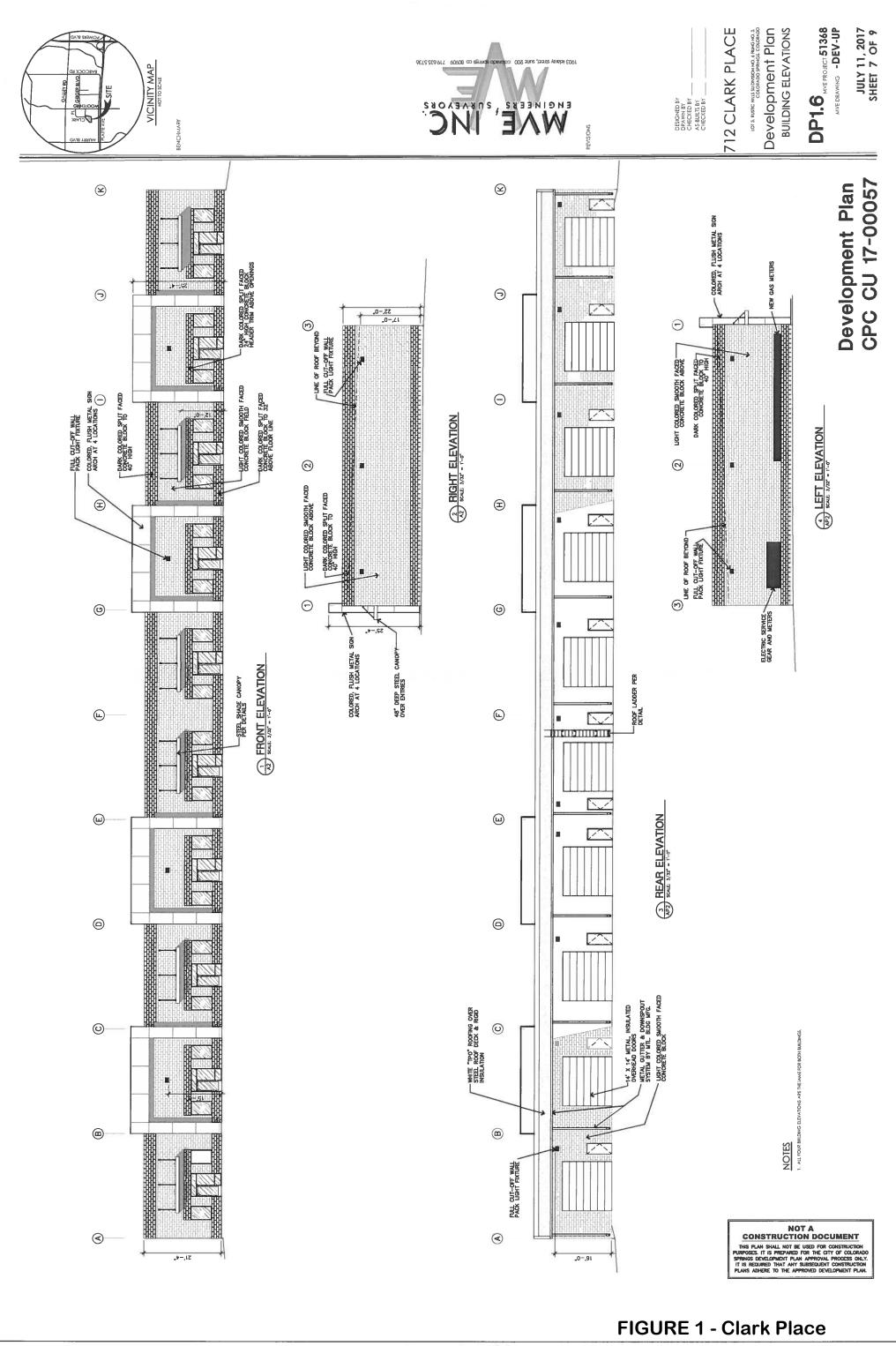
(#C

4



.

Z:/51368/_5heet Dwgs/51368-DEV-25.dwg, 7/17/2017 11:19:00 AM, c.curits



.

4

