

Eco-Site

ECO-6ITE, INC. 246 LEIGH FARM ROAD, 8UTTE 415 DURHAM, NORTH CAROLINA 27707

**BCHEDULE OF REVIS** 

07-23-16 ISSUED FOR 90% REVIEW (20s

ISSUED FOR ZONING

N890360.00

TITLE SHEET

NOTED

05-31-17 REV. PER REVIEW COMMENT REV. PENCE & TOWER HEIGH

01-24-17 08/076

advantage engineers

NOTE TO GENERAL CONTRACTOR

NO WORK IS TO BE PERFORMED ON THIS SITE WITHOUT REVIEW OF THE APPROVED STRUCTUDAL ANALYSIS. IF ANY DISCREPANCIES ARE FOUND THE GENERAL CONTRACTOR SHALL NOTIFY ENGINEER IN WRITING. ANY ADD THE WILL ANY ADDITIONAL ANTENNAS BE INSTRALLED WITHOUT WRITIEN CONSENT FROM TOWER ENGINEER.

## NO GENERATOR NO LIGHTING ON TOWER

## **COLORADO SPRINGS, COLORADO 80917 CO-0041 DELIGHT CIRCLE 4206 HOPEFUL DRIVE ECO-SITE SITE NAME: DN01535B** T-MOBILE SITE ID: SITE ADDRESS:

& 55'-0" BELL TOWER INSTALLED WITHIN 50'-0"X50'-0" LEASE AREA **NEW 40'-0"x40'-0" FENCED COMMUNICATIONS COMPOUND** 



4206 HOPEFUL DRIVE COLORADO SPRINGS, COLORADO 80917

CO-0041 DELIGHT CIRCLE

ECO-SITE SITE NAME T-MOBILE SITE ID

SITE ADDRESS **JURISDICTION** 

SITE INFORMATION

CITY OF COLORADO SPRINGS EL PASO COUNTY, COLORADO

R1 6000/AQ/CUALV - BINGLE FAMILY RESIDENTIAL AIRPORT OVERLAY WITH CONDITIONAL USE AND USE VARIANCE

63261-02-001

55.02 / 2

COLORADO SPRINGS, COLORADO SCALE: 1" = 2,000'-0" AREA MAP

**DIRECTIONS:**HEADWEN FROM COLORDO STRIKES ANFORT: HEAD NORTH ON MILTONE PROBY PARKWAY AIRPORT
HEADWEN FROM COLORDO STRIKES ANFORT: HEAD NORTH ON MILTON E PROBY
PARKWAY THEN TURN RIGHT ONTO CO-21 NORTH, NEXT COMMINUE ONTO CO-21 NORTH 18-54 EAST
NORTHELET ZUANES TO TRANLEFT ONTO COMPAGE CIRCLE NORTH. IRPALLY TURN RIGHT ONTO
HE SITE WILL BE ANELD ONYOUR LEFT.

IBC 2015 NEC 2014 IFC 2015 U (UTILITY) #B

BUILDING CODE
ELECTRICAL CODE:
FIRE SAFETY CODE:
USE GROUP:
CONSTRUCTION TYPE:

STTE INFORMATION:

CO-0041 DELIGHT CIRCLE
TMOBILE SITE ID:
DM01535B
SITE ADDRESS:
4206 HOPEFUL DRIVE
COLORADO SPRINGS,
COLORADO 80917

1 OF 8

SHEET NUMBER

JURISDICTIONS
CITY OF COLORADO SPRINGS

PROPOSED 55-0" BELL TOWER TO BE INSTALLED WITHIN FENCED COMPOUND

TWELVE (12) PROPOSED T-MOBILE ANTENNAS TO BE INSTALLED WITHIN NEW BELL TOWER.

4. NEW ELECTRICAL SERVICE TO BE INSTALLED TO COMMUNICATIONS COMPOUND. FROPOSED TAMOBLE EQUIPMENT CABINETS TO BE INSTALLED ON NEW STEEL EQUIPMENT PLATFORM.

LAND USE REVIEW FILE No: CPC CM1 17-00021

PROPOSED 40-0740-0" FENCED COMMUNICATIONS COMPOUND TO BE INSTALLED WITHIN 50-07-50-0" LEASE AREA. PROJECT DESCRIPTION

5/31/17

FIGURE 1 - Site Plan

MAGNETIC DECLINATION CALCULATED ON: 04-24-2017

MAGNETIC -

A280 HOPEFUL DRIVE COLORADO SPRINGS, COLORADO 80917

GROUND LANDLORD ADDRESS GROUND LANDLORD NAME

ECO-SITE INC. 240 LEIGH FARM ROAD, SUITE 415 DURHAM: NORTH CAROLINA 2770

**CODE ANALYSIS** 

UGHTHOUSE BAPTIST CHURCH O COLORADO SPRINGS

50-0"± AGL

6470.66's (NAVD 88)
BELL TOWER
55-0"s AGL (TOP OF BELL TOWER)

GROUND ELEVATION: STRUCTURE TYPE: STRUCTURE HEIGHT: ANTENNA RAD CENTER

N 38" 53" 34.608" (NAD 83) W 104" 44" 50.318" (NAD 83)

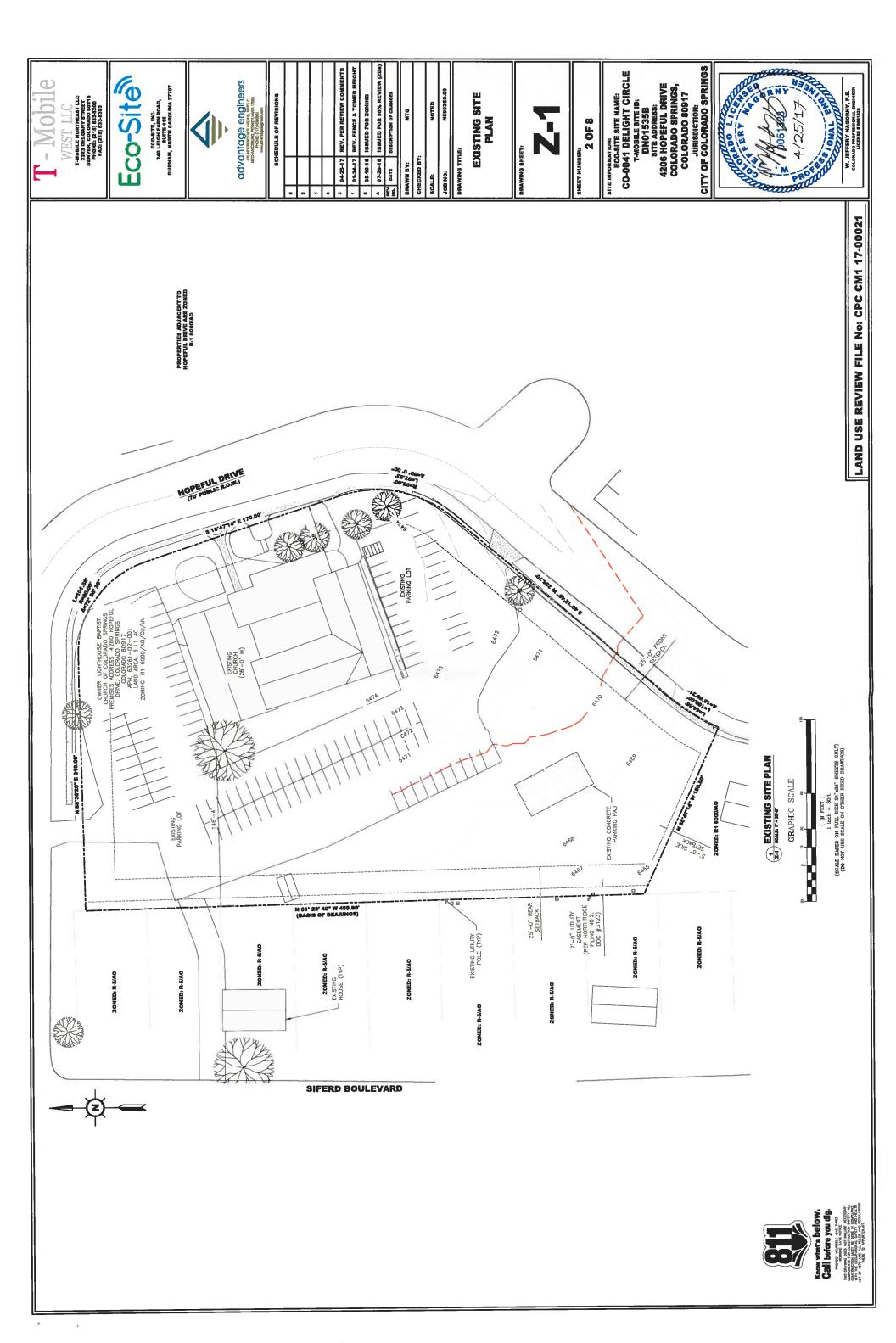
3.11 AC. / 1,600.0 S.F.

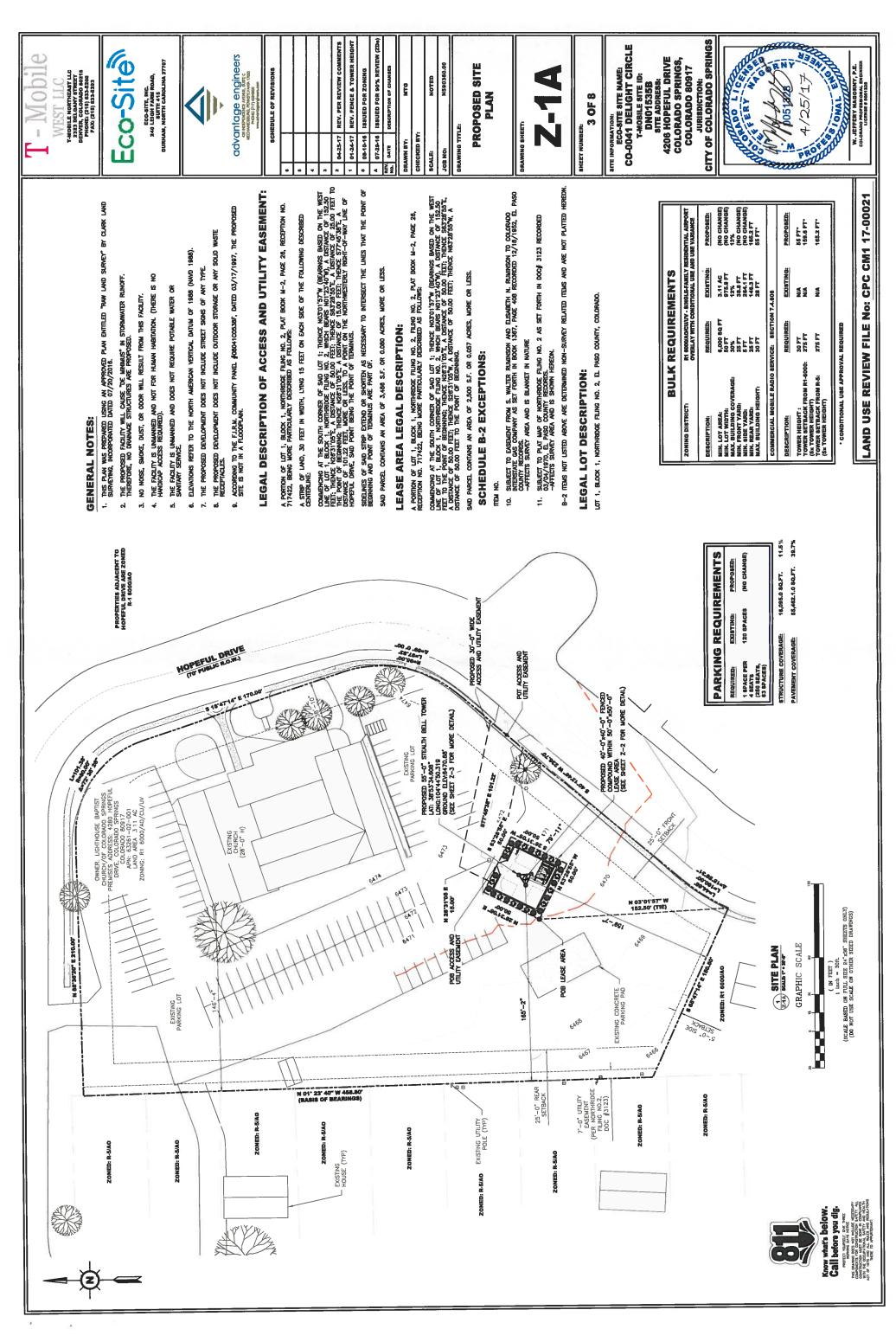
PARCEL SIZE / COMPOUND SIZE

SITE COORDINATES

CENSUS TRACT / BLOCK.

TAX ACCOUNT ID:





## ECO-SITE, INC. 240 LEIGH FARM ROAD, SUITE 418 DURHAM, NORTH CARCLINA 27707

1. FOR THE PURPOSE OF ZOMING DRAWING, THE FOLLOWING DEFINITIONS SHALL APPLY:

GENERAL NOTES

CONTRACTOR— GENERAL CONTRACTOR SUBCONTRACTOR SUBCONTRACTOR EDG—STIE CONTRACTOR OFFILE OPEGINAL EQUIPMENT MANUFACTURER

advantage engineers

SCHEDULE OF REVISIONS

PRIOR TO THE SUBMISSION OF BIDS, THE CONTRICTOR SAULL VISIT THE CELL STEE O FAMILY VISIT THE CELL CONTRIBUTED THE DESTINA CONDITIONS AND TO CONFIDENT THAT THE WORK CAN BE ACCOMPLISHED AS SHOWN ON THE CONSTRUCTION DEADWARD. ANY DISCREPANCY FOUND SAULL BE BROUGHT TO THE ATTENTION OF THE OWNER.

ALL MNTERULS FURNISHED AND INSTILLED SHALL BE IN STREAT ACCORDANCS WITH ALL APPLICABLE CONTENTIONS AND COMPLY WITH ALL LAWS.
CONTINUES RULES, FESTIAMENTE NOTICES AND CAMPLY WITH ALL LAWS.
ORDINANCES, RULES, FESTIAMENTE, AND LAWS. AND WITHOUT AND COMPLY WITH ALL ADDRESS AND CAMPLY WITH ALL APPLICABLE MUNICIPAL AND UTILITY COMPANY SPECIFICATIONS AND LOCAL JURSDICTIONAL CODES, ORDINANCES AND PARTICABLE MUNICIPAL AND UTILITY COMPANY PPLICABLE REGULATIONS.

UNIESS NOTED OTHERWISE, THE WORK SAAL INCLIDE FURNISHING MATERALS, EZIPINENT APPRITEDANCES AND LABOR NECESSARY TO COMPLETE ALL EXILATIONIS AS INDICATED ON THE DRAWINGS.

THE CONTRACTOR SHALL INSTALL ALL EQUIPMENT AND WITERALS IN ACONDANCE, WITH MANUFACTURER'S RECOMMENDATIONS UNLESS SPECIFICALLY STATED OTHERWISE.

IF THE SPECIFIED EQUIPMENT CAN NOT BE INSTALLED AS SHOWN ON THESE DRAWINGS. THE CONTRACTOR SHALL PROPOSE AN ALTERNATIVE INSTALLATION FOR APPROVAL BY THE OWNER.

CONTRACTOR SKALL DETERAINE ACTUAL ROUTING OF CONDUT, POWER AND T1 DOLLES, GROUNDING OWERS, SYOMN ON THE POWER, GROUNDING AND TELZO PAN DEAWINGS.

THE CONTRACTOR SHALL PROTECT EXCENSE INPROGREETS, PAYELENTS, CLIRES, LANDSCAPING AND STREETURES, AND DAMAGED PAYE SHALL BE CHARED AT CONTRACTOR'S EXPENSE TO THE SATISFACTION OF OWNER.

CONTRACTOR SHALL LEGALLY AND PROPERLY DISPOSE OF ALL SCRAP MITERALS, SUCH AS COAMAL CHELES AND OTHER ITEMS REMOVED FROM THE EXSTITED FACULTY. 10. CONTRACTOR SHALL LEAVE THE PREMISES IN CLEAN CONDITION.

07-29-16 185UED FOR 90% REVIEW (ZD

01-24-17 REV. FENCE & TOWER HEIG 08-10-16 ISSUED FOR ZONING

REV. PER REVIEW COMMENT:

11. CONSTRUCTION SHALL COLINEY WITH ECO-SITE MUSTER SPECIFICATIONS AND THESE DRAWNIGS. WHERE A CONFLICT EXISTS, IT IS CONTRACTOR'S RESPONSILITY TO NOTIFY OWNER. 12. NOTHING CONTAINED IN THESE DRAWINGS SHALL CREATE ANY CONTRACTUAL RELATIONS BETWEEN ANY SUBCONTRACTOR(S) AND ECO-SITE.

NOTED

COMPOUND

13. CONTRACTOR SHALL HOLD HARMESS ECO—STE AND ITS REPRESENTATIVES FROM ALL SUITS, ACTIONS, OR CLAMS OF ANY KIND BROUGHT ABOUT AS A RESULT OF ANY INJURES OR DAMAGES SUSTAINED BY PRESON(S) OR PROPERTY DURING THE CONSTRUCTION OF THIS PROJECT.

EXCAVATIONS
CONSTRUCTION
STEEL EBECTION
POWER TRANSMISSION & DISTRIBUTION
CRAMES & DERRUCKS IN CONSTRUCTION

CITY OF COLORADO SPRINGS TTE INFORMATION:

ECO-SITE SITE NAME:

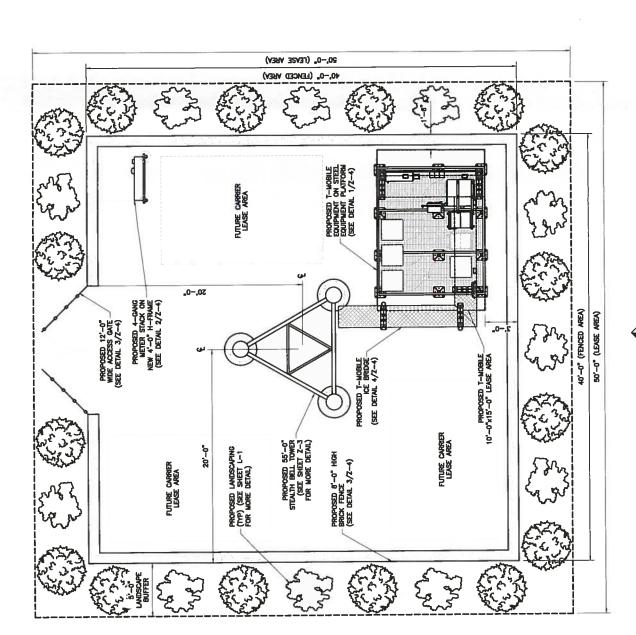
CO-0041 DELIGHT CIRCLE STTE ADDRESS:
4206 HOPEFUL DRIVE
COLORADO SPRINGS,
COLORADO 80917


4 OF 8

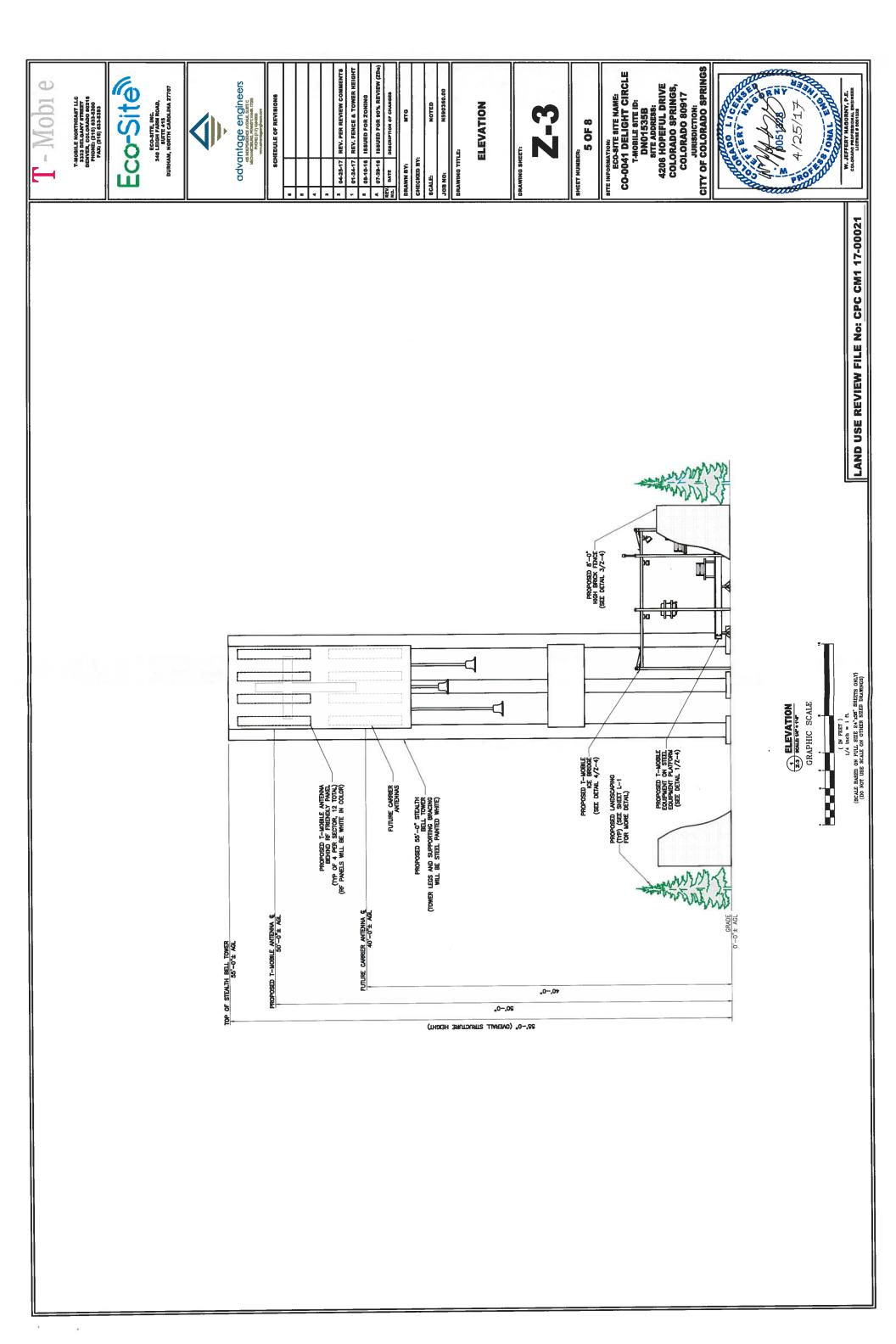


Know what's below.

LAND USE REVIEW FILE No: CPC CM1 17-00021







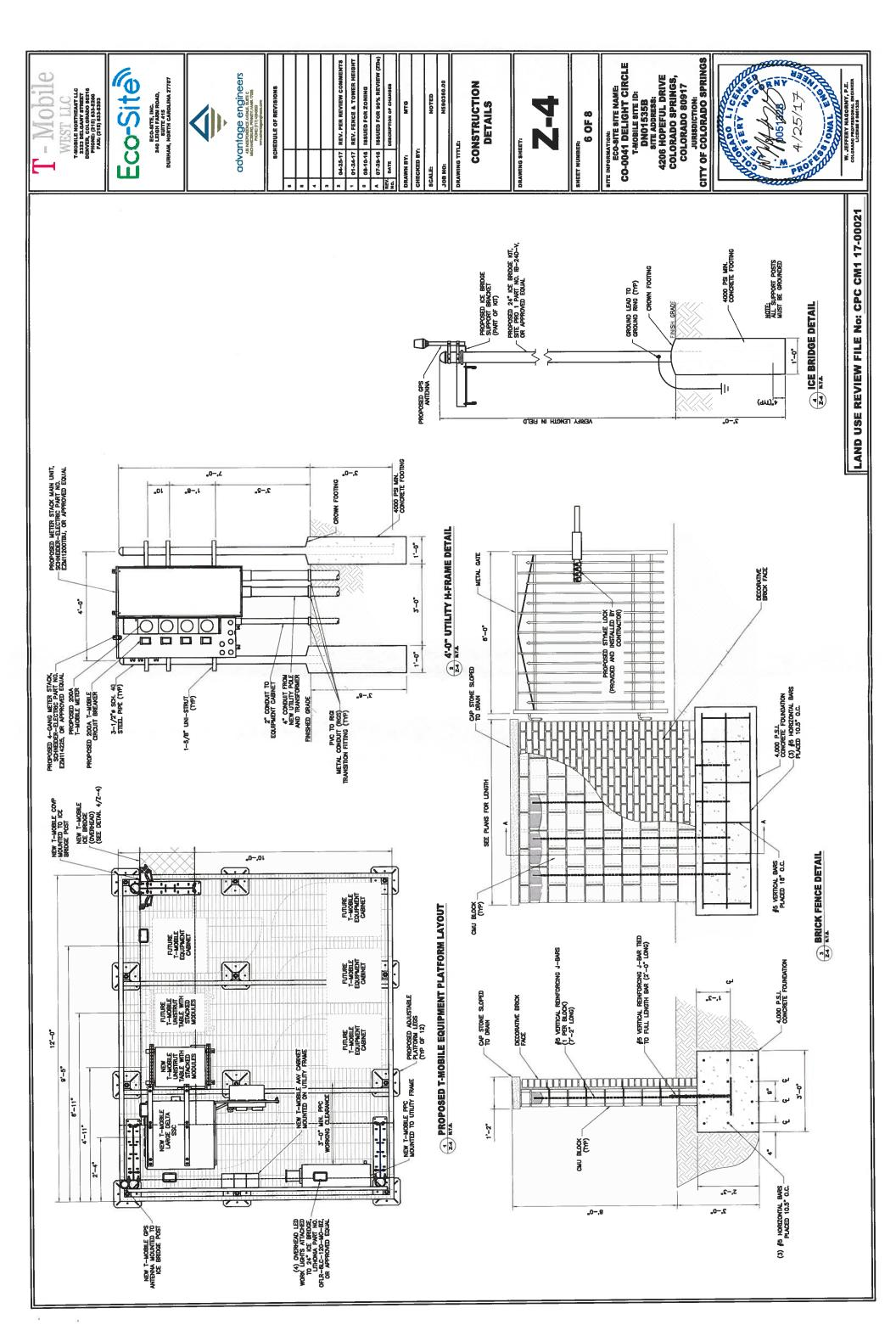


FIGURE 1 - Site Plan

