CITY OF COLORADO SPRI

Galloway
Paning, Architecture Engineering
735 Testure Diversing of 135 Testure Diversing of 135

OVERALL DEVELOPMENT THE CREST AT WOODMEN

COPYRIGHT	HESE PLANS ARE AN INSTRUMENT OF FRVICE AND ARE THE PROPERTY OF
SOPY.	HESE P



SHEET	TITLE	Q.
CP0.0	COVER SHEET	-
CP1.0	EXISTING CONDITIONS PLAN	2
CP1.1	CONCEPT PLAN	e
CP3.1	UTILITY AND PUBLIC FACILITY PLAN	*
CP4.1	STREAMSIDE OVERLAY PLAN	ĸ

SPRINGS, CO B0920	CITY OF COLDRADO SPRINGS, CO	630830390	PLANNED WOUSTRAL PARVOCHOMICHS OF RECORDISTREAMSIDE OVERLAY ZONE' (PIPTICR SS)	78.30 ACRES	FLOCO ZONE "X" AND "AE" AREA DETERMINED TO BE OUTSIDE THE 500-YEAR FLOOD PLAIN	WAREHOUSE STORAGE	PROPOSED DEVELOPMENT DATA	C.5 INTERMEDATE BUSINESS MIXED COMMERCIAL RETAL RESTALRANT GROCERY OFFICE, WARRHOUSE STORAGE	FRONT 28" SIDE 29" REAR 29"	25 JADJACENT TO E WOODMEN RD.) 10 (ADJACENT TO PUBLIC R.O.W.)	57	VARIES	MA	ECHERAL OFFICE 19ACE PRI 40 SE RESTARANH 1 SPACE PRI 40 SE RESTARANH 1 SPACE PRI 40 SE RECURED WACHOUSE 1 SPACE PRI 400 SE RECURED WACHOUSE 1 SPACE PRI 400 SE RECURED WACHOUSE 1 SPACE PRI 400 SE ACCOURANE 10 USE AND 100 SEASON SAND SAND SAND SAND SAND SAND SAND SAND SAND
SIE AGGESS	JURSDICTION	TAX SCHEDULE HUNBER	ZONANG DISTRACT (EXISTRAC)	SITE APEATOTAL ACPEAGE	FLDCDPLAIN	EXISTING LANDLISE	PROPOSED D	PROPOSED ZOABAGAUSES	BUILDING SETBACKS	LANDSCAPE SETBACK	MAXBAUM BUILDING HEIGHT	BURLDING FOOTPRINT	PERCENT OF LOT CONFINGE	PARVICE, PARONG RECURED SHALL RE BASED ON PROCEED CONTROL SHALD CONSISTENT WITH OF STREET PARONG STANDARDS REFORMERT ANDLE A. PART 2. OF STREET PARONG STANDARDS, CITY OF COLDRADO SPRINGS.

440 S.F. 110 S.F. 1800 S.F. 1900 S.F. SPACES SPACES 1, PART 2	l l
GENERAL OFFICE I SOACE PRE ALE CRESTINGAMENT SOACE PRE TO SEE CRESTINGAMENT SOACE PRE TOTO SEE PRODUCED ALE STORY SOACE PRE TOTO SEE ACCORDENCE TO LESS AND STORY SOACE PROVIDED SEE OF STREET PARE A PARTICLE FAMILY.	OF THE PROJECT AND NOT WITHIN INTERNA
PARMIC: PARMIC RECIPED SHILLEE BASED ON REVEL DOMENTIES AND BANKESTERN WITH OFFS TREET PARMON BY AND ASS PER CAUTES! ANTOLE 4 PART 2: OFF STREET PARMON STANDARDS, CITY OF COLUMNOS	* SIDE SETBACKS APPLY TO THE PERBPHERY OF THE PROJECT AND NOT WITHIN INTERNAL

BY CARLON CONTROL TO SERVICE THE SERVICE THE SERVICE THE OWN CONTROL TO SERVICE THE OWN VET WALL RETEMBERS TO BE CONTROL THOSE THE CONTROL THEO THIN ACCORDANCE TO PLOY THE SERVICE THE CONTROL TO THE THIN ACCORDANCE TO THE SERVICE THE CONTROL TO THE SERVICE T
BENCHMARK
COLORADO BPRINGS UTILITIES FACULTIES INFORMATION MANACEMENT SYSTEM (FILIS) MONUMENT F. 31, BEING A 3,25° ALDMINIM CAP ON AN ALUMANA ROO SET FLUSHWITH THE
GROUND IN AN OPEN FIELD, APPROXIMATELY 125 FEET NORTH OF THE NORTH EINGE OF DUBLIN ROAD, AND 157,7 FEET WEST OF THE WEST PARKING LOT CLAB AT THE US WEST BUILDING.

A CONTRACTOR OF THE PROPERTY O	LEGAL DESCRIPTION	LOT 1, BLK 1 LOCART SUB NO 5, EX PT TO STATE DOT PER REC/200183123 THAT PT COV TO CITY BY REC #209048221, EX THAT PT CONV TO CITY BY

COVER SHEET

	THE CREST AT WOODMEN CONCEPT PLAN COLORADO SPRINGS, EL PASO COUNTY, COLORADO
MEETS & BOUNDS LEGAL DESCRIPTION AWARE or LUIS LIBBA AND THE RESONATE LAND AT 183. ARANCE OF LUIS LIBBA AND THE RESONATE LAND AT 183. ARANCE OF LUIS LIBBA AND THE SOUNDEST CLAFFIELD SECONDAL TEST. BARN OF RETHE ALCOLOGOUS SHOULDS. IN PROCEEDING OF SECONDAL TEST. BARN OF SHORT CHARLES AND THE SECONDAL SHOULDS. BARN OF SHORT CHARLES AND THE SECONDAL SHOULDS. BECONDAL IN LEE IN AND DOUBT CHARLES AND THE SECONDAL THE PER SECONDAL THE ALCOLOGOUS CHARLES AND SHOULDS. BECONDAL IN LIFE AND DOUBT CHARLES AND THE SECONDAL THE PER SECONDAL THE ALCOLOGOUS THE ALCOLOGOUS CHARLES AND SHOULDS. BECONDER AN LIFE TO SECONDAL THE SECONDAL SHOULDS. THE SECONDAL AND SHOULD CHARLES AND AND THE MEDIC THE TO THE THOULD SHOULD S	AMOOMEN RD
THENCE NOT VIZAY A DISTINCE OF 101.3 FEET. THENCE NOT VIZAY A DISTINCE OF 101.3 FEET. THENCE NOT VIZAY AND ADDINCE OF 101.3 FEET TO AND AND AND TO THE OR DANAIDE. THENCE AND AND ORNE ID THE LEFT HANNO AND AND AS THE ADDINA AND EDITIVE OF 181.3 FEET. THENCE AND AND ORNE ID THE LEFT, HANNO AND AND AS THE ADDINA AND EDITIVE OF 181.3 FEET. A DISTINCE OF 48 STEET TO AND ADDINANCE. THENCE AND ORNE ID THE LEFT, HANNO AND ADDINANCE. THENCE AND AS THE ADDINANCE OF 48 STEET TO AND ADDINANCE. THENCE AND AS THE ADDINANCE OF 48 STEET TO AND ADDINANCE. THENCE AND ADDINANCE OF 18 STEET AND ADDINANCE OF 181.7 ADDINANCE. THENCE AND ADDINANCE OF 18 STEET AND ADDINANCE. THENCE ADDINANCE OF 181.5 THEN AND ADDINANCE OF AND ADDINANCE. THENCE ADDINANCE ADDINANCE AND AND ADDINANCE OF AN ATTENTION OF AND ADDINANCE. THENCE ADDINANCE OF 181.5 THEN ADDINANCE OF 48 FEET. THENCE CONTRACT OF THE ADDINANCE OF 48 FEET.	SITE MAP
THERECE STOT 12 TE. A DISTANCE OF 41.21 FET TO AND-HANGEN FORT OF CLEMATURE. HANGEL AND SHOULD CONFIT TO THE CHIEFLY AND A COSTORING OF STATESTET. A CHIMPA, WALE TO RESTAURCE AND A COSTORING OF STATESTET A CHIMPA, WALE TO SHANCE OF STATESTET AND A COSTORING OF STATESTET AND A	NUCLINITY MAD VIENDE TALE DO BLYD VOINTY MAD T = 2000
TO RECEIVE WITH RELLANGED TO PRESENT. COMBERGORAL IT RES COUNT GUARTER CORRECT OR SOURCE TO THE PROCESS NOT'L'TE. A DOUNCE OF NATE THE NAME WE'NE FOR THE SOURCE OF IRRANIEST TO A POWER OF THE SOURCE OF THE THE NAME WE'NE SOURCE OF IRRANIEST TO A POWER FROM SOURCE OF THE THE NAME OF 444.5 THE I AND I NOTO DEPOWER OF HIT THAN WAO LONGO OF THE SOURCE OF THE SOURCE OF THE SOURCE OF INTITA'S WAO LONGO FROM SOURCE OF THE SOURCE OF THE SOURCE OF INTITA'S WAO LONGO FROM SOURCE OF THE SOURCE OF THE SOURCE OF INTITA'S WAO LONGO FROM SOURCE OF THE SOURCE OF THE SOURCE OF THE SOURCE OF INTITA'S WAO LONGO FROM SOURCE OF THE SOURCE OF THE SOURCE OF THE THE A CORPINA WAD E FROM SOURCE OF THE SOURCE OF THE SOURCE OF THE THE A CORPINA WAD E FROM SOURCE OF THE SOURCE O	CC.09 78.6 PANSE 1 CF WASTER PLAN TO TO TO TA ALMONG STREAM THETTER BANK MEDICAL COST OF SETAL STREAM STREA

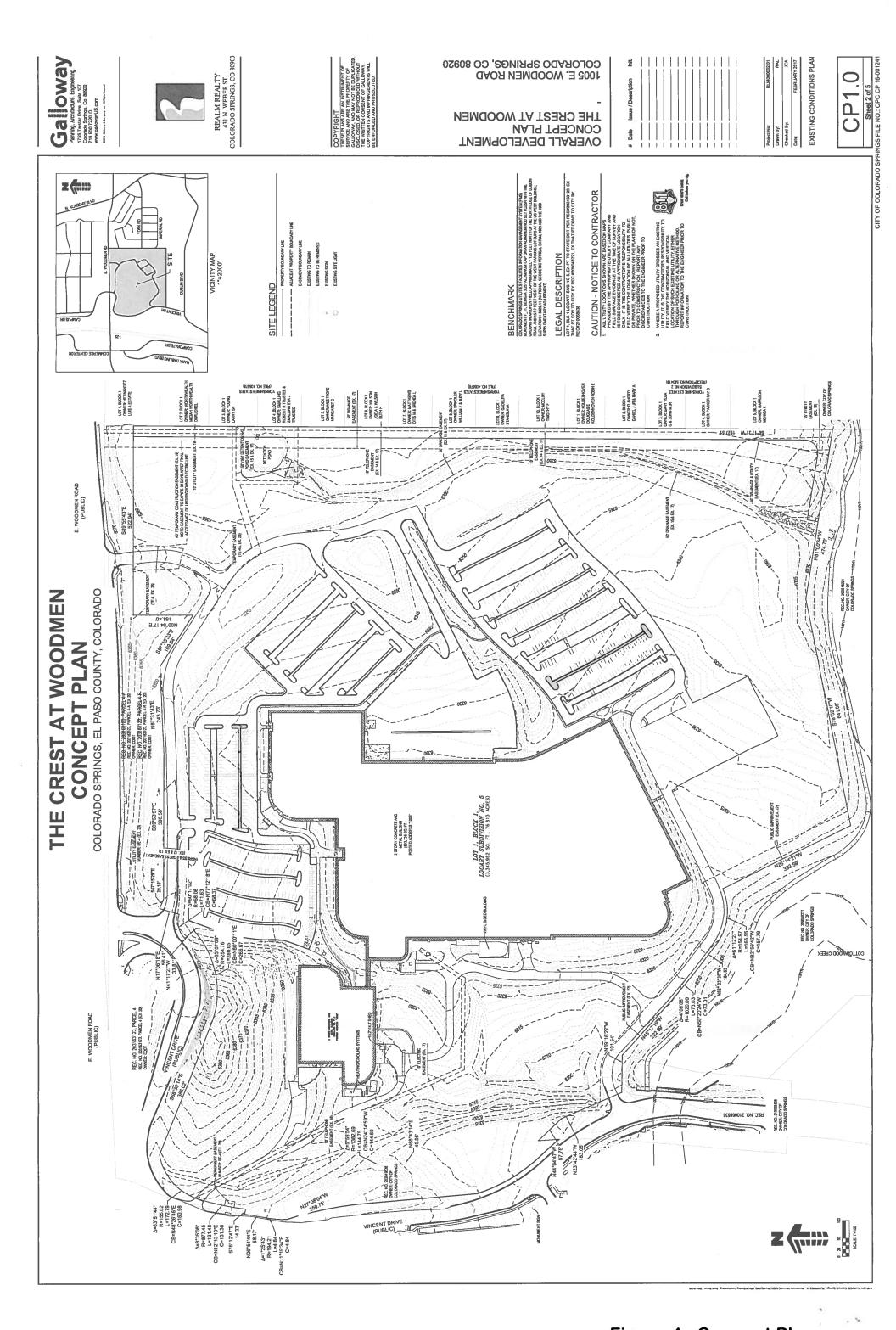


Figure 4 - Concept Plan Crest at Woodmen

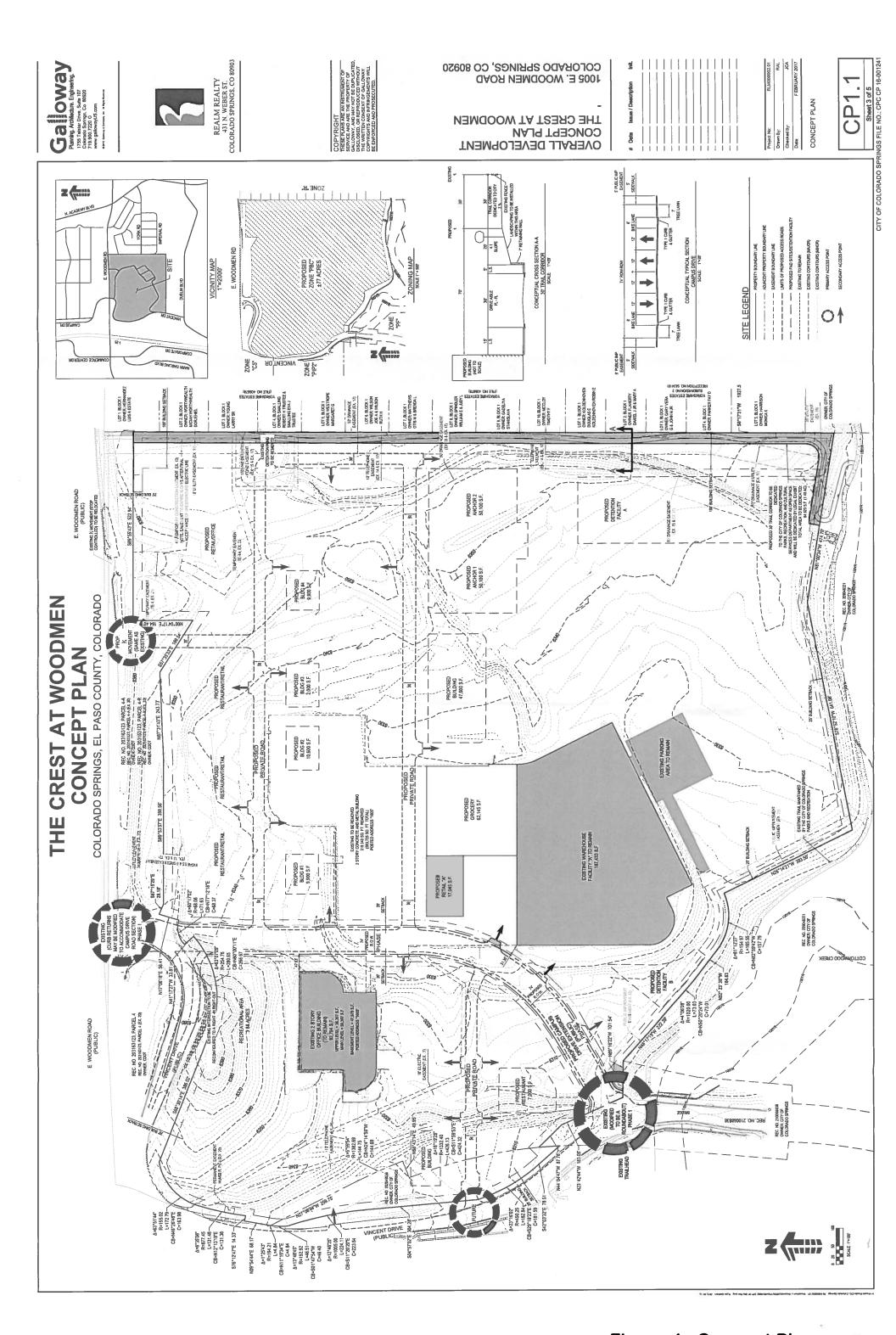


Figure 4 - Concept Plan Crest at Woodmen

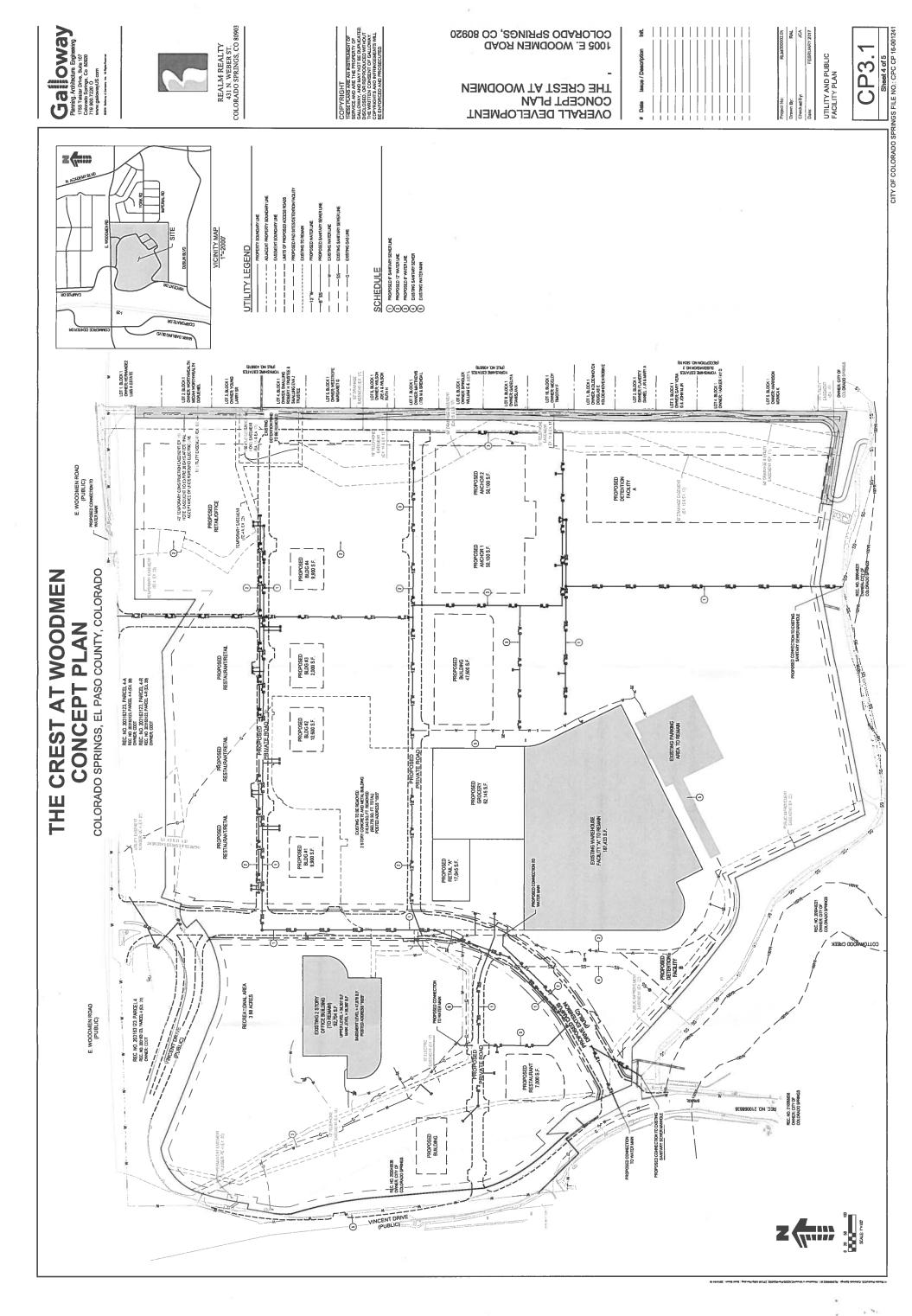


Figure 4 - Concept Plan Crest at Woodmen

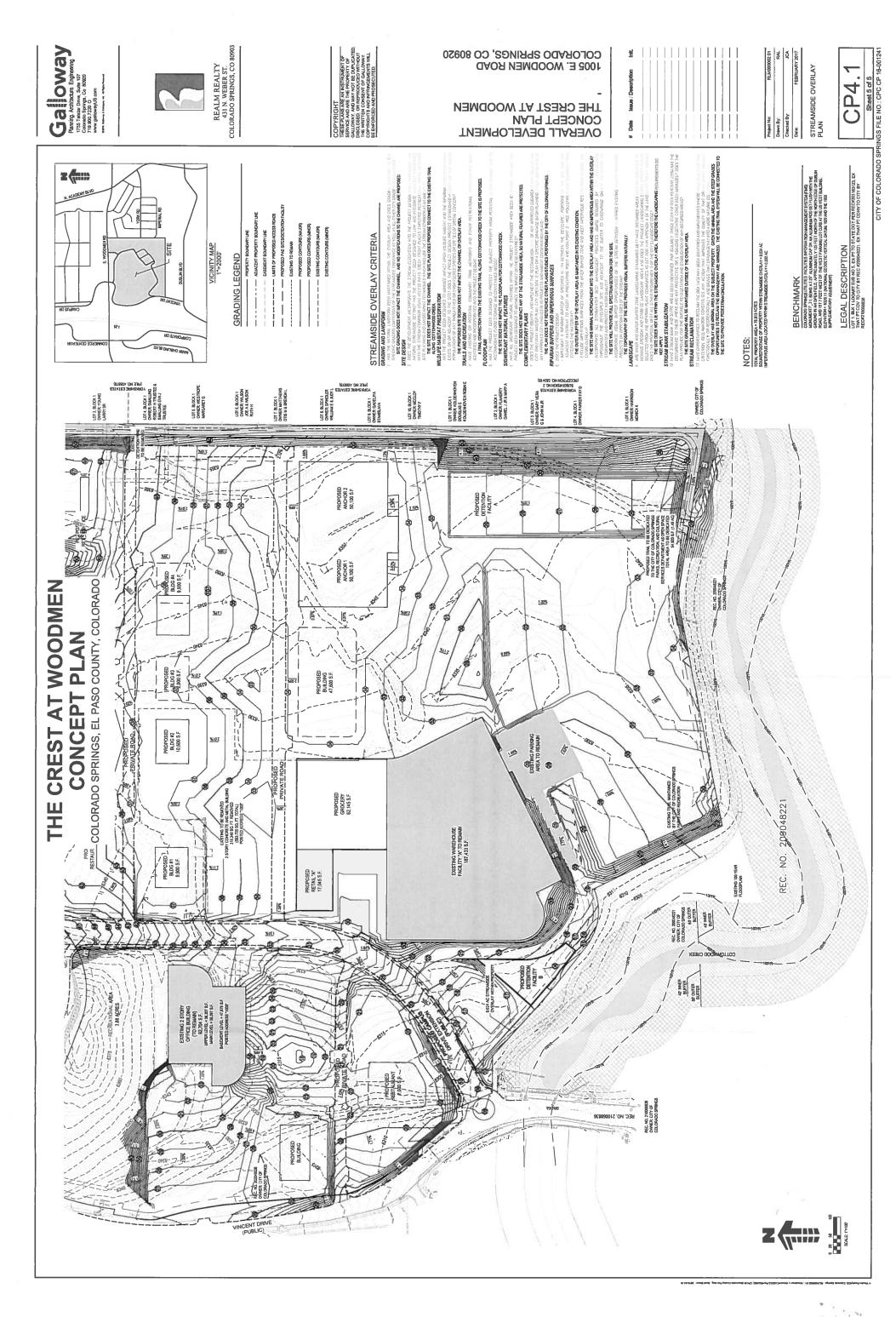


Figure 4 - Concept Plan Crest at Woodmen