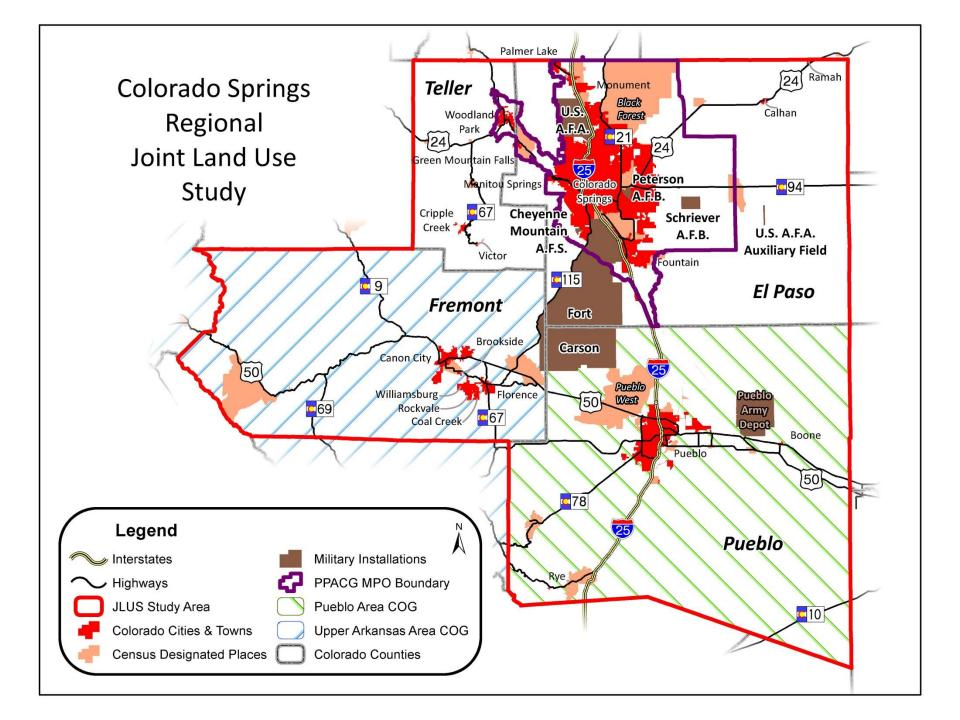
COLORADO SPRINGS REGIONAL JOINT LAND USE STUDY



What's a joint land use study?

- A community-focused process
- Examines local issues related to land use when military installations and communities are neighbors
- Will produce a road map to address the issues, promote compatible land use





What will it cover?

- Detailed land use assessment
- Inventory of compatibility challenges
- Assessment of regional growth trends
- Resources that will facilitate communitydevelopment decision-making
- Recommendations and strategies to promote compatible land use

Study partners

- PPACG (project manager)
- Local military installations
- Elected officials and staff from El Paso, Pueblo, Fremont, Teller counties, metropolitan districts and cities
- Federal Office of Economic Adjustment (project sponsor)
- Colorado Department of Veterans and Military Affairs
- Regional Business Alliance

- U.S. Forest Service
- Federal Aviation Administration
- Colorado Department of Transportation
- Bureau of Land Management
- Pueblo Chamber of Commerce
- Colorado Springs Airport
- Legislators and community leaders
- Area residents

Issues to discuss

- Water, stormwater, waterways
- Trails, recreation, and cultural resources
- Use of airspace
- Transportation
- Alternative energy development
- Noise and/or vibration
- Other challenges identified by community



Public input



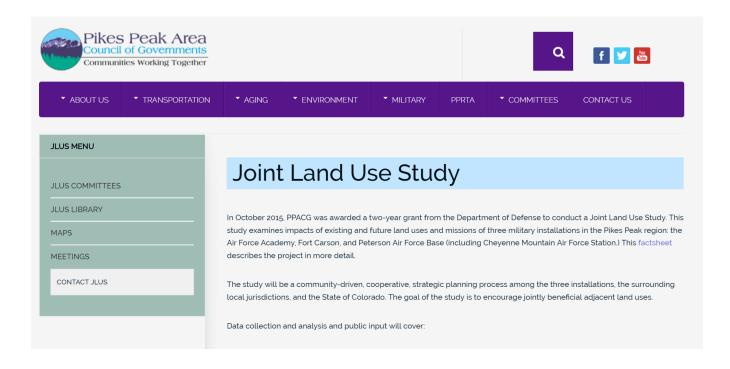
- Telephone town halls
- Speakers bureau
- Community meetings
- Email updates
- Web-based comments:
- Take the community survey at ppacg.org by May 31

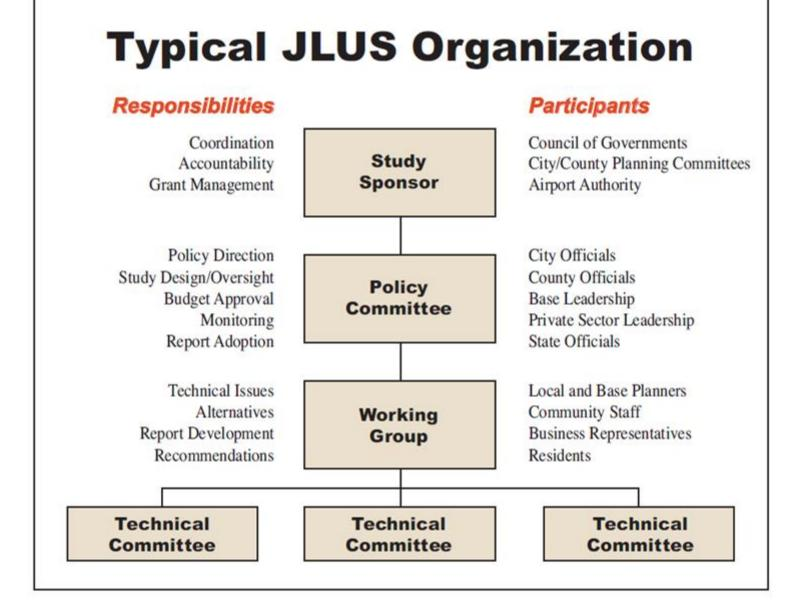
Next steps

- Research:
 - Compile and analyze community feedback
 - Installation documents
 - Community documents
- Draft plan to community (Fall of 2017)
- Implementation plan (2018)

Contact us

- www.ppacg.org/jlus
- JLUS@ppacg.org
- 719-471-7080





COLORADO SPRINGS REGIONAL JOINT LAND USE STUDY

Policy committee

- Ft. Carson
- Peterson and Schriever Air Force Bases
- Cheyenne Mtn. Air Force Station
- Air Force Academy
- State Department of Military and Veterans Affairs
- PPACG
- Cities of Colorado Springs, Fountain, Pueblo
- El Paso, Fremont, and Teller counties
- Colorado Springs Regional Business Alliance
- Pueblo West Metro District
- Town of Monument
- U.S. Forest Service
- Federal Aviation Administration

Technical committee

- Planning directors for Colorado Springs,
 Monument, Fremont and Pueblo counties
- Fountain deputy city manager
- El Paso County executive director
- Teller County director of community development
- CDOT region 2 engineer
- Pueblo West metro district manager
- Department of Military and Veterans Affairs resource director
- Colorado Springs Utilities systems extension manager
- Parks and Wildlife conservation biologist
- Ft. Carson director of public works
- Peterson, Cheyenne Mountain civil engineering squadron deputy directors
- Schriever commander
- Air Force Academy installation management chief
- Bureau of Land Management field manager
- FAA air traffic manager
- USDA Soil Conservation Service