ORDINANCE NO. 16-5

AN ORDINANCE VACATING AN UNDEVELOPED CITY RIGHT-OF-WAY CONSISTING OF .22 ACRES LOCATED

AT WOLFF PLACE EAST OF 23RD STREET

NOW, THEREFORE, BE IT ORDAINED BY THE CITY COUNCIL OF THE CITY OF

COLORADO SPRINGS:

City Council hereby finds, determines and declares that it is in the Section 1.

best interest of the city and its citizens to vacate the public right-of-way as described on

Exhibit A, attached and made a part of this Ordinance, and accordingly that the same

is hereby vacated as follows:

Vacating an undeveloped city right-of-way consisting of .22 acres located at

Wolff Place east of 23rd Street.

Containing a calculated area of 9,500 square feet (0.21809 acre), more or less, and retaining the utility easement reserved on the north 10' side of Wolff Place as requested by Colorado Springs Utilities as shown on Exhibit B. The public utility easement is subject to those terms and conditions as specified in the instrument recorded at Reception Number 212112548 of the records of El Paso County,

Colorado, except any dual easements as defined by City Code section 7.7.607.

Section 2. This ordinance shall be in full force and effect from and after its

passage and publication as provided by Charter.

Section 3. Council deems it appropriate that this ordinance be published by

title and summary prepared by the City Clerk and that this ordinance shall be available

for inspection and acquisition in the Office of the City Clerk.

Introduced, read, passed on first reading and ordered published this 12th day of

January, 2016.

Finally passed: January 26, 2016

Council Presider

Mayor's Action:

1

×	Approved on	<u>6</u> .
	Disapproved on <u>U</u>	, based on the following objections:
		Mayor W. Suthers
Cou	uncil Action After Disapproval:	
	Council did not act to override the Finally adopted on a vote of	•
		failed to override the Mayor's veto.
		Council President
ΑΠΙ	EST:	
Sarc	ch B. Johnson, Try Clerk State Colonado	



VACATING AN UNDEVELOPED CITY RIGHT-OF-WAY CONSISTING OF .22 ACRES

LOCATED AT WOLFF PLACE EAST OF 23RD STREET" was introduced and read at a regular meeting of the City Council of the City of Colorado Springs, held on January 12, 2016; that said ordinance was finally passed at a regular meeting of the City Council of said City, held on the 26th day of January, 2016, and that the same was published by title and summary, in accordance with Section 3-80 of Article III of the Charter, in the Transcript, a newspaper published and in general circulation in said City, at least ten days before its passage.

IN WITNESS WHEREOF, I have hereunto set my hand and affixed the seal of the

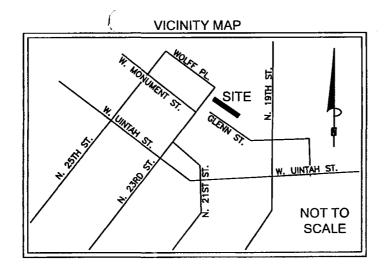
City, this 28th day of January, 2016.

Sarah B. Johnson,

1st Publication Date: January 15, 2016 2nd Publication Date: February 3, 2016

^{2rd Publication Date: February 3, 2016}

Effective Date: February 8, 2016 Initial:



Legal Description: Portion of Wolff Place to be vacated

That portion of Wolff Place as platted in Ramona Addition, a Subdivision Of Blocks 61, 81 and 90 in East Colorado City, recorded in Plat Book L at Page 56 and as also platted in Resubdivision Of The Northwesterly 100 Feet of Tract 22 In Ramona Addition, a Subdivision Of Blocks 61, 81 and 90 in East Colorado City, City of Colorado Springs, El Paso County, Colorado described as follows:

Beginning at the northwesterly corner of Lot 3 in said Resubdivision, said point being on the easterly right—of—way line of 23rd Street as platted in said Ramona Addition; thence North 37 degrees 35 minutes 00 seconds East, along said easterly line, 40.00 feet to the northeasterly line of said Wolff Place:

- 1) thence South 52 degrees 25 minutes 00 seconds East, along said northeasterly line, 271.78 feet to the westerly line of Panorama Heights as recorded in Plat Book K2 at Page 51;
- 2) thence South 0 degrees 00 minutes 00 seconds East, along said westerly line and its southerly prolongation, 37.86 feet to the southwesterly right—of—way line of said Wolff Place;
- 3) thence North 52 degrees 25 minutes 00 seconds West, along said southwesterly line, 194.87 feet to the easterly line of said Wolff Place as platted in said Resubdivision;
- 4) thence South 37 degrees 35 minutes 00 seconds West, along said easterly line, 10.00 feet to the southwesterly line of said Wolff Place, said point also being the easterly corner of said Lot 3;
- 5) thence North 52 degrees 25 degrees 00 seconds West, along the southwesterly line of said Wolff Place (said line also being the northeasterly line of said Lot 3), a distance of 100.00 feet to the point of beginning.

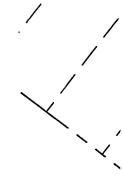
Containing a calculated area of 9,500 square feet (0.21809 acre), more or less.

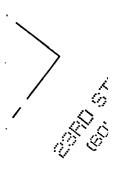
COMPASS SURVEYING & MAPPING, LLC

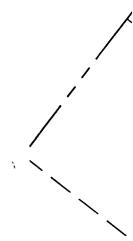
8015 CHANCELLOR DRIVE COLORADO SPRINGS, CO 80920 719-354-4120 WWW.CSAMLLC.COM



RIGHT-OF-WAY A PORTION





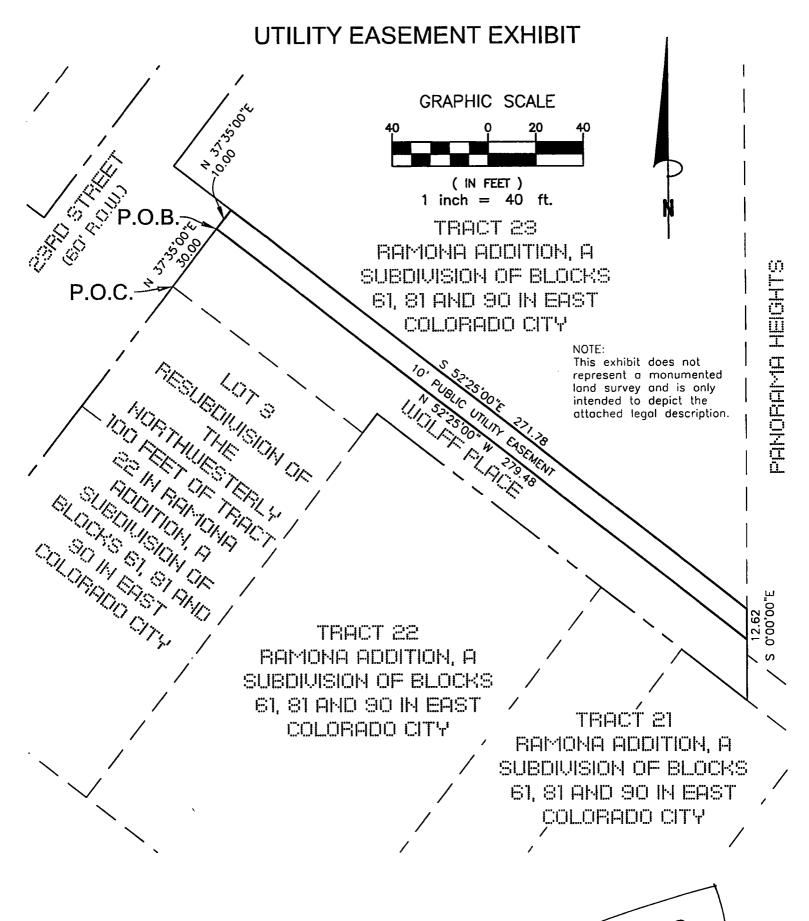


Legal Description: 10 foot Public Utility Easement

That portion of Wolff Place as platted in Ramona Addition, a Subdivision Of Blocks 61, 81 and 90 in East Colorado City, recorded in Plat Book L at Page 56 and as also platted in Resubdivision Of The Northwesterly 100 Feet of Tract 22 In Ramona Addition, a Subdivision Of Blocks 61, 81 and 90 in East Colorado City, City of Colorado Springs, El Paso County, Colorado described as follows:

Commencing at the northwesterly corner of Lot 3 in said Resubdivision, said point being on the easterly right-of-way line of 23rd Street as platted in said Ramona Addition; thence North 37 degrees 35 minutes 00 seconds East, along said easterly line, 30.00 feet to the point of beginning;

- 1. thence North 37 degrees 35 minutes 00 seconds East, continuing along said easterly line, 30.00 feet to the northeasterly line of said Wolff Place;
- 2. thence South 52 degrees 25 minutes 00 seconds East, along said northeasterly line, 271.78 feet to the westerly line of Panorama Heights as recorded in Plat Book K2 at Page 51;
- 3. thence South 0 degrees 00 minutes 00 seconds East, along said westerly line, 12.62 feet;
- 4. thence North 52 degrees 25 minutes 00 seconds West, 279.48 feet to the point of beginning.



COMPASS SURVEYING & MAPPING, LLC

8015 CHANCELLOR DRIVE COLORADO SPRINGS, CO 80920 719-354-4120 WWW.CSAMLLC.COM

PROJECT No. 15-197 Nov 16, 2015; Revised: Dec. 01, 2015