Tutt Corners Addition

Annexation, Zoning, Concept Plan

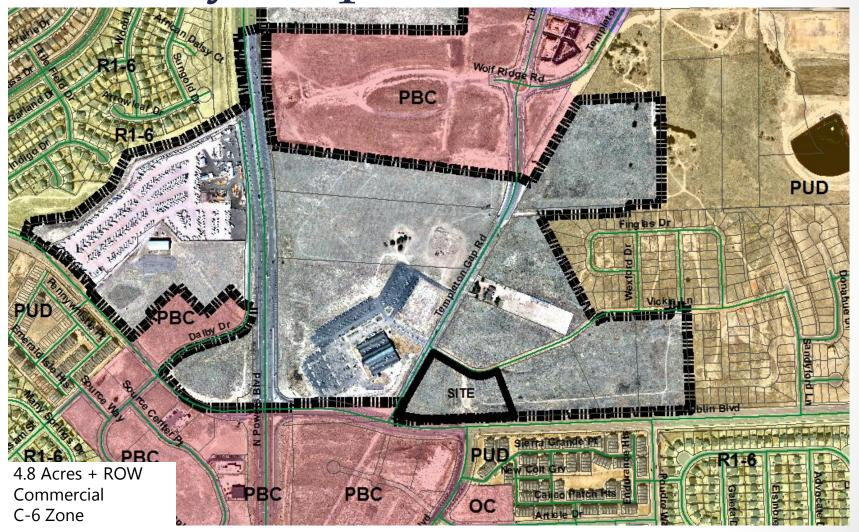
City File Numbers CPC A 14-00133 - LEGISLATIVE CPC ZC 14-00134 - LEGISLATIVE CPC CP 14-00135 – QUASI-JUDICIAL

City Council, July 14, 2015 Meggan Herington, AICP Principal Planner



2

Vicinity Map



Annexation

- Annex 6.3 acres into the City of Colorado Springs
- Develop property on City Services
- Inclusion into the SECWCD
- Fiscal Impact Analysis
- Annexation Agreement
 - Pay police and fire fees with platting
 - Dedicate ROW for Tutt Boulevard
 - Water and sanitary sewer design
 - Contribution for curb, gutter and sidewalk for Tutt
 - Cost recovery filed for Dublin





Establish Zoning

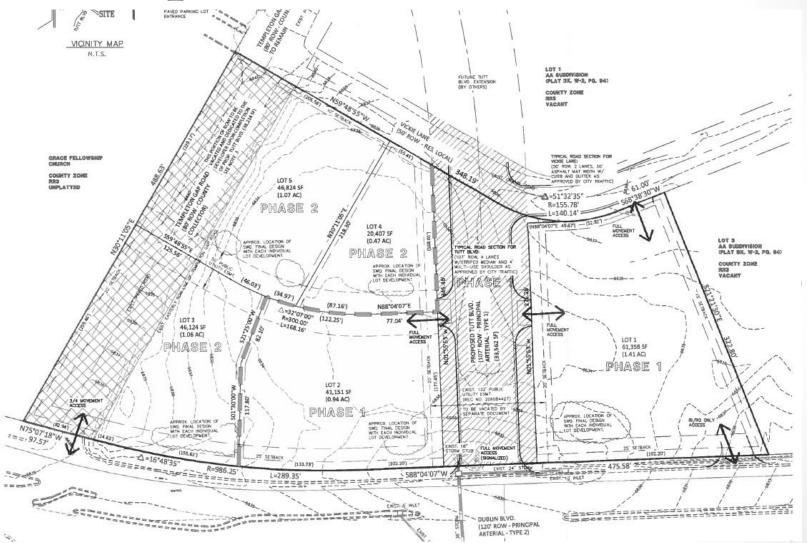
- Establish the C-6/AO Zone
- General Business with an Airport Overlay
- Allow all uses in permitted and conditional in the C-6 zone

 "District accommodates general commercial uses that are typically high volume traffic generators and are generally dependent on more than the immediate neighborhood for their market area."

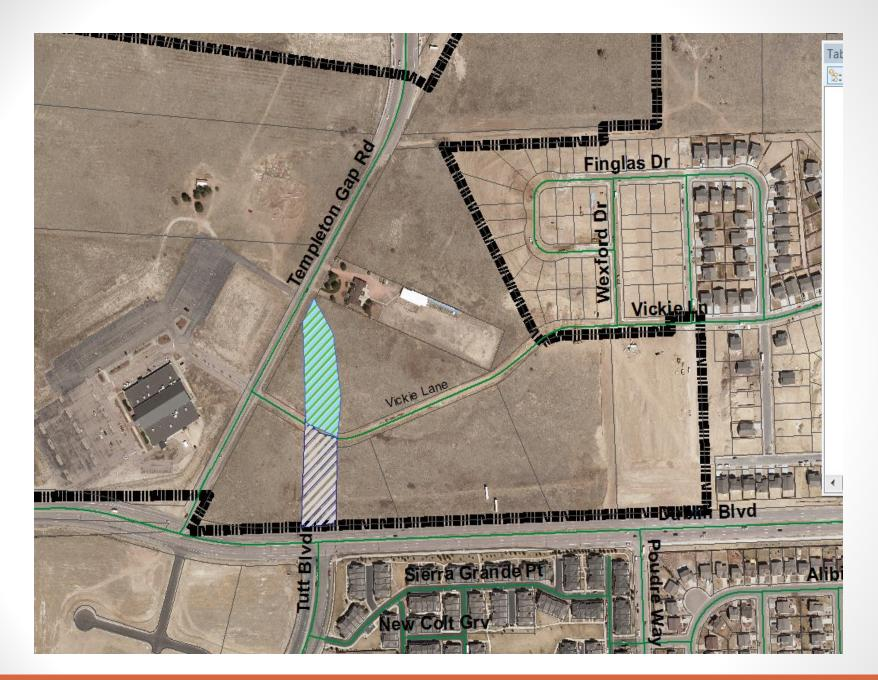




Concept Plan









Stakeholder Process

- Noticed 228 neighbors within 500 feet
- Posted property
- No neighborhood opposition was received,
- Review agencies have commented on support of the project including COS Airport, Utilities, Fire, Engineering, SD 49 and E-911/Police.



Recommendation

City Planning Commission recommended approval unanimously (7-0) at their May 21st hearing.

Staff recommends approval of the applications, finding that they are in conformance with City Code, Comprehensive Plan and Annexation Plan.

Questions?

