

### Project Update

Dave Watt, PE CDOT Resident Engineer

Colorado Springs City Council May 11, 2015



## Agenda

- Goals
- Purpose and Benefits
- Status
- Project Configuration
- General Schedule
- Team Members



## Project Goals

- Maximize overall safety, capacity and operation of the interchange and the surrounding transportation network within the Project budget.
- 2. Complete project construction to be fully operational by December 1, 2017.
- Minimize impacts and inconvenience to the community, motorists, businesses, downtown and the public during construction.
- 4. Achieve an aesthetically-pleasing design compatible with current and future amenities and enhancements in and around the interchange.

## Purpose and Benefits

- Improve Safety
- Improve Capacity
- Provide 6-lanes on I-25
- Improve Interchange Traffic Flow
- Improve Trail Connectivity



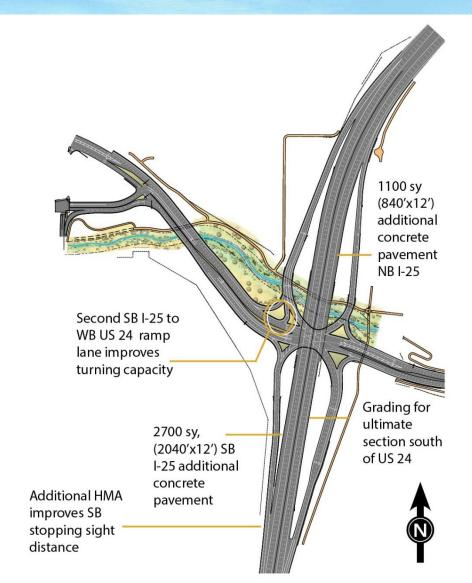
### Status

- Kraemer North America and Tsiouvaras, Simmons Holderness Design/Build Team Selected
- Notice To Proceed 1 Issued April 2, 2015
- Design efforts underway
- Initial site preparations underway
- Initial Construction Phase is beginning in June

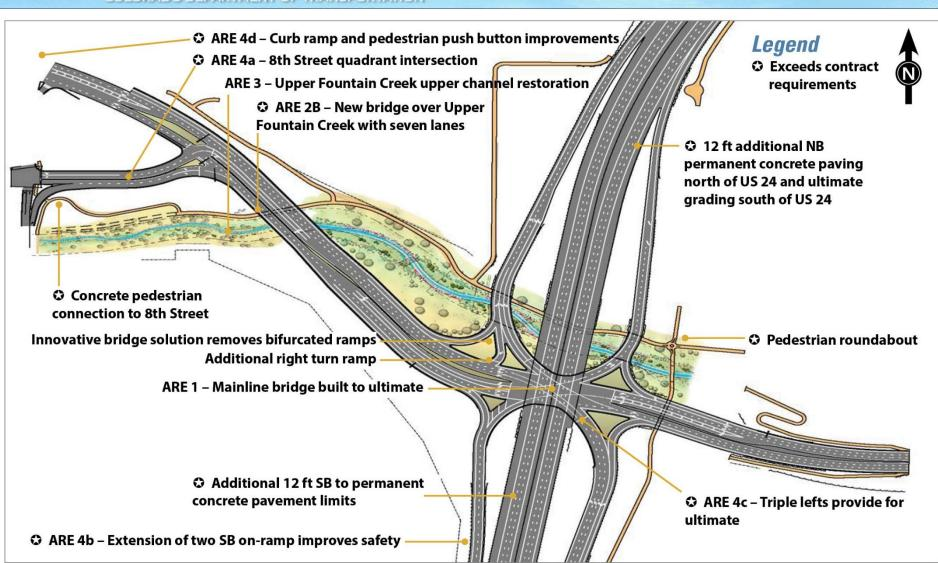


#### COLORADO DEPARTMENT OF TRANSPORTATION

# Project Configuration



COLORADO DEPARTMENT OF TRANSPORTATION







I-25 over Cimarron Looking East



COLORADO DEPARTMENT OF TRANSPORTATION



COLORADO DEPARTMENT OF TRANSPORTATION



## Project Schedule

Notice to Proceed

Design Underway

Phase 0 Construction (Work Offline)

Phase 1 Construction (Mainline Work)

Project operationally complete

Construction Completion

April 2, 2015

April 2015

June 2015

March 2016

December 1, 2017

April 2018



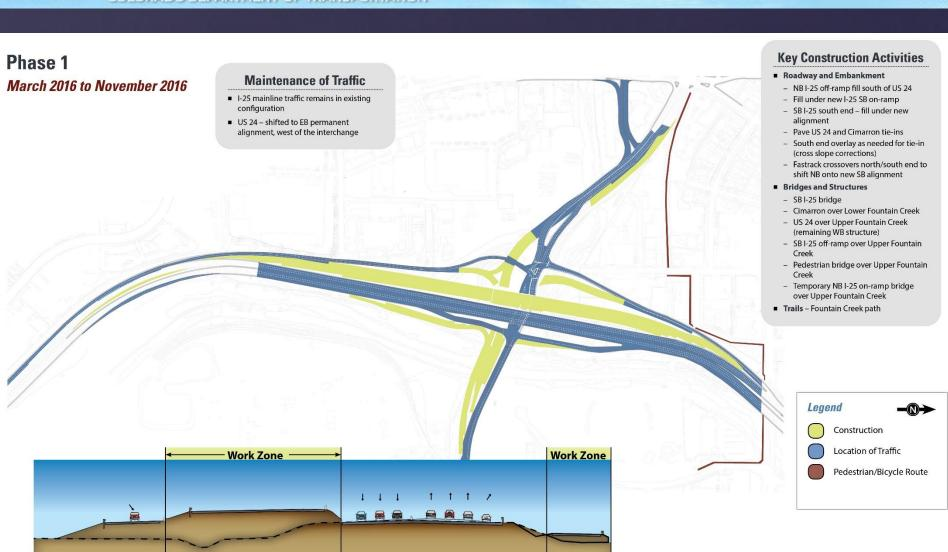
COLORADO DEPARTMENT OF TRANSPORTATION

#### **Key Construction Activities** Phase 0 ■ Utilities - construct 3000 feet of electric June 2015 to March 2016 Maintenance of Traffic duct bank plus multiple water, gas, and fiber optic lines There are no impacts to the traveling public in Phase 0. ■ Drainage – install 60-inch storm sewer line, directionally jack and bore under I-25 ■ I-25 remains in existing configuration with with no traffic impacts no reduction in lane widths or shoulders ■ Roadway and Embankment ■ US 24 remains in existing configuration - SB I-25 off-ramp embankment, cut and with no reduction in lane widths or shoulders - SB I-25 on-ramp embankment, fill - I-25 SB - off- and on-ramp; install walls and paving - ARE 4a - 8th Street quadrant intersection - embankment and - US 24 - build off line pavement ■ Bridges and Structures - Temporary SB I-25 off-ramp over Upper Fountain Creek - EB US 24 bridge over Upper Fountain - Pedestrian bridge over Monument Creek Bear Creek Concrete Box Culvert extension Legend Construction Location of Traffic **Work Zone** Pedestrian/Bicycle Route Embankment

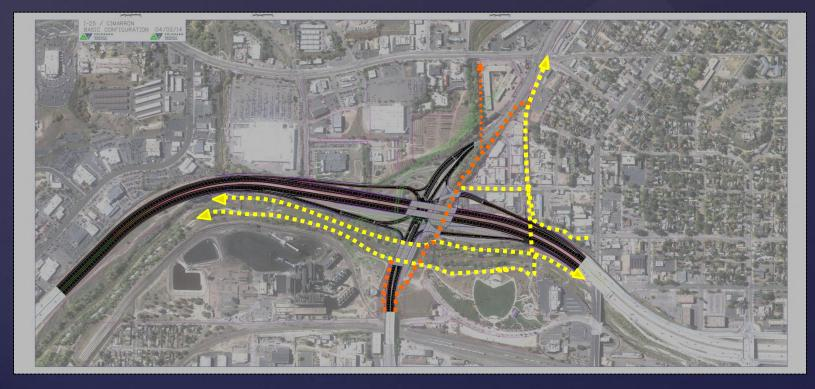
Phase 0 Typical Section of I-25 South of Upper Fountain Creek

COLORADO DEPARTMENT OF TRANSPORTATION

Phase 1 Typical Section of I-25 South of Upper Fountain Creek



## Trail Network



- Connectivity
- Improve Safety
- Compatibility with Trails Master Plan
- Enhance Experience for Trail User



### America the Beautiful Park Compatibility

Alignment for Future Pedestrian Bridge Connection to the Park

Reset Existing Pedestrian Bridge over Fountain Creek

Connections from Cimarron Street to Park & Trail

Creekside Improvements

America the Beautiful Park





## Executive Oversight Committee

- Karen Rowe CDOT Region 2 Director
- Randy Jenson FHWA
- Steve Cox and Travis Easton City of Colorado Springs
- Sallie Clark El Paso County
- Richard Zamora CDOT Headquarters



## Project Management Team

- Doug Lollar CDOT Program Engineer
- Dave Watt CDOT Resident Engineer
- Lesley Mace CDOT Project Manager
- Nabil Haddad CDO Innovative Contracting
- Rob MacDonald PPACG
- Dahir Egal, George Jones FHWA
- Kathleen Krager City of Colorado Springs
- Andre Brackin El Paso County
- Mark Scholfield Consultant PM (Wilson)
- Dave Poling Corridor Manager (PB)
- Scott Asher Design Development Manager (Wilson)
- Lisa Streisfeld, Robert Frie CDOT Environmental
- · Lisa Bachman Public Involvement
- Kevin Shanks Aesthetics/Landscaping



## Working Team Stakeholders (WTS)

- CDOT Resident Engineer Dave Watt
- · CDOT Project Manager Lesley Mace
- · Downtown Partnership, Mayor's Downtown Leadership Team Susan Edmondson
- City of CS City Council Keith King
- · City Economic Vitality Bob Cope
- Southwest Downtown URA Jim Rees
- Business Gary Bradley
- · Fountain Creek Watershed, Flood Control & Greenway District Larry Small
- Greenway Fund David Lord
- Organization of Westside Neighbors (OWN) Welling Clark
- Old Colorado City Associates (OCCA) Dave Van Ness
- · CDOT Commissioner Les Gruen
- · Pikes Peak Area Council of Government Craig Casper



### Aesthetics/Landscaping/Trails Technical Team

- Allen Beauchamp, Al Brody, Dave Van DerWege Bicycle Community
- Tasha Brackin El Paso County Parks
- Victoria Chavez, Jennifer Irvine El Paso County Traffic
- Stuart Coppedge RTA Architects
- Brett Iverson Colorado Springs Police Dept. Homeless Outreach Team
- Bill Koener Trails and Open Space Coalition
- Chris Lieber, Connie Perry City of Colorado Springs Parks, Recreation and Cultural Services
- Dave Munger Council of Neighbors and Organizations
- Elena Nunez Colorado Springs Utilities
- Jim Rees City of Colorado Springs Urban Renewal Authority
- Brian Risley CRP Architects
- Nolan Schriner Land Planner / Architect
- Jon Severson Urban Single Track Project
- Larry Small Fountain Creek Watershed Flood Control & Greenway District





## Questions/Discussion

