Community Plan Program Update

February 2, 2023 Daniel Besinaiz, Senior Planner, & Team



1

Agenda

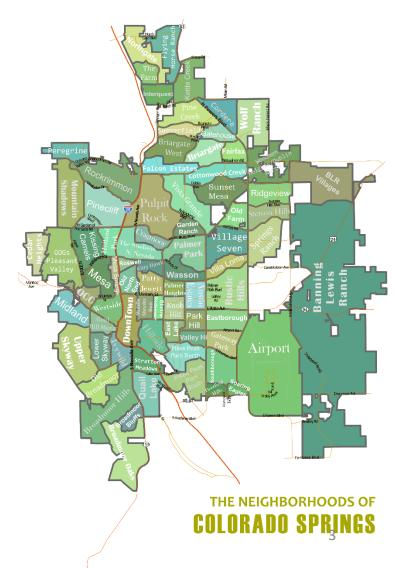


- Community Planning Program Overview
 - Context and Purpose
- Southeast Strong Community Plan
 - Approach and Status
- Greater Westside Community Plan
 - Introduction to MIG Team
 - Approach and Status









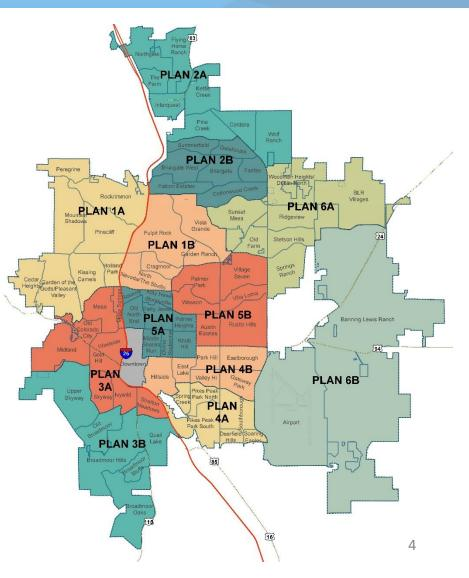
- PlanCOS recommended 6 key initiatives for implementation:
 - Update Zoning & Subdivision Code (RetoolCOS)
 - Intermodal Transportation Plan (ConnectCOS)
 - Attainable Housing Plan (HomeCOS)
 - Smart Cities Initiative (SmartCOS)
 - Annexation Plan Update (AnnexCOS)
 - Community Planning Program



Community Planning Areas & Purpose



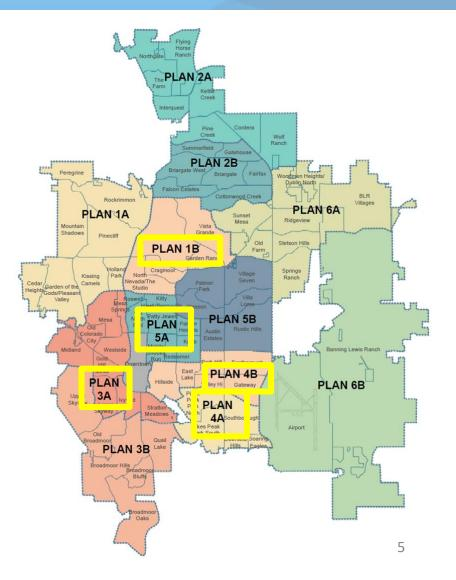
- 12 total planning areas; each generally encompassing ½ of a Council district, including about 5-10 PlanCOS neighborhoods.
- Apply larger visions in PlanCOS in a manner which addresses the unique characteristics and needs of different areas within the Plan's boundary.
- Serve as a guide for evaluating private development applications and informing City initiatives and priorities.



Current and Potential Priority Areas



- Focus on primarily developed neighborhoods with planning needs
 - Lack of active or recently updated master plans
 - Neighborhood needs
 - Planning issues and concerns
- First two areas are 4A (Southeast) and 3A (Greater Westside)
- Third area not yet determined



Consultant Relationship



- MIG is our on-call community plan consultant
 - Chosen through a competitive process
 - National and State expertise and experience
 - Primary resource for Greater Westside Plan including associated health assessment
 - Also assisting with branding, and consistent process and format for all plans
 - May assist in final stakeholder process for Southeast Strong





Overall Program Schedule



- Southeast Strong Plan expected to be presented for adoption around third quarter of 2023
- Greater Westside Plan expected to be presented for adoption around fourth quarter of 2023
- Each plan takes about 18 months
- No more than 2 plans underway at any one time
- Contingent on available staff and funding resources



8

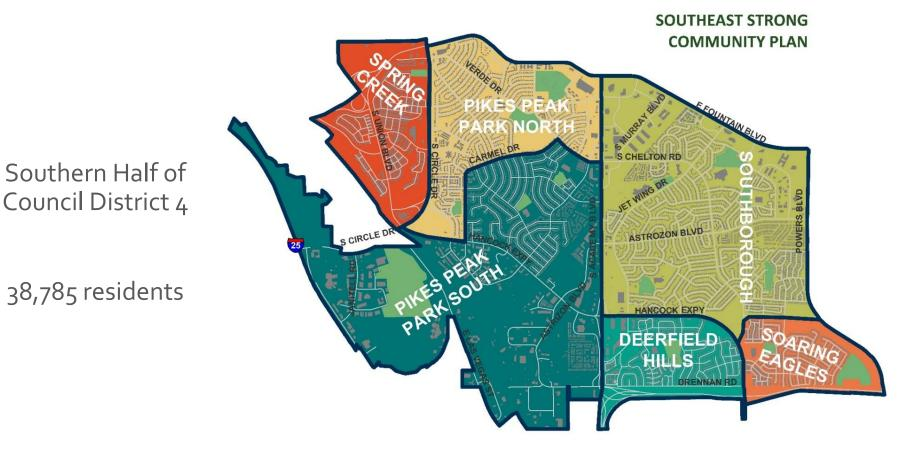
Southeast Strong Community



<section-header></section-header>	Yolanda Avila (City Council)	Laura Nelson (Apartment Assoc.)	Janet Brugger (Black Chamber of Commerce)	Joe Aldaz (Hispanic Chamber of Commerce)
	Dr. Wendy Birhanzel (Harrison District 2)	Shawn Gullixson (Vectra Bank)	Joyce Salazar (RISE Coalition)	Darsey Nicklassen (Places Management)
	Rick Hoover (CONO)	Marla Luckey (EPCO Health)	Matt Craddock (Craddock Commercial)	Susan Davies (TOSC)
	Jamie Phahl (EPCO Health)	Pastor Ben Anderson (Solid Rock CDC)	Pam Shockley- Zalabak (CommuniCon, Inc.)	Col Jennifer Fitch (Peterson AFB)
		Ramirez ent Rep)		na Ollie lent Rep) 9

Southeast Strong Planning Area





10



Area Profile

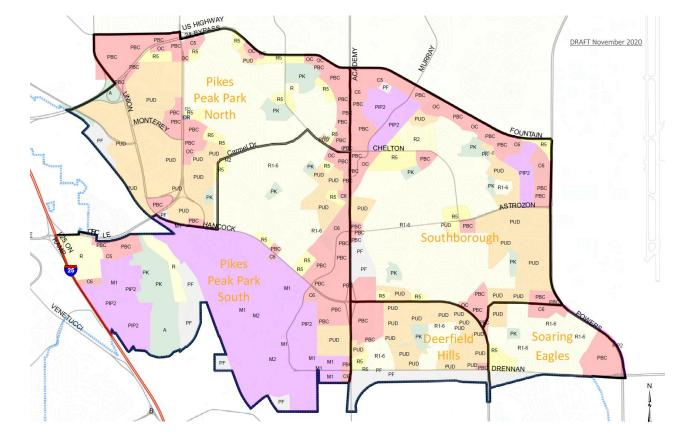
Plan Area – 4835 ac. Vacant Land – 403 ac.

White alone – 18,202 Hispanic – 14,643 Black alone – 5,341

Housing units – 13,873 Owned housing – 6,382 Rented housing – 5,840

Zoning

Residential – 55% Commercial – 18% Industrial – 18% Parks – 3%





Meetings and Outreach (mostly during COVID-19 Pandemic)

- Steering Committee Meetings
- "Survey of Surveys"
- Southeast Fall Festival
- Harvest Festival









Sources

- Southeast Strong Health Assessment
- Air Pollution in Southeast Report
- Urban Heat Island and Green Space in the Southeast Report
- Urban Heat Island in the Southeast Report
- 2021 South Academy Blvd Corridor Progress and Measures Report



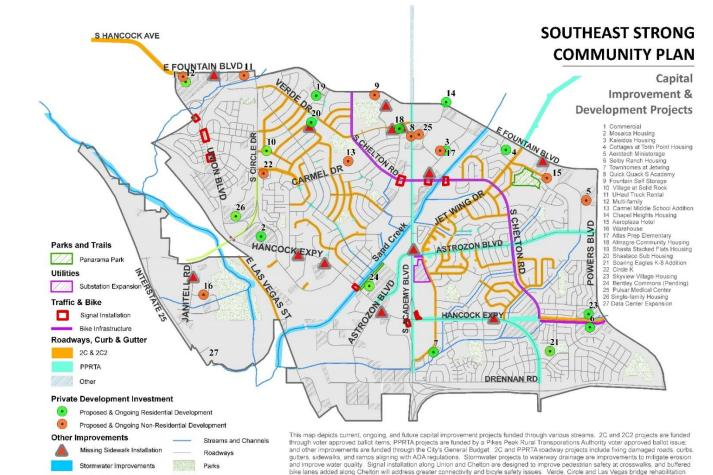
Aerial image of Spring Creek neighborhood with surface temperature overlay.

Southeast Strong CP Inventory Maps

Bridge Rehabilitation

Vacant Land





and/or replacement projects are additional infrastructure improvements in the areas. Last Updated October 2021

Alignment with Other Agencies

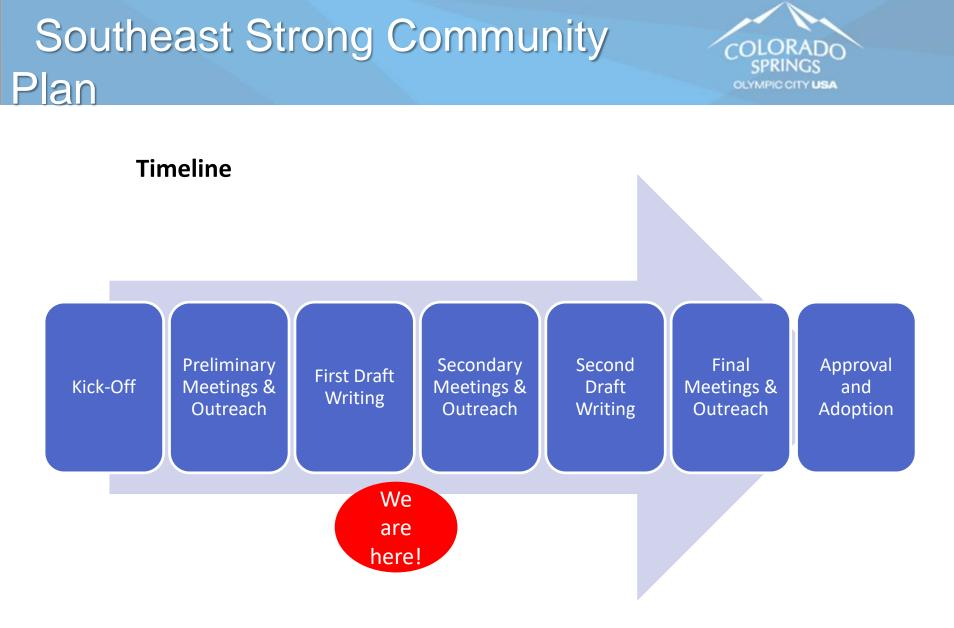




- Reflect and Celebrate our Diverse Culture
- Live Better, Live Longer
- Upgrade How We Move
- Create Special Places and Community Hubs
- Grow and Support Our Businesses and Entrepreneurs
- Support our Safety









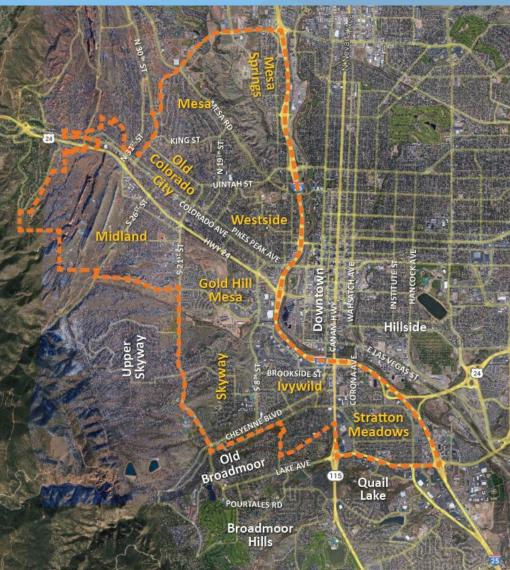
Community Plan

- Benefit from looking at multiple neighborhoods and the shared destinations between them
- Include multiple inter-related topics:
 - Future land use
 - Built form and character
 - Multimodal mobility
 - Parks and open space
 - Amenities and services
 - Placemaking and programming
- Explore trade-offs and set priorities
- Establish an implementation strategy



The 3A Area

- 9 neighborhoods
- Primarily residential
- Wraps Downtown
- Large parks & open spaces
- Numerous destinations:
 - Red Rock Canyon
 - Old Colorado City
 - Bear Creek Park
 - Ivywild



Parks – 14%



W Fillmore St **Area Profile** Plan Area – 7,741 ac. Greater Westside SPRINGS Vacant Land – 505 ac. **Community Plan** MESA White alone – 29,900 COLORADO Hispanic – 5,947 Uintah St Black alone – 1,394 WESTSIDE MIDLAND Housing units – 20,213 Lower Gold Camp Rd GOLD Owned housing -9,462FILEE W Rio Grande Rented housing -9,916Zoning SKYWAY IVYWILD Residential – 62% E Cheyenne Rd Commercial – 16% MEADOWS Industrial – 5%



The City – Roles & Responsibilities



- Have institutional knowledge around PlanCOS and other previous efforts
- Ensure all residents and businesses in the area have opportunities to participate and provide input and feedback
- Help focus and bring context to the big picture
- Have resources to help engage other departments and agencies
- Also share a common goal to make 3A a great place to live, work, and play!



The Planning Team – Our Roles & Responsibilities M I C

- Guide the process so that we can cover all key topics
- Bring perspectives from other communities and plan processes
- Engage key stakeholders and the broader community
- **Conduct technical analyses** to pair with community input
- Develop recommendations and implementation strategies
- Listen carefully to community feedback and input and incorporate it into the final plan



Neighborhood Network Board - Roles



- Provide advice and guidance on the planning process
- **Provide input and feedback** on draft products
- Serve as an ambassador for the Plan
- Summarize input and feedback from others
- Contribute to at least one formal outreach event
- **Distribute information** through your community/organization
- Provide feedback, guidance and support during the adoption and implementation of the Community Area Plan






Neighborhood Network Board	Jo Lucey Ivywild	Steven St. James Ivywild	Courtney Benson Midland	Andrew Hoskins Mesa Springs
	Cathy Verdier OCC	Mark Tatro Mesa Springs	Eugene Beal Mesa Springs	Monica Hobbs Westside
	Justin Trudeau Westside	Judy Beerbaum Mesa	Lonnie Miera Stratton Meadows	Valerie Yellum Lower Skyway
		John Olsen Gold Hill Mesa	Amanda Lee Stratton Meadows	



Existing Conditions

- Relevant Plans
- History
- Zoning & Land Use
- Connectivity & Transit
- Infrastructure & Projects
- Neighborhood Profiles
- Available Online











Small Group/ Stakeholder

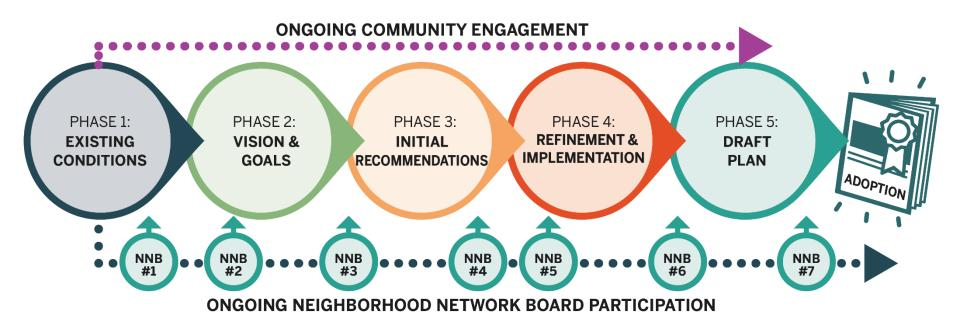
Community-Wide

Broadcast Notifications

- Focus Groups
- Neighborhood
 Network Board
- City Council/Planning Commission Workshops and Updates

- 3 Community Meetings
- 2-3 Online Surveys
- Additional meetings or pop-ups
- Social media, e-mail, NextDoor and web announcements for meetings, engagement tools, and educational posts







Questions, comments, input?

Contact Info:

Project Manager – Daniel Besinaiz Senior Planner (719)385-2227 daniel.besinaiz@coloradosprings.gov

