SERVICE PLAN FOR

FREESTYLE METROPOLITAN DISTRICT NOS. 1-4

IN THE CITY OF COLORADO SPRINGS, COLORADO

Prepared

by

SPENCER FANE LLP 1700 LINCOLN STREET, SUITE 2000 DENVER, COLORADO 80203

July 27, 2021

TABLE OF CONTENTS

I.	INTRODUCTION1A.Purpose and Intent.B.Need for the DistrictsC.Objective of the City Regarding Districts Service Plan.1
II.	DEFINITIONS2
III.	BOUNDARIES
IV.	PROPOSED LAND USE/POPULATION PROJECTIONS/ASSESSED VALUATION. 4
V.	DESCRIPTION OF PROPOSED POWERS, IMPROVEMENTS AND SERVICES
VI.	FINANCIAL PLAN
	B. Maximum Voted Interest Rate and Maximum Underwriting Discount
	C. No-Default Provisions
	D. Eligible Bondholders
	 E. Maximum Debt Mill Levy
	F. Maximum Debt Mill Levy Imposition Term
	H. Debt Instrument Disclosure Requirement
	I. Security for Debt
	J. Maximum Operating Mill Levy

	K.	Developer Financial Assurances	12
VII.		JAL REPORT General Reporting of Significant Events	13
VIII.	DISSO	DLUTION	14
IX.	DISCI	LOSURE TO PURCHASERS	14
X.	CONC	LUSION	14

LIST OF EXHIBITS

EXHIBIT A	Legal Descriptions
EXHIBIT B	Colorado Springs Vicinity Map
EXHIBIT C-1	Initial District Boundary Map
EXHIBIT C-2	Inclusion Area Boundary Map
EXHIBIT D	Description of Permitted Services to be Provided by the Districts
EXHIBIT E	Form of Disclosure to Purchasers of Property within the Districts

I. <u>INTRODUCTION</u>

A. <u>Purpose and Intent</u>

The Districts are independent units of local government, separate and distinct from the City, and, except as may otherwise be provided for by State or local law or this Service Plan, their activities are subject to review by the City only insofar as they may deviate in a material matter from the requirements of the Service Plan. It is intended that the Districts will provide a part or all of the Public Improvements for the use and benefit of all anticipated inhabitants and taxpayers of the Districts. The primary purpose of the Districts will be to finance the construction of these Public Improvements.

The Districts are not being created to provide ongoing operations and maintenance services other than those specifically set forth in Exhibit D to this Service Plan.

B. <u>Need for the Districts</u>

There are currently no other governmental entities, including the City, located in the immediate vicinity of the Districts that consider it desirable, feasible or practical to undertake the planning, design, acquisition, construction installation, relocation, redevelopment, and financing of the Public Improvements needed for the Project. Formation of the Districts is, therefore, necessary in order for the Public Improvements required for the Project to be provided in the most economic manner possible.

C. Objective of the City Regarding District Service Plan

The City's objective in approving the Service Plan for the Districts is to authorize the Districts to provide for the planning, design, acquisition, construction, installation, relocation, and redevelopment of the Public Improvements from the proceeds of Debt to be issued by the Districts. All Debt is expected to be repaid by taxes imposed and collected for no longer than the Maximum Debt Mill Levy Imposition Term for residential properties and at a tax mill levy no higher than the Maximum Debt Mill Levy for commercial and residential properties, and/or repaid by Fees, as long as such Fees are not imposed upon or collected from Taxable Property owned or occupied by an End User for the purpose of creating a capital cost payment obligation as further described in Section V.A.11. Debt which is issued within these parameters and, as further described in the Financial Plan, will insulate property owners from excessive tax burdens to support the servicing of the Debt and will result in a timely and reasonable discharge of the Debt.

This Service Plan is intended to establish a limited purpose for the Districts and explicit financial constraints that are not to be violated under any circumstances. The primary purpose is to provide for the Public Improvements associated with development and regional needs. Operational activities are allowed, but only as specified in Exhibit D to this Service Plan.

It is the intent of the Districts to dissolve upon payment or defeasance of all Debt incurred or upon a court determination that adequate provision has been made for the payment of all Debt, and if any District has authorized operating functions under an intergovernmental agreement (IGA) with the City, to retain only the power necessary to impose and collect taxes or Fees to pay for these costs.

The Districts shall be authorized to finance the Public Improvements that can be funded from Debt to be repaid from tax revenue collected from a mill levy which shall not exceed the Maximum Debt Mill Levy in any District and which shall not exceed the Maximum Debt Mill Levy Imposition Term in Residential Districts. It is the intent of this Service Plan to assure to the extent possible that no property in any District bears an economic burden that is greater than that associated with the Maximum Debt Mill Levy in amount, and that no property in a Residential District bears an economic burden that is greater than that associated with the Maximum Debt Mill Levy Imposition Term in duration even under bankruptcy or other unusual situations. Generally, the costs of Public Improvements that cannot be funded within these parameters are not costs to be paid by the Districts.

II. <u>DEFINITIONS</u>

In this Service Plan, the following terms shall have the meanings indicated below, unless the context hereof clearly requires otherwise:

<u>Approved Development Plan</u>: a Master Plan and other more detailed land use approvals established by the City for identifying, among other things, Public Improvements necessary for facilitating the development of property within the Service Area as approved by the City pursuant to the City Code and as amended pursuant to the City Code from time to time.

<u>Board</u>: the board of directors of one District or the boards of directors of all Districts, in the aggregate.

<u>Bond</u>, <u>Bonds or Debt</u>: bonds or other obligations for the payment of which any District has promised to impose an ad valorem property tax mill levy.

<u>City</u>: the City of Colorado Springs, Colorado.

<u>City Code</u>: the City Code of the City of Colorado Springs, Colorado.

<u>City Council</u>: the City Council of the City of Colorado Springs, Colorado.

<u>Commercial District</u>: District No. 1, containing property classified for assessment as nonresidential.

<u>Debt</u>: any bond, note debenture, contract or other multiple-year financial obligation of a District which is payable in whole or in part from, or which constitutes a lien or encumbrance on the proceeds of ad valorem property tax imposed by a District.

<u>Debt to Actual Market Value Ratio</u>: the ratio derived by dividing the then-outstanding principal amount of all Debt of a District by the actual market valuation of the taxable property of such District, as such actual market valuation is certified from time to time by the appropriate county assessor.

District No. 1: the Freestyle Metropolitan District No. 1.

District No. 2: the Freestyle Metropolitan District No. 2.

District No. 3: the Freestyle Metropolitan District No. 3.

District No. 4: the Freestyle Metropolitan District No. 4.

<u>District or Districts</u>: any one or all of the District Nos. 1 - 4.

<u>End User</u>: means any owner, or tenant of any owner, of any taxable improvement within the District, who is intended to become burdened by the imposition of ad valorem property taxes subject to the Maximum Debt Mill Levy. By way of illustration, a resident homeowner, renter, commercial property owner, or commercial tenant is an End User. The business entity that constructs homes or commercial structures is not an End User.

External Financial Advisor: a consultant that: (1) advises Colorado governmental entities on matters relating to the issuance of securities by Colorado governmental entities, including matters such as the pricing, sales and marketing of such securities and the procuring of bond ratings, credit enhancement and insurance in respect of such securities; (2) shall be an underwriter, investment banker, or individual listed as a public finance advisor in the Bond Buyer's Municipal Market Place; and (3) is not an officer of the District.

<u>Fees</u>: means any fee imposed by the Districts for services, programs or facilities provided by the Districts, as described in Section V.A.11. below.

<u>Financial Plan</u>: the Financial Plan described in Section VI which describes (a) how the Public Improvements are to be financed; (b) how the Debt is expected to be incurred; and (c) the estimated operating revenue derived from property taxes for the first budget year.

<u>Inclusion Area Boundaries</u>: the boundaries of the area described in the Inclusion Area Boundary Map.

<u>Inclusion Area Boundary Map</u>: the map attached hereto as Exhibit C-2, describing the property proposed for inclusion within one, but not any more than one, of the boundaries of the Districts.

<u>Initial District Boundaries</u>: the boundaries of the area described in the Initial District Boundary Map.

<u>Initial District Boundary Map</u>: the map attached hereto as Exhibit C-1, describing the District's initial boundaries.

<u>Maximum Debt Mill Levy</u>: the maximum mill levy each District is permitted to impose for payment of Debt as set forth in Section VI.E below.

<u>Maximum Debt Mill Levy Imposition Term</u>: the maximum term for imposition of a Debt Service mill levy in a Residential District as set forth in Section VI.F below.

<u>Maximum Operating Mill Levy</u>: the maximum mill levy each District is permitted to impose for payment of operating and maintenance expenses as set forth in Section VI.J below.

Project: the development or property commonly referred to as Freestyle.

<u>Public Improvements</u>: a part or all of the improvements authorized to be planned, designed, acquired, constructed, installed, relocated, redeveloped and financed as generally described in the Special District Act, except as specifically limited in Section V below to serve the future taxpayers and inhabitants of the Service Area as determined by the Board of one or more of the Districts.

<u>Residential Districts</u>: District Nos. 2 - 4, inclusive, containing property classified for assessment as residential.

<u>Service Area</u>: the property within the Initial District Boundary Map and the Inclusion Area Boundary Map.

Service Plan: the service plan for the Districts approved by City Council.

<u>Service Plan Amendment</u>: an amendment to the Service Plan approved by City Council in accordance with the City's ordinance and the applicable State law.

Special District Act: Section 32-1-101, et seq., of the Colorado Revised Statutes, as amended from time to time.

State: the State of Colorado.

III. <u>BOUNDARIES</u>

The area of the Initial District Boundaries includes approximately 509 acres and the total area proposed to be included in the Inclusion Area Boundaries is approximately 345 acres. A legal description of the Initial District Boundaries is attached hereto as Exhibit A. A map of the Initial District Boundaries is attached hereto as Exhibit C-1 and a map of the Inclusion Area Boundaries is attached as Exhibit C-2. A vicinity map is attached hereto as Exhibit B. It is anticipated that the Districts' Boundaries may change from time to time as it undergoes inclusions and exclusions pursuant to Section 32-1-401, <u>et seq</u>., C.R.S., and Section 32-1-501, <u>et seq</u>., C.R.S., subject to the limitations set forth in Article V below. Further, in order to accommodate the needs of development phasing and other contingencies, the boundaries of the Districts may be adjusted via the inclusion and exclusion of property within the Service Area in accordance with the applicable provisions of the Special District Act.

IV. <u>PROPOSED LAND USE/POPULATION PROJECTIONS/ASSESSED</u> <u>VALUATION</u>

The Service Area consists of approximately 854 acres of residential and commercial land. The current assessed valuation of the Service Area is \$0.00 for purposes of this Service Plan and, at build out, is expected to be sufficient to reasonably discharge the Debt under the Financial Plan. Approval of this Service Plan by the City does not imply approval of the development of a specific area within the Districts nor does it imply approval of the number of residential units or the total site/floor area of commercial or industrial buildings identified in this Service Plan or any of the exhibits attached thereto, unless the same is contained within an Approved Development Plan.

V. DESCRIPTION OF PROPOSED POWERS, IMPROVEMENTS AND SERVICES

A. <u>Powers of the Districts and Service Plan Amendment</u>

The Districts shall have the power and authority to provide the Public Improvements and related operation and maintenance services within and without the boundaries of the Districts as such power and authority is described in the Special District Act, and other applicable statutes, common law and the Constitution, subject to the limitations set forth herein.

1. Operations and Maintenance Limitation. The purpose of the Districts is to plan for, design, acquire, construct, install, relocate, redevelop, and finance the Public Improvements. The Districts shall dedicate the Public Improvements to the City or other appropriate jurisdiction or owners association in a manner consistent with the Approved Development Plan and other rules and regulations of the City and applicable provisions of the City Code. The Districts shall not be authorized to operate and maintain any part or all of the Public Improvements after such dedication, including park and recreation improvements, unless the provision of such ongoing operation and maintenance is specifically identified in Exhibit D attached hereto. In the City's sole discretion, an IGA between the City and the Districts may be required in order to better describe the conditions under which these permitted services will be provided by the District. If the Districts are authorized to operate and maintain certain park and recreation improvements set forth in Exhibit D, any fee imposed by the Districts for access to such park and recreation improvements shall not result in non-District residents paying a user fee that is greater than, or otherwise disproportionate to, similar Fees and taxes paid by residents of the Districts. However, the Districts shall be entitled to impose an administrative fee as necessary to cover additional expenses associated with non-District residents to ensure that such costs are not the responsibility of the Districts' residents. All such Fees shall be based upon the determination of the District imposing such fee that such fee does not exceed a reasonable annual market fee for users of such facilities. Notwithstanding the foregoing, all parks and trails shall be open to the general public including non-District residents free of charge.

2. <u>City Charter Limitations</u>. In accordance with Article 7-100 of the City Charter, the Districts shall not issue any Debt instrument for any purpose other than construction of capital improvements with a public purpose necessary for development.

As further set forth in Article 7-100 of the City Charter, the total Debt of any proposed District shall not exceed 10 percent of the total assessed valuation of the taxable property within the District unless approved by at least a two-thirds vote of the entire City Council.

3. <u>Use of Bond Proceeds and Other Revenue of the District Limitation</u>. Proceeds from the sale of debt instruments and other revenue of the Districts may not be used to pay landowners within the Districts for any real property required to be dedicated for public use by

annexation agreements or land use codes. Examples of ineligible reimbursements include, but are not limited to: the acquisition of rights of way, easements, water rights, land for prudent line drainage, parkland, or open space, unless consent from the City Council is given. Proceeds from the sale of debt instruments and other revenue of the Districts also may not be used to pay for the construction of any utility infrastructure except for those categories of utility infrastructure covered by utility tariffs, rules, and regulations. Additionally, if the landowner/developer constructs the public infrastructure and conveys it to a District in return for a reimbursement obligation from such District, prior to making such reimbursement for such amounts, such District must receive the report of an independent engineer or accountant confirming that the amount of the reimbursement is reasonable.

4. <u>Recovery Agreement Limitation</u>. Should the Districts construct infrastructure subject to a recovery agreement with the City or other entity, the Districts shall retain all benefits under the recovery agreement. Any subsequent reimbursement for public improvements installed or financed by the Districts will remain the property of the Districts to be applied toward repayment of their Debt, if any. Any reimbursement revenue not necessary to repay the District Debt may be utilized by the Districts to construct additional public improvements permitted under the approved Service Plan.

5. <u>Construction Standards Limitation</u>. The Districts will ensure that the Public Improvements are designed and constructed in accordance with the standards and specifications of the City and of other governmental entities having proper jurisdiction. The Districts will obtain the City's approval of civil engineering plans and will obtain applicable permits for construction and installation of Public Improvements prior to performing such work.

6. <u>Privately Placed Debt Limitation</u>. Prior to the issuance of any privately placed Debt for capital related costs, the District issuing debt shall obtain the certification of an External Financial Advisor substantially as follows:

We are [I am] an External Financial Advisor within the meaning of the Districts' Service Plan.

We [I] certify that (1) the net effective interest rate (calculated as defined in Section 32-1-103(12), C.R.S.) to be borne by [insert the designation of the Debt] does not exceed a reasonable current [tax-exempt] [taxable] interest rate, using criteria deemed appropriate by us [me] and based upon our [my] analysis of comparable high yield securities; and (2) the structure of [insert designation of the Debt], including maturities and early redemption provisions, is reasonable considering the financial circumstances of the District.

7. <u>Inclusion Limitation</u>. The Districts shall not include within any of their boundaries any property outside the Service Area without the prior written consent of the City Council.

8. <u>Overlap Limitation</u>. The boundaries of the Districts shall not overlap unless the aggregate mill levy for payment of Debt of the overlapping Districts will not at any time exceed

the Maximum Debt Mill Levy of the Districts. The Districts shall not consent to the organization of any other district organized under the Special District Act within the Service Area which will overlap the boundaries of the Districts unless the aggregate mill levy for payment of Debt of such proposed districts will not at any time exceed the Maximum Debt Mill Levy of the Districts.

9. <u>Initial Debt Limitation</u>. On or before the date on which there is an Approved Development Plan, the Districts shall not (a) issue any Debt, (b) impose a mill levy for the payment of Debt by direct imposition or by transfer of funds from the operating fund to the Debt service funds, or (c) impose and collect any Fees used for the purpose of repayment of Debt.

10. <u>Total Debt Issuance Limitation</u>. The issuance of all bonds or other debt instruments of the Districts shall be subject to the approval of the City Council. City Council's review of the bonds or other debt instruments of the Districts shall be conducted to ensure compliance with the Service Plan and all applicable laws. The Districts shall not issue Debt in an aggregate principal amount in excess of \$185,000,000, provided that the foregoing shall not include the principal amount of Debt issued for the purpose of refunding or refinancing lawfully issued Debt.

11. <u>Fee Limitation</u>. The Districts may impose and collect Fees as a source of revenue for repayment of debt, capital costs, and/or for operations and maintenance. No Fee related to the funding of costs of a capital nature shall be authorized to be imposed upon or collected from Taxable Property owned or occupied by an End User which has the effect, intentional or otherwise, of creating a capital cost payment obligation in any year on any Taxable Property owned or occupied by an End User. Notwithstanding any of the foregoing, the restrictions in this definition shall not apply to any Fee imposed upon or collected from Taxable Property for the purpose of funding operation and maintenance costs of the Districts.

12. <u>Monies from Other Governmental Sources</u>. The Districts shall not apply for or accept Conservation Trust Funds, Great Outdoors Colorado Funds, or other funds available from or through governmental or nonprofit entities that the City is eligible to apply for, except pursuant to an intergovernmental agreement with the City. This Section shall not apply to specific ownership taxes which shall be distributed to and a revenue source for the Districts without any limitation.

13. <u>Consolidation Limitation</u>. The Districts shall not file a request with any court to consolidate with another Title 32 district without the prior written consent of the City.

14. <u>Bankruptcy Limitation</u>. All of the limitations contained in this Service Plan, including, but not limited to, those pertaining to the Maximum Debt Mill Levy and the Maximum Debt Mill Levy Imposition Term have been established under the authority of the City to approve a Service Plan with conditions pursuant to Section 32-1-204.5, C.R.S. It is expressly intended that such limitations:

(a) Shall not be subject to set-aside for any reason or by any court of competent jurisdiction, absent a Service Plan Amendment; and

(b) Are, together with all other requirements of Colorado law, included in the "political or governmental powers" reserved to the State under the U.S. Bankruptcy Code (11

U.S.C.) Section 903, and are also included in the "regulatory or electoral approval necessary under applicable nonbankruptcy law" as required for confirmation of a Chapter 9 Bankruptcy Plan under Bankruptcy Code Section 943(b)(6).

Any Debt, issued with a pledge or which results in a pledge, that exceeds the Maximum Debt Mill Levy or, for Residential Districts, the Maximum Debt Mill Levy Imposition Term, shall be deemed a material departure from this Service Plan pursuant to Section 32-1-207, C.R.S. and the City shall be entitled to all remedies available under State and local law to enjoin such actions of the Districts.

15. Service Plan Amendment Requirement. This Service Plan has been designed with sufficient flexibility to enable the Districts to provide required services and facilities under evolving circumstances without the need for numerous amendments. The cost estimates and Financing Plan are sufficiently flexible to enable the Districts to provide necessary services and facilities without the need to amend this Service Plan as development plans change. Modification of the general types of services and facilities, and changes in proposed configurations, locations, or dimensions of various facilities and improvements shall be permitted to accommodate development needs consistent with then-current Approved Development Plans for the property. Actions of the Districts which violate the limitations set forth in V.A.1-12 above or in VI.B-F. shall be deemed to be material departures from this Service Plan and the City shall be entitled to all remedies available under State and local law to enjoin such actions of the Districts.

16. <u>Eminent Domain Powers Limitation</u>. Currently, the Districts do not expect to use the power of eminent domain. The Districts shall not exercise the power of eminent domain except upon the prior written consent of the City.

17. <u>Concealed Carry Prohibition</u>. The Districts shall not adopt or enact an ordinance, resolution, rule, or other regulation that prohibits or restricts an authorized permittee from carrying a concealed handgun in a building or specific area under the direct control or management of the Districts as provided in C.R.S. § 18-12-214.

B. <u>Preliminary Engineering Survey</u>

The Districts shall have authority to provide for the planning, design, acquisition, construction, installation, relocation, redevelopment, maintenance, and financing of the Public Improvements within and without the boundaries of the Districts, to be more specifically defined in an Approved Development Plan. An estimate of the costs of the Public Improvements which may be planned for, designed, acquired, constructed, installed, relocated, redeveloped, maintained or financed was prepared based upon a preliminary engineering survey for the property in the Service Area and is approximately \$162,000,000. The estimate of costs of the Public Improvements is the total amount of costs for the Project and as such, will be allocated between the Districts as appropriate and as development occurs.

The Districts shall be permitted to allocate costs between such categories of the Public Improvements as deemed necessary in their discretion.

All of the Public Improvements described herein will be designed in such a way as to assure that the Public Improvements standards will be compatible with those of the City and

shall be in accordance with the requirements of the Approved Development Plan. All descriptions of the Public Improvements to be constructed, and their related costs, are estimates only and are subject to modification as engineering, development plans, economics, the City's requirements, and construction scheduling may require. Upon approval of this Service Plan, the Districts will continue to develop and refine cost estimates contained herein and prepare for issuance of Debt. All cost estimates will be inflated to then-current dollars at the time of the issuance of Debt and construction. All construction cost estimates assume construction to applicable local, State or Federal requirements.

C. <u>Multiple District Structure.</u>

It is anticipated that the Districts, collectively, will undertake the financing and construction of the Public Improvements. The nature of the functions and services to be provided by each District shall be clarified in an IGA between and among the Districts. The maximum term of such IGA shall be forty (40) years from its effective date. All such agreements will be designed to help assure the orderly development of the Public Improvements and essential services in accordance with the requirements of this Service Plan. Implementation of such IGA is essential to the orderly implementation of this Service Plan. Accordingly, except as may be otherwise provided in such IGA, any determination of any one of the Board of Directors to set aside at the Agreement without the consent of all of the Board of Directors of the other Districts shall be a material modification of the Service Plan. Said IGA may be amended by mutual agreement of the Districts without the need to amend this Service Plan.

VI. <u>FINANCIAL PLAN</u>

A. <u>General</u>

The Districts shall be authorized to provide for the planning, design, acquisition, construction, installation, relocation and/or redevelopment of the Public Improvements from their revenue and by and through the proceeds of Debt to be issued by the Districts. The Financial Plan for the Districts shall be to issue such Debt as the Districts can reasonably pay from revenue derived from the Maximum Debt Mill Levy and other legally available revenue, within the Maximum Debt Mill Levy Term for Residential Districts. The total Debt that the Districts shall be permitted to issue shall not exceed the total Debt issuance limitation set forth in Section V.A.10 hereof, and shall be permitted to be issued on a schedule and in such year or years as the Districts determine shall meet the needs of the Financial Plan referenced above and phased to serve development as it occurs. All bonds and other Debt issued by the Districts may be payable from any and all legally available revenue of the Districts. The Districts will also rely upon various other revenue sources authorized by law. These will include the power to assess Fees, rates, tolls, penalties, or charges as provided in the Special District Act or other State statutes. No District will be allowed to impose a sales tax.

B. Maximum Voted Interest Rate and Maximum Underwriting Discount

The interest rate on any Debt is expected to be the market rate at the time the Debt is issued. The proposed maximum interest rate on any Debt is not expected to exceed 18%. The

proposed maximum underwriting discount will be 5%. Debt, when issued, will comply with all relevant requirements of this Service Plan, State law and Federal law as then applicable to the issuance of public securities.

C. <u>No-Default Provisions</u>

Debt issued by a District shall be structured so that failure to pay debt service when due shall not of itself constitute an event of default or result in the exercise of remedies. The foregoing shall not be construed to prohibit events of default and remedies for other occurrences including, without limitation, (1) failure to impose or collect the Maximum Debt Mill Levy or such portion thereof as may be pledged thereto, or to apply the same in accordance with the terms of the Debt, (2) failure to impose or collect other revenue sources lawfully pledged to the payment thereof or to apply the same in accordance with the terms of the Debt, (3) failure to abide by other covenants made in connection with such Debt, or (4) filing by a District as a debtor under any bankruptcy or other applicable insolvency laws. Notwithstanding the foregoing, Debt will not be structured with a remedy which requires the District to increase the Maximum Debt Mill Levy in any District or, in Residential Districts, the Maximum Debt Mill Levy Imposition Term.

D. <u>Eligible Bondholders</u>

All District bonds or other debt instrument, if not rated as investment grade, must be issued in minimum denominations of \$100,000 and sold only to either accredited investors as defined in rule 501 (a) promulgated under the Securities Act of 1933 or to the developer(s) of property within the Districts.

E. <u>Maximum Debt Mill Levy</u>

The Maximum Debt Mill Levy shall be the maximum mill levy a District is permitted to impose upon the taxable property of the District for payment of Debt, and shall be determined as follows:

follows:

1. For Residential Districts the Maximum Debt Mill Levy shall be calculated as

(a) The Maximum Debt Mill Levy shall be 30 mills; provided that if, on or after January 1, 2006, there are changes in the method of calculating assessed valuation or any constitutionally mandated tax credit, cut or abatement; the mill levy limitation applicable to such Debt may be increased or decreased to reflect such changes, such increases or decreases to be determined by the Board of the issuing District in good faith (such determination to be binding and final) so that to the extent possible, the actual tax revenue generated by the mill levy, as adjusted for changes occurring after January 1, 2006, are neither diminished nor enhanced as a result of such changes. For purposes of the foregoing, a change in the ratio of actual valuation shall be deemed to be a change in the method of calculating assessed valuation.

(b) At such time as the Debt to Actual Market Value Ratio within the District is equal to or less than three percent (3%), the Board may request City Council approval for the right to pledge such mill levy as is necessary to pay the Debt service on such Debt, without limitation of rate. At the time of such request, a majority of the members of the Board must consist

of homeowners owning property within the District. Once Debt has been determined to meet the above criterion, so that the District is entitled to pledge to its payment an unlimited ad valorem mill levy, such District may provide that such Debt shall remain secured by such unlimited mill levy, notwithstanding any subsequent change in such District's Debt to Actual Market Value Ratio.

2. For Commercial Districts the Maximum Debt Mill Levy shall be calculated as

follows:

(a) The Maximum Debt Mill Levy shall be 50 mills; provided that if, on or after January 1, 2006, there are changes in the method of calculating assessed valuation or any constitutionally mandated tax credit, cut or abatement; the mill levy limitation applicable to such Debt may be increased or decreased to reflect such changes, such increases or decreases to be determined by the Board of the issuing District in good faith (such determination to be binding and final) so that to the extent possible, the actual tax revenue generated by the mill levy, as adjusted for changes occurring after January 1, 2006, are neither diminished nor enhanced as a result of such changes. For purposes of the foregoing, a change in the ratio of actual valuation shall be deemed to be a change in the method of calculating assessed valuation.

To the extent that a District is composed of or subsequently organized into one or more subdistricts as permitted under Section 32-1-1101, C.R.S., the term "District" as used in this Section VI.E. shall be deemed to refer to the District and to each such subdistrict separately, so that each of the subdistricts shall be treated as a separate, independent district for purposes of the application of this Section VI.E.

F. <u>Maximum Debt Mill Levy Imposition Term</u>

Residential Districts shall not impose a Debt Service mill levy which exceeds 40 years after the year of the initial imposition of such Debt Service mill levy unless (1) a majority of the Board of Directors of the District imposing the mill levy are residents of such District, and (2) such Board has voted in favor of issuing Debt with a term which requires or contemplates the imposition of a Debt service mill levy for a longer period of time than the limitation contained herein. There shall be no Maximum Debt Mill Levy Imposition Term in Commercial Districts.

G. <u>Debt Repayment Sources</u>

Each District may impose a mill levy on taxable property within its boundaries as a primary source of revenue for repayment of debt service and for operations and maintenance. The Districts may also rely upon various other revenue sources authorized by law. At the Districts' discretion, these may include the power to assess Fees, rates, tolls, penalties, or charges as provided in Section 32-1-1001(l), C.R.S., as amended from time to time. In no event shall the debt service mill levy in any District exceed the Maximum Debt Mill Levy or, for a Residential District, the Maximum Debt Mill Levy Imposition Term.

H. <u>Debt Instrument Disclosure Requirement</u>

In the text of each Bond and any other instrument representing and constituting Debt, the District issuing debt shall set forth a statement in substantially the following form: By acceptance of this instrument, the owner of this Bond agrees and consents to all of the limitations in respect of the payment of the principal of and interest on this Bond contained herein, in the resolution of the District authorizing the issuance of this Bond and in the Service Plan for the District.

Similar language describing the limitations in respect of the payment of the principal of and interest on Debt set forth in this Service Plan shall be included in any document used for the offering of the Debt for sale to persons including, but not limited to, a developer of property within the boundaries of the District.

I. <u>Security for Debt</u>

No Debt or other financial obligation of any District will constitute a debt or obligation of the City in any manner. The faith and credit of the City will not be pledged for the repayment of any Debt or other financial obligation of any District. This will be clearly stated on all offering circulars, prospectuses, or disclosure statements associated with any securities issued by any District. The Districts shall not utilize the City of Colorado Springs' name in the name of the Districts.

J. <u>Maximum Operating Mill Levy</u>

In addition to the capital costs of the Public Improvements, the Districts will require operating funds for administration and to plan and cause the Public Improvements to be constructed and maintained. The first year's operating budget is estimated to be \$100,000, which is anticipated to be derived from property taxes and other revenue.

The Maximum Operating Mill Levy for the payment of the Districts' operating and maintenance expenses shall be 10 mills; provided that if, on or after January 1, 2006, there are changes in the method of calculating assessed valuation or any constitutionally mandated tax credit, cut or abatement; the mill levy limitation applicable to such operating and maintenance expenses may be increased or decreased to reflect such changes, such increases or decreases to be determined by the Board in good faith (such determination to be binding and final) so that to the extent possible, the actual tax revenue generated by the mill levy, as adjusted for changes occurring after January 1, 2006, are neither diminished nor enhanced as a result of such changes. For purposes of the foregoing, a change in the ratio of actual valuation shall be deemed to be a change in the method of calculating assessed valuation.

K. <u>Developer Financial Assurances</u>

The mere existence of the Districts will not be considered a substitute for financial assurances required under applicable City land use ordinances and regulations.

VII. <u>ANNUAL REPORT</u>

A. <u>General</u>

Each District shall be responsible for submitting an annual report to the Director of the City's Budget Department no later than August 1 of each year following the year in which the Order and Decree creating the District has been issued. The Districts may cooperate in the creation and submittal of the report, provided the presentation of information in the report clearly identifies the applicable information pertaining to each District.

B. <u>Reporting of Significant Events</u>

The annual report shall include information as to any of the following:

1. Boundary changes made or proposed to the District's boundary as of December 31 of the prior year.

2. Intergovernmental agreements with other governmental entities, either entered into or proposed as of December 31 of the prior year.

3. Copies of the District's rules and regulations, if any, as of December 31 of the prior year.

4. A summary of any litigation which involves the any District's Public Improvements as of December 31 of the prior year.

5. Status of the District's construction of the Public Improvements as of December 31 of the prior year.

6. A list of all facilities and improvements constructed by the District that have been dedicated to and accepted by the City as of December 31 of the prior year.

7. The assessed valuation of the District for the current year.

8. Current year budget including a description of the Public Improvements to be constructed in such year.

9. Audit of the District's financial statements, for the year ending December 31 of the previous year, prepared in accordance with generally accepted accounting principles or audit exemption, if applicable.

10. Notice of any uncured events of noncompliance by the District under any Debt instrument which continue beyond a 90-day period.

11. Any inability of the District to pay their obligations as they come due, in accordance with the terms of such obligations, which continue beyond a 90-day period.

12. Copies of any Certifications of an External Financial Advisor provided as required by the Privately Placed Debt Limitation provision.

VIII. **DISSOLUTION**

Upon an independent determination of the City Council that the purposes for which the Districts were created have been accomplished, the Districts agree to file petitions in the appropriate District Court for dissolution pursuant to the applicable State statutes. In no event shall a dissolution occur until the dissolving District has provided for the payment or discharge of all of its outstanding indebtedness and other financial obligations as required pursuant to State statutes.

IX. <u>DISCLOSURE TO PURCHASERS</u>

The Districts will use reasonable efforts to assure that all developers of the property located within the Districts provide written notice to all purchasers of property in the Districts regarding the Maximum Debt Mill Levy, as well as a general description of the Districts' authority to impose and collect rates, Fees, tolls and charges. The form of notice shall be substantially in the form of Exhibit E hereto; provided that such form may be modified by the Districts so long as a new form is submitted to the City prior to modification. Within 90 days of the Districts' formation, the Districts will record the approved Disclosure form with the El Paso County Clerk and Recorder against all property included in the Districts and provide a copy to the City Clerk's Office.

X. <u>CONCLUSION</u>

It is submitted that this Service Plan for the Districts, as required by Section 32-1-203(2), C.R.S., and Section 122-35 of the City Code, establishes that:

1. There is sufficient existing and projected need for organized service in the area to be serviced by the Districts;

2. The existing service in the area to be served by the Districts is inadequate for present and projected needs;

3. The Districts are capable of providing economical and sufficient service to the area within their proposed boundaries;

4. The area to be included in the Districts does have, and will have, the financial ability to discharge the proposed indebtedness on a reasonable basis;

5. Adequate service is not, and will not be, available to the area through the City or County or other existing municipal or quasi-municipal corporations, including existing special districts, within a reasonable time and on a comparable basis;

6. The facility and service standards of the Districts are compatible with the facility and service standards of the City within which the special districts are to be located and each municipality which is an interested party under Section 32-1-204(1), C.R.S.;

7. The proposal is in substantial compliance with a comprehensive plan adopted pursuant to the City Code;

8. The proposal is in compliance with any duly adopted City, regional or State long-range water quality management plan for the area; and

9. The creation of the Districts is in the best interests of the area proposed to be served.

EXHIBIT A

Legal Descriptions



JOB NO. 2505.07-08R MAY 3, 2021 REV. MAY 12, 2021 PAGE 1 OF 2

619 N. Cascade Avenue, Suite 200 (719) 785-0790 Colorado Springs, Colorado 80903 (719) 785-0799 (Fax)

LEGAL DESCRIPTION: FREESTYLE METROPOLITAN DISTRICT NO. 1 DIRECTOR'S PARCEL

A PARCEL OF LAND BEING A PORTION OF THE NORTHWEST QUARTER OF SECTION 21, TOWNSHIP 13 SOUTH, RANGE 65 WEST OF THE SIXTH PRINCIPAL MERIDIAN, CITY OF COLORADO SPRINGS, EL PASO COUNTY, COLORADO, BEING DESCRIBED AS FOLLOWS:

BASIS OF BEARINGS: THE WEST LINE OF SECTION 15, TOWNSHIP 13 SOUTH, RANGE 65 WEST OF THE SIXTH PRINCIPAL MERIDIAN, EL PASO COUNTY, COLORADO, BEING MONUMENTED AT THE NORTHWEST CORNER BY A 2-1/2" ALUMINUM CAP STAMPED "GMS INC. PLS 22095" AND AT THE SOUTHWEST CORNER OF SECTION 15, BY A 2-1/2" ALUMINUM CAP STAMPED "DREXEL, BARRELL & CO LS 17664; 1986", AND IS ASSUMED TO BEAR N00°20'14"E, A DISTANCE OF 5293.05 FEET.

COMMENCING AT THE SOUTHWEST CORNER OF SECTION 15, TOWNSHIP 13 SOUTH, RANGE 65 WEST OF THE SIXTH PRINCIPAL MERIDIAN, EL PASO COUNTY, COLORADO;

THENCE S85°23'53"W, A DISTANCE OF 4022.62 FEET TO A POINT ON THE WEST LINE OF THE EAST HALF OF THE NORTHWEST QUARTER OF SECTION 21, SAID POINT BEING THE POINT OF BEGINNING;

THENCE N90°00'00"E, A DISTANCE OF 50.00 FEET; THENCE S00°01'07"W, A DISTANCE OF 50.00 FEET; THENCE N90°00'00"W, A DISTANCE OF 50.00 FEET TO A POINT ON THE WEST LINE OF THE EAST HALF OF THE NORTHWEST QUARTER OF SAID SECTION 21; THENCE N00°01'07"E, ON THE WEST LINE OF THE EAST HALF OF THE NORTHWEST QUARTER OF SAID SECTION 21, A DISTANCE OF 50.00 FEET TO THE POINT OF BEGINNING.

CONTAINING A CALCULATED AREA OF 2500 SQUARE FEET.

LEGAL DESCRIPTION STATEMENT:

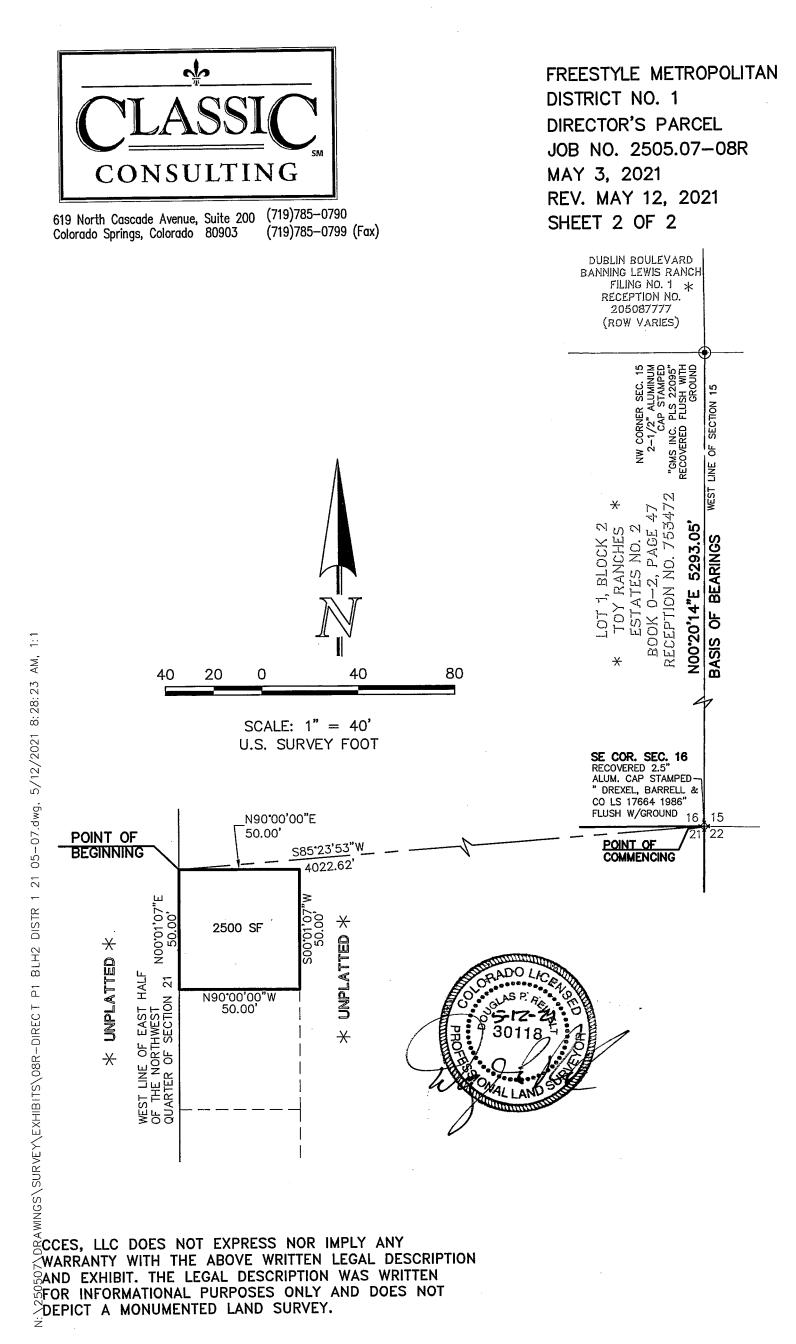
I, DOUGLAS P. REINELT, A LICENSED PROFESSIONAL LAND SURVEYOR IN THE STATE OF COLORADO, DO HEREBY STATE THAT THE ABOVE LEGAL AND ATTACHED EXHIBIT WERE PREPARED UNDER MARKED INSIBLE CHARGE AND ON THE BASIS OF MY KNOWLEDGE, INFORMATION AND BELLEP WRE ORRECT.



MAY 12,2021

14 T

DOUGLAS P. REINER PROFESSION L LAND SURVEYOR COLORADO P.L.S. NO STALLEAND FOR AND ON BEHALF OF THE SOLUTING ENGINEERS AND SURVEYORS





JOB NO. 2505.07-09R MAY 3, 2021 REV. MAY 12, 2021 PAGE 1 OF 2

619 N. Cascade Avenue, Suite 200 (719) 785-0790 Colorado Springs, Colorado 80903 (719) 785-0799 (Fax)

LEGAL DESCRIPTION: FREESTYLE METROPOLITAN DISTRICT NO. 2 DIRECTOR'S PARCEL

A PARCEL OF LAND BEING A PORTION OF THE NORTHWEST QUARTER OF SECTION 21, TOWNSHIP 13 SOUTH, RANGE 65 WEST OF THE SIXTH PRINCIPAL MERIDIAN, CITY OF COLORADO SPRINGS, EL PASO COUNTY, COLORADO, BEING DESCRIBED AS FOLLOWS:

BASIS OF BEARINGS: THE WEST LINE OF SECTION 15, TOWNSHIP 13 SOUTH, RANGE 65 WEST OF THE SIXTH PRINCIPAL MERIDIAN, EL PASO COUNTY, COLORADO, BEING MONUMENTED AT THE NORTHWEST CORNER BY A 2-1/2" ALUMINUM CAP STAMPED "GMS INC. PLS 22095" AND AT THE SOUTHWEST CORNER OF SECTION 15, BY A 2-1/2" ALUMINUM CAP STAMPED "DREXEL, BARRELL & CO LS 17664; 1986", AND IS ASSUMED TO BEAR N00°20'14"E, A DISTANCE OF 5293.05 FEET.

COMMENCING AT THE SOUTHWEST CORNER OF SECTION 15, TOWNSHIP 13 SOUTH, RANGE 65 WEST OF THE SIXTH PRINCIPAL MERIDIAN, EL PASO COUNTY, COLORADO;

THENCE S84°41'21"W, A DISTANCE OF 4026.95 FEET TO A POINT ON THE WEST LINE OF THE EAST HALF OF THE NORTHWEST QUARTER OF SECTION 21, SAID POINT BEING THE POINT OF BEGINNING;

THENCE N90°00'00"E, A DISTANCE OF 50.00 FEET; THENCE S00°01'07"W, A DISTANCE OF 50.00 FEET; THENCE N90°00'00"W, A DISTANCE OF 50.00 FEET TO A POINT ON THE WEST LINE OF THE EAST HALF OF THE NORTHWEST QUARTER OF SAID SECTION 21; THENCE N00°01'07"E, ON THE WEST LINE OF THE EAST HALF OF THE NORTHWEST QUARTER OF SAID SECTION 21, A DISTANCE OF 50.00 FEET TO THE POINT OF BEGINNING.

CONTAINING A CALCULATED AREA OF 2500 SQUARE FEET.

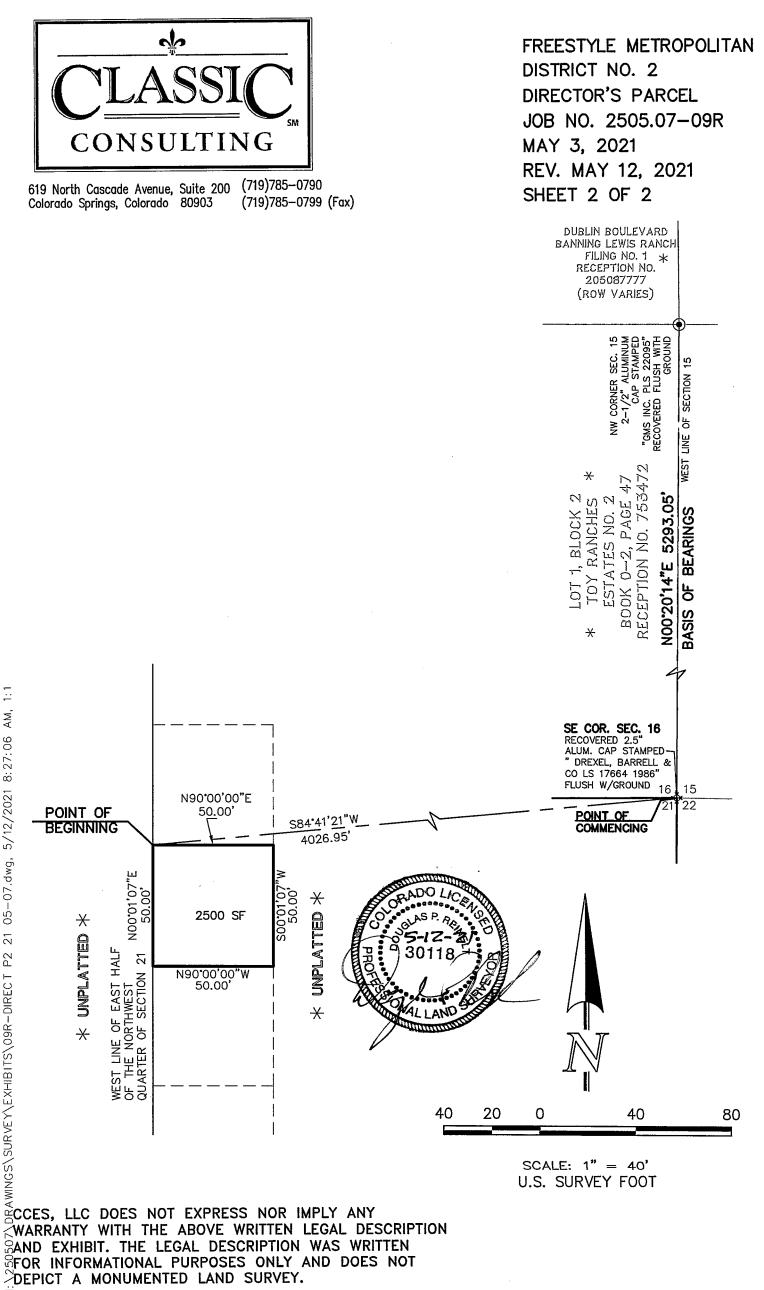
LEGAL DESCRIPTION STATEMENT:

I, DOUGLAS P. REINELT, A LICENSED PROFESSIONAL LAND SURVEYOR IN THE STATE OF COLORADO, DO HEREBY STATE THAT THE ABOVE LEGAL AND ATTACHED EXHIBIT WERE PREPARED UNDER MY REPORTED LEGAL AND ON THE BASIS OF MY KNOWLEDGE, INFORMATION AND BELLEP OR RECT.



MAY 12,257

DOUGLAS P. REINEL OF CONSULTING COLORADO P.L.S. NO SOLULL LAN FOR AND ON BEHALF OF CONSULTING ENGINEERS AND SURVEYORS



AWINGS\SURVEY\EXHIBITS\09R-DIRECT P2 21 05-07.dwg, 5/12/2021 8:27:06 AM,



JOB NO. 2505.07-14R2 MAY 3, 2021 REV. MAY 12, 2021 REV. MAY 28, 2021 PAGE 1 OF 2

619 N. Cascade Avenue, Suite 200 (719) 785-0790 Colorado Springs, Colorado 80903 (719) 785-0799 (Fax)

LEGAL DESCRIPTION: FREESTYLE METROPOLITAN DISTRICT NO. 2 CITY OF COLORADO SPRINGS

ALL OF TRACT E AS PLATTED IN BANNING LEWIS RANCH FILING NO. 2 RECORDED UNDER RECEPTION NO. 205087778, RECORDS OF EL PASO COUNTY, COLORADO, LYING SOUTHERLY OF THE WESTERLY EXTENSION OF THE SOUTHERLY RIGHT OF WAY LINE OF STETSON HILLS BOULEVARD AS PLATTED IN BANNING LEWIS RANCH FILING NO. 1 RECORDED UNDER RECEPTION NO. 205087777.

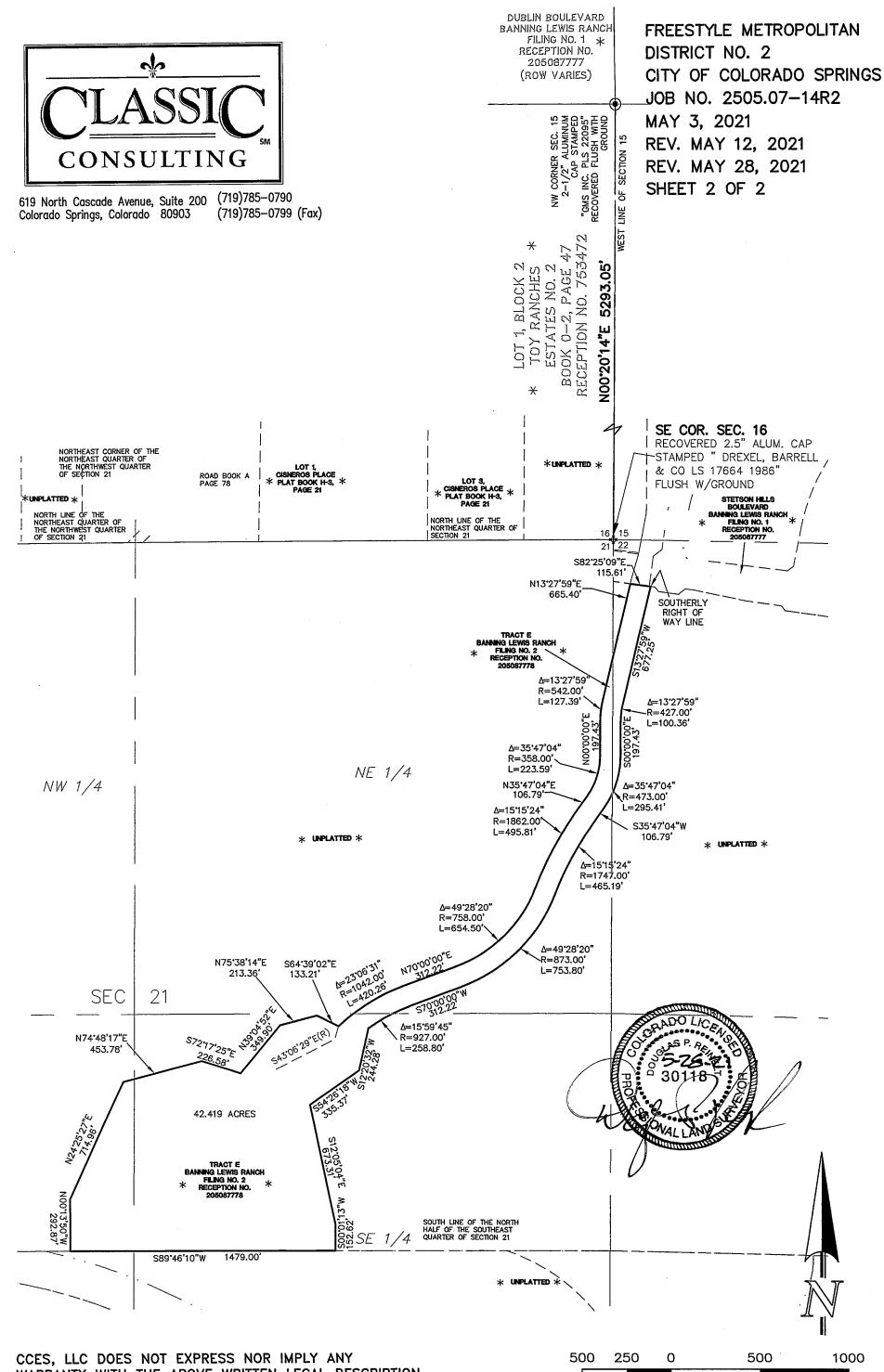
CONTAINING A CALCULATED AREA OF 42.419 ACRES.

LEGAL DESCRIPTION STATEMENT:

I, DOUGLAS P. REINELT, A LICENSED PROFESSIONAL LAND SURVEYOR IN THE STATE OF COLORADO, DO HEREBY STATE THAT THE ABOVE LEGAL AND ATTACHED EXHIBIT WERE PREPARED UNDER MY RESPONSIBLE CHARGE AND ON THE BASIS OF MY KNOWLEDGE, INFORMATION AND BELIEF A DOCUMENT.

OLO DOUGLAS P. REINELT, SURVEYOR COLORADO P.L.S. NO. 300 COLORA

-28,707/ DATE



WARRANTY WITH THE ABOVE WRITTEN LEGAL DESCRIPTION AND EXHIBIT. THE LEGAL DESCRIPTION WAS WRITTEN FOR INFORMATIONAL PURPOSES ONLY AND DOES NOT DEPICT A MONUMENTED LAND SURVEY.

SCALE: 1" = 500' U.S. SURVEY FOOT



JOB NO. 2505.07-12R2 MAY 3, 2021 REV. MAY 12, 2021 REV. MAY 28, 2021 PAGE 1 OF 3

619 N. Cascade Avenue, Suite 200 (719) 785-0790 Colorado Springs, Colorado 80903 (719) 785-0799 (Fax)

LEGAL DESCRIPTION: FREESTYLE METROPOLITAN DISTRICT NO. 2

A PARCEL OF LAND BEING A PORTION OF SECTIONS 21 AND 22, ALL IN TOWNSHIP 13 SOUTH, RANGE 65 WEST OF THE SIXTH PRINCIPAL MERIDIAN, CITY OF COLORADO SPRINGS, EL PASO COUNTY, COLORADO, BEING DESCRIBED AS FOLLOWS:

BASIS OF BEARINGS: THE WEST LINE OF SECTION 15, TOWNSHIP 13 SOUTH, RANGE 65 WEST OF THE SIXTH PRINCIPAL MERIDIAN, EL PASO COUNTY, COLORADO, BEING MONUMENTED AT THE NORTHWEST CORNER BY A 2-1/2' ALUMINUM CAP STAMPED "GMS INC. PLS 22095" AND AT THE SOUTHWEST CORNER OF SECTION 15, BY A 2-1/2" ALUMINUM CAP STAMPED "DREXEL, BARRELL & CO LS 17664; 1986", AND IS ASSUMED TO BEAR N00°20'14"E, A DISTANCE OF 5293.05 FEET.

COMMENCING AT THE SOUTHWEST CORNER OF SECTION 15, TOWNSHIP 13 SOUTH, RANGE 65 WEST OF THE SIXTH PRINCIPAL MERIDIAN, EL PASO COUNTY, COLORADO SAID POINT BEING THE POINT OF BEGINNING;

THENCE S00°14'02"W, ON THE EAST LINE OF SAID SECTION 21 AND THE WESTERLY BOUNDARY OF A PARCEL OF LAND DESCRIBED IN A DOCUMENT RECORDED UNDER RECEPTION NO. 213096473, A DISTANCE OF 56.51 FEET TO THE SOUTHWESTERLY CORNER OF SAID PARCEL OF LAND DESCRIBED A DOCUMENT RECORDED UNDER RECEPTION NO. 213096473; THENCE S83°08'28"E, ON THE SOUTHERLY BOUNDARY OF SAID PARCEL OF LAND DESCRIBED IN A DOCUMENT RECORDED UNDER RECEPTION NO. 213096473, A DISTANCE OF 143.93 FEET TO A POINT ON THE WESTERLY BOUNDARY OF TRACT E AS PLATTED IN BANNING LEWIS RANCH FILING NO. 2, RECORDED UNDER RECEPTION NO. 205087778, RECORDS OF EL PASO COUNTY,

THENCE ON SAID WESTERLY BOUNDARY, THE FOLLOWING (18) EIGHTEEN COURSES:

1. S10°50'29"W, A DISTANCE OF 14.68 FEET;

COLORADO;

- S16°13'39"W, A DISTANCE OF 125.43 FEET;
- 3. S13°27'59"W, A DISTANCE OF 706.61 FEET TO A POINT OF CURVE;
- 4. ON THE ARC OF A CURVE TO THE LEFT HAVING A DELTA OF 13°27'59", A RADIUS OF 542.00 FEET AND A DISTANCE OF 127.39 FEET TO A POINT OF TANGENT;
- 5. S00°00'00"E, A DISTANCE OF 197.43 FEET TO A POINT OF CURVE;
- 6. ON THE ARC OF A CURVE TO THE RIGHT HAVING A DELTA OF 35°47'04", A RADIUS OF 358.00 FEET AND A DISTANCE OF 223.59 FEET TO A POINT OF TANGENT;
- 7. S35°47'04"W, A DISTANCE OF 106.79 FEET TO A POINT OF CURVE;
- 8. ON THE ARC OF A CURVE TO THE LEFT HAVING A DELTA OF 15°15'24", A RADIUS OF 1862.00 FEET AND A DISTANCE OF 495.81 FEET TO A POINT OF REVERSE CURVE;
- 9. ON THE ARC OF A CURVE TO THE RIGHT HAVING A DELTA OF 49°28'20", A RADIUS OF 758.00 FEET AND A DISTANCE OF 654.50 FEET TO A POINT OF TANGENT;
- 10. S70°00'00"W, A DISTANCE OF 312.22 FEET TO A POINT OF CURVE;
- 11. ON THE ARC OF A CURVE TO THE LEFT HAVING A DELTA OF 23°06'31", A RADIUS OF 1042.00 FEET AND A DISTANCE OF 420.26 FEET TO A POINT ON CURVE;
- 12. N64°39'02"W, A DISTANCE OF 133.21 FEET;
- 13. S75°38'14"W, A DISTANCE OF 213.36 FEET;
- 14. S39°04'52"W, A DISTANCE OF 349.90 FEET;
- 15. N72°17'25"W, A DISTANCE OF 226.58 FEET;
- 16. S74°48'17"W, A DISTANCE OF 453.78 FEET; 17. S24°25'27"W, A DISTANCE OF 714.96 FEET;
- 18. S00°13'50"E, A DISTANCE OF 292.87 FEET TO A POINT ON THE SOUTH LINE OF THE NORTH HALF OF THE SOUTHWEST QUARTER OF SAID SECTION 21;

THENCE S89°46'09"W, ON SAID SOUTH LINE, A DISTANCE OF 2131.00 FEET TO THE SOUTHEASTERLY CORNER OF A PARCEL OF LAND DESCRIBED IN A DEED RECORDED UNDER RECEPTION NO. 210092953;

THENCE ON THE EASTERLY BOUNDARY OF SAID PARCEL OF LAND DESCRIBED IN A DEED RECORDED UNDER RECEPTION NO. 210092953, THE FOLLOWING (6) SIX COURSES:

- 1. N00°55'55"W, A DISTANCE OF 61.75 FEET;
- 2. N61°10'06"W, A DISTANCE OF 66.50 FEET;
- 3. N29°27'39"W, A DISTANCE OF 56.43 FEET;
- 4. N00°35'45"W, A DISTANCE OF 1018.80 FEET;
- 5. N44°36'42"E, A DISTANCE OF 171.85 FEET;
- 6. N11°18'47"E, A DISTANCE OF 37.81 FEET TO A POINT ON THE NORTH LINE OF THE SOUTHWEST QUARTER OF SAID SECTION 21;

THENCE N89°44'06"E, ON SAID NORTH LINE, A DISTANCE OF 541.45 FEET TO THE NORTHWEST CORNER OF A PARCEL OF LAND DESCRIBED IN A DOCUMENT RECORDED IN BOOK 5426 AT PAGE 062:

THENCE ON THE WESTERLY, SOUTHERLY, AND EASTERLY BOUNDARY OF SAID PARCEL OF LAND DESCRIBED IN A DOCUMENT RECORDED IN BOOK 5426 AT PAGE 062, THE FOLLOWING (3) THREE COURSES:

- 1. S00°01'10"W, A DISTANCE OF 365.00 FEET;
- 2. N89°44'06"E, A DISTANCE OF 265.00 FEET;
- N00°01'10"E, A DISTANCE OF 365.00 FEET TO A POINT ON SAID NORTH LINE OF THE 3. SOUTHWEST QUARTER OF SECTION 21;

THENCE N89°44'06"E, ON SAID NORTH LINE, A DISTANCE OF 317.10 FEET TO A POINT ON THE WEST LINE OF THE EAST HALF OF THE NORTHWEST QUARTER OF SAID SECTION 21;

THENCE N00°01'07"E, ON SAID WEST LINE, A DISTANCE OF 2143.82 FEET;

THENCE N90°00'00"E, A DISTANCE OF 50.00 FEET;

THENCE N00°01'07"E, A DISTANCE OF 150.00 FEET; THENCE N90°00'00"W A DISTANCE OF 50.00 FEET TO A POINT ON SAID WEST LINE;

THENCE N00°01'07"E, ON SAID WEST LINE, A DISTANCE OF 350.00 FEET TO A POINT ON THE NORTH LINE OF THE NORTHEAST QUARTER OF THE NORTHWEST QUARTER OF SAID SECTION 21:

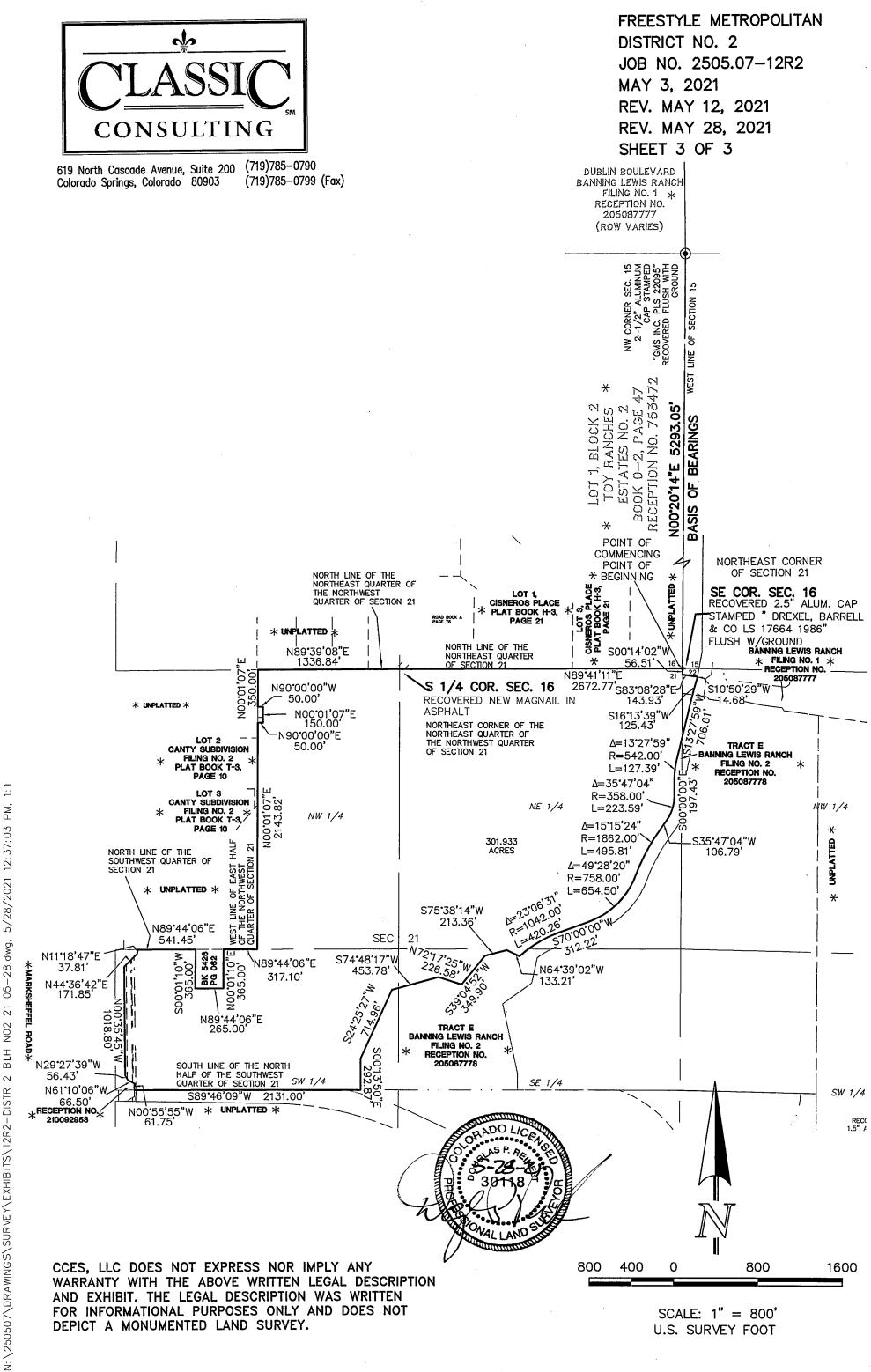
THENCE N89°39'08"E, ON SAID NORTH LINE, A DISTANCE OF 1336.84 FEET TO THE NORTHEAST CORNER OF THE NORTHEAST QUARTER OF THE NORTHWEST QUARTER OF SAID SECTION 21; THENCE N89°41'11"E, ON THE NORTH LINE OF THE NORTHEAST QUARTER OF SAID SECTION 21, A DISTANCE OF 2672.77 FEET TO THE POINT OF BEGINNING.

CONTAINING A CALCULATED AREA OF 301.933 ACRES.

LEGAL DESCRIPTION STATEMENT:

I, DOUGLAS P. REINELT, A LICENSED PROFESSIONAL LAND SURVEYOR IN THE STATE OF COLORADO, DO HEREBY STATE THAT THE ABOVE LEGAL AND ATTACHED EXHIBIT WERE PREPARED UNDER THE PONSIBLE CHARGE AND ON THE BASIS OF MY KNOWLEDGE, INFORMATION AND HILL CARE CORRECT. 30118 DOUGLAS P. RECELT, PROFESSIONAL LAND SURVEYOR COLORADO P.L.S. CHARGE SIGNAL LAND SURVEYOR FOR AND ON BEHALF CHARGE SIGNAL LAND SURVEYOR ENGINEERS AND SURVEYORS COLORADO, DO HEREBY STATE THAT THE ABOVE LEGAL AND ATTACHED EXHIBIT WERE

ENGINEERS AND SURVEYORS



PN.



JOB NO. 2505.07-10R MAY 3, 2021 REV. 12, 2021 PAGE 1 OF 2

619 N. Cascade Avenue, Suite 200 (719) 785-0790 Colorado Springs, Colorado 80903 (719) 785-0799 (Fax)

LEGAL DESCRIPTION: FREESTYLE METROPOLITAN DISTRICT NO. 3 DIRECTOR'S PARCEL

A PARCEL OF LAND BEING A PORTION OF THE NORTHWEST QUARTER OF SECTION 21, TOWNSHIP 13 SOUTH, RANGE 65 WEST OF THE SIXTH PRINCIPAL MERIDIAN, CITY OF COLORADO SPRINGS, EL PASO COUNTY, COLORADO, BEING DESCRIBED AS FOLLOWS:

BASIS OF BEARINGS: THE WEST LINE OF SECTION 15, TOWNSHIP 13 SOUTH, RANGE 65 WEST OF THE SIXTH PRINCIPAL MERIDIAN, EL PASO COUNTY, COLORADO, BEING MONUMENTED AT THE NORTHWEST CORNER BY A 2-1/2" ALUMINUM CAP STAMPED "GMS INC. PLS 22095" AND AT THE SOUTHWEST CORNER OF SECTION 15, BY A 2-1/2" ALUMINUM CAP STAMPED "DREXEL, BARRELL & CO LS 17664; 1986", AND IS ASSUMED TO BEAR N00°20'14"E, A DISTANCE OF 5293.05 FEET.

COMMENCING AT THE SOUTHWEST CORNER OF SECTION 15, TOWNSHIP 13 SOUTH, RANGE 65 WEST OF THE SIXTH PRINCIPAL MERIDIAN, EL PASO COUNTY, COLORADO;

THENCE S83°58'54"W, A DISTANCE OF 4031.90 FEET TO A POINT ON THE WEST LINE OF THE EAST HALF OF THE NORTHWEST QUARTER OF SECTION 21, SAID POINT BEING THE POINT OF BEGINNING;

THENCE N90°00'00"E, A DISTANCE OF 50.00 FEET; THENCE S00°01'07"W, A DISTANCE OF 50.00 FEET; THENCE N90°00'00"W, A DISTANCE OF 50.00 FEET TO A POINT ON THE WEST LINE OF THE EAST HALF OF THE NORTHWEST QUARTER OF SAID SECTION 21; THENCE N00°01'07"E, ON THE WEST LINE OF THE EAST HALF OF THE NORTHWEST QUARTER OF SAID SECTION 21, A DISTANCE OF 50.00 FEET TO THE POINT OF BEGINNING.

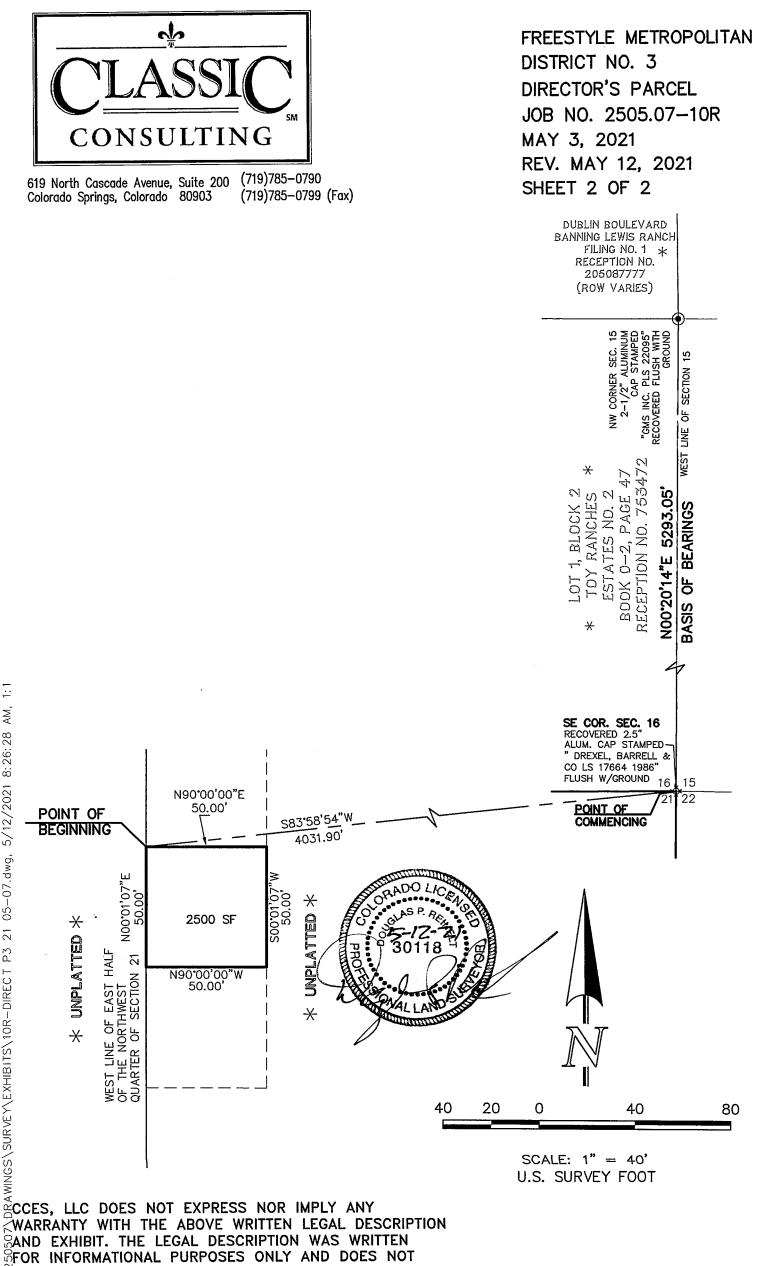
CONTAINING A CALCULATED AREA OF 2500 SQUARE FEET.

LEGAL DESCRIPTION STATEMENT:

I, DOUGLAS P. REINELT, A LICENSED PROFESSIONAL LAND SURVEYOR IN THE STATE OF COLORADO, DO HEREBY STATE THAT THE ABOVE LEGAL AND ATTACHED EXHIBIT WERE PREPARED UNDER MY RESPONSIBLE CHARGE AND ON THE BASIS OF MY KNOWLEDGE, INFORMATION AND BEAL OR OR OR CT.

INFORMATION AND BECKER DOLL Nol Vol

DATE



AWINGS\SURVEY\EXHIBITS\10R-DIRECT P3 21 05-07.dwg, 5/12/2021 8:26:28 AM,

FOR INFORMATIONAL PURPOSES ONLY AND DOES NOT



JOB NO. 2505.07-11R MAY 3, 2021 REV. MAY 12, 2021 PAGE 1 OF 2

619 N. Cascade Avenue, Suite 200 (719) 785-0790 Colorado Springs, Colorado 80903 (719) 785-0799 (Fax)

LEGAL DESCRIPTION: FREESTYLE METROPOLITAN DISTRICT NO. 4 DIRECTOR'S PARCEL

A PARCEL OF LAND BEING A PORTION OF THE NORTHWEST QUARTER OF SECTION 21, TOWNSHIP 13 SOUTH, RANGE 65 WEST OF THE SIXTH PRINCIPAL MERIDIAN, CITY OF COLORADO SPRINGS, EL PASO COUNTY, COLORADO, BEING DESCRIBED AS FOLLOWS:

BASIS OF BEARINGS: THE WEST LINE OF SECTION 15, TOWNSHIP 13 SOUTH, RANGE 65 WEST OF THE SIXTH PRINCIPAL MERIDIAN, EL PASO COUNTY, COLORADO, BEING MONUMENTED AT THE NORTHWEST CORNER BY A 2-1/2" ALUMINUM CAP STAMPED "GMS INC. PLS 22095" AND AT THE SOUTHWEST CORNER OF SECTION 15, BY A 2-1/2" ALUMINUM CAP STAMPED "DREXEL, BARRELL & CO LS 17664; 1986", AND IS ASSUMED TO BEAR N00°20'14"E, A DISTANCE OF 5293.05 FEET.

COMMENCING AT THE SOUTHWEST CORNER OF SECTION 15, TOWNSHIP 13 SOUTH, RANGE 65 WEST OF THE SIXTH PRINCIPAL MERIDIAN, EL PASO COUNTY, COLORADO;

THENCE S83°16'33"W, A DISTANCE OF 4037.47 FEET TO A POINT ON THE WEST LINE OF THE EAST HALF OF THE NORTHWEST QUARTER OF SECTION 21, SAID POINT BEING THE POINT OF BEGINNING;

THENCE N90°00'00"E, A DISTANCE OF 50.00 FEET;

THENCE S00°01'07"W, A DISTANCE OF 50.00 FEET;

THENCE N90°00'00"W, A DISTANCE OF 50.00 FEET TO A POINT ON THE WEST LINE OF THE EAST HALF OF THE NORTHWEST QUARTER OF SAID SECTION 21;

THENCE N00°01'07"E, ON THE WEST LINE OF THE EAST HALF OF THE NORTHWEST QUARTER OF SAID SECTION 21, A DISTANCE OF 50.00 FEET TO THE POINT OF BEGINNING.

CONTAINING A CALCULATED AREA OF 2500 SQUARE FEET.

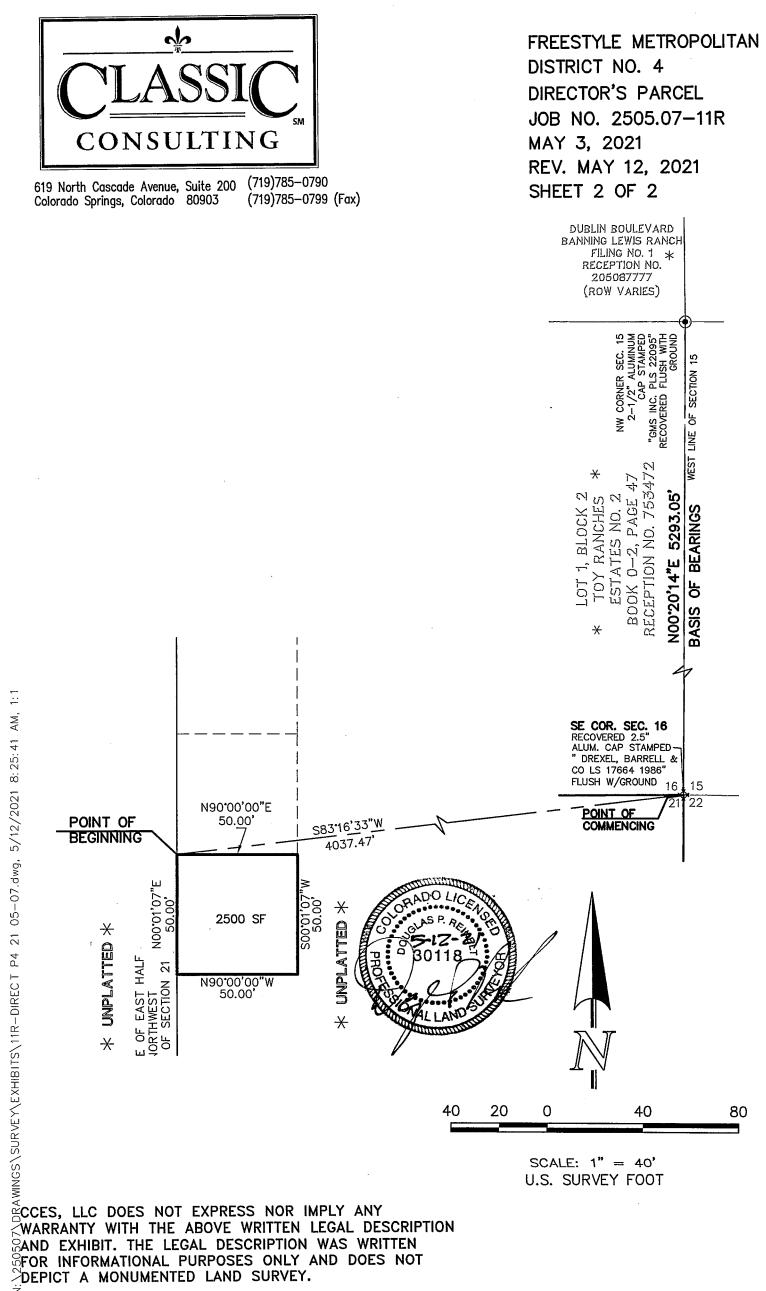
LEGAL DESCRIPTION STATEMENT:

I, DOUGLAS P. REINELT, A LICENSED PROFESSIONAL LAND SURVEYOR IN THE STATE OF COLORADO, DO HEREBY STATE THAT THE ABOVE LEGAL AND ATTACHED EXHIBIT WERE PREPARED UNDER MY RESPONSIBLE CHARGE AND ON THE BASIS OF MY KNOWLEDGE, INFORMATION AND BE LEFOARE CORRECT.



DATE

DOUGLAS P. REINER OF POFESSION LAND SURVEYOR COLORADO P.L.S. NE OVABLAND FOR AND ON BEHALF OF CONSULTING ENGINEERS AND SURVEYORS





JOB NO. 2505.07-13R2 MAY 3, 2021 REV. MAY 12, 2021 REV. MAY 28, 2021 PAGE 1 OF 3

619 N. Cascade Avenue, Suite 200 (719) 785-0790 Colorado Springs, Colorado 80903 (719) 785-0799 (Fax)

LEGAL DESCRIPTION: FREESTYLE METROPOLITAN DISTRICT NO. 4

A PARCEL OF LAND BEING A PORTION OF SECTIONS 21 AND 22, ALL IN TOWNSHIP 13 SOUTH, RANGE 65 WEST OF THE SIXTH PRINCIPAL MERIDIAN, CITY OF COLORADO SPRINGS, EL PASO COUNTY, COLORADO, BEING DESCRIBED AS FOLLOWS:

BASIS OF BEARINGS: THE WEST LINE OF SECTION 15, TOWNSHIP 13 SOUTH, RANGE 65 WEST OF THE SIXTH PRINCIPAL MERIDIAN, EL PASO COUNTY, COLORADO, BEING MONUMENTED AT THE NORTHWEST CORNER BY A 2-1/2" ALUMINUM CAP STAMPED "GMS INC. PLS 22095" AND AT THE SOUTHWEST CORNER OF SECTION 15, BY A 2-1/2" ALUMINUM CAP STAMPED "DREXEL, BARRELL & CO LS 17664; 1986", AND IS ASSUMED TO BEAR N00°20'14"E, A DISTANCE OF 5293.05 FEET.

COMMENCING AT THE SOUTHWEST CORNER OF SECTION 15, TOWNSHIP 13 SOUTH, RANGE 65 WEST OF THE SIXTH PRINCIPAL MERIDIAN, EL PASO COUNTY, COLORADO;

THENCE \$38°29'39"E, A DISTANCE OF 337.16 FEET TO THE POINT OF BEGINNING, SAID POINT BEING ON THE EASTERLY BOUNDARY OF TRACT E, AS PLATTED IN BANNING LEWIS RANCH FILING NO. 2, RECORDED UNDER RECEPTION NO. 205087778, RECORDS OF EL PASO COUNTY, COLORADO, SAID POINT ALSO BEING ON THE SOUTHERLY BOUNDARY OF BANNING LEWIS RANCH FILING NO. 1 RECORDED UNDER RECEPTION NO. 205087777;

THENCE ON SAID SOUTHERLY BOUNDARY OF BANNING LEWIS RANCH FILING NO. 1, THE FOLLOWING (10) TEN COURSES:

- 1. S82°25'09"E, A DISTANCE OF 23.96 FEET;
- 2. S37°48'47"E, A DISTANCE OF 32.75 FEET;
- 3. S82°25'19"E, A DISTANCE OF 117.05 FEET;
- 4. N06°47'10"E, A DISTANCE OF 5.08 FEET;
- 5. N52°11'00"E, A DISTANCE OF 42.02 FEET;
- 6. S82°26'11"E, A DISTANCE OF 48.63 FEET;
- 7. S78°25'01"E, A DISTANCE OF 301.09 FEET;
- 8. S82°25'09"E, A DISTANCE OF 201.09 FEET;
- 9. S35°40'25"E, A DISTANCE OF 32.95 FEET;
- 10. S82°25'09"E, A DISTANCE OF 330.22 FEET;

THENCE S00°13'53"W, A DISTANCE OF 3553.32 FEET TO A POINT ON THE SOUTH LINE OF THE NORTHWEST QUARTER OF THE SOUTHWEST QUARTER OF SECTION 22, TOWNSHIP 13 SOUTH, RANGE 65 WEST OF THE SIXTH PRINCIPAL MERIDIAN;

THENCE N89°00'28"W, ON SAID SOUTH LINE, A DISTANCE OF 1294.74 FEET TO THE SOUTHWEST CORNER OF THE NORTHWEST QUARTER OF THE SOUTHWEST QUARTER OF SAID SECTION 22;

THENCE S89°46'11"W, ON THE SOUTH LINE OF THE NORTH HALF OF THE SOUTHEAST QUARTER OF SAID SECTION 21, A DISTANCE OF 1538.15 FEET TO THE SOUTHEASTERLY CORNER OF SAID TRACT E;

THENCE ON THE EASTERLY BOUNDARY OF SAID TRACT E, THE FOLLOWING (13) THIRTEEN COURSES:

- 1. N00°01'13"E, A DISTANCE OF 152.62 FEET;
- 2. N12°05'04"W, A DISTANCE OF 673.31 FEET;
- 3. N54°26'18"E, A DISTANCE OF 335.37 FEET;
- 4. N12°20'32"E, A DISTANCE OF 244.28 FEET TO A POINT ON CURVE;
- 5. ON THE ARC OF A CURVE TO THE RIGHT WHOSE CENTER BEARS S35°59'45"E, HAVING A DELTA OF 15°59'45", A RADIUS OF 927.00 FEET AND A DISTANCE OF 258.80 FEET TO A POINT OF TANGENT;
- 6. N70°00'00"E, A DISTANCE OF 312.22 FEET TO A POINT OF CURVE;

JOB NO. 2505.07-13R2 MAY 3, 2021 REV. MAY 12, 2021 REV. MAY 28, 2021 PAGE 2 OF 3

- 7. ON THE ARC OF A CURVE TO THE LEFT HAVING A DELTA OF 49°28'20", A RADIUS OF 873.00 FEET AND A DISTANCE OF 753.80 FEET TO A POINT OF REVERSE CURVE;
- 8. ON THE ARC OF A CURVE TO THE RIGHT, HAVING A DELTA OF 15°15'24", A RADIUS OF 1747.00 FEET AND A DISTANCE OF 465.19 FEET TO A POINT OF TANGENT;
- 9. N35°47'04"E, A DISTANCE OF 106.79 FEET TO A POINT OF CURVE;
- 10. ON THE ARC OF A CURVE TO THE LEFT HAVING A DELTA OF 35°47'04", A RADIUS OF 473.00 FEET AND A DISTANCE OF 295.41 FEET TO A POINT OF TANGENT;
- 11. N00°00'00"W, A DISTANCE OF 197.43 FEET TO A POINT OF CURVE;
- 12. ON THE ARC OF A CURVE TO THE RIGHT HAVING A DELTA OF 13°27'59", A RADIUS OF 427.00 FEET AND A DISTANCE OF 100.36 FEET TO A POINT OF TANGENT;
- 13. N13°27'59"E, A DISTANCE OF 677.25 FEET TO THE POINT OF BEGINNING.

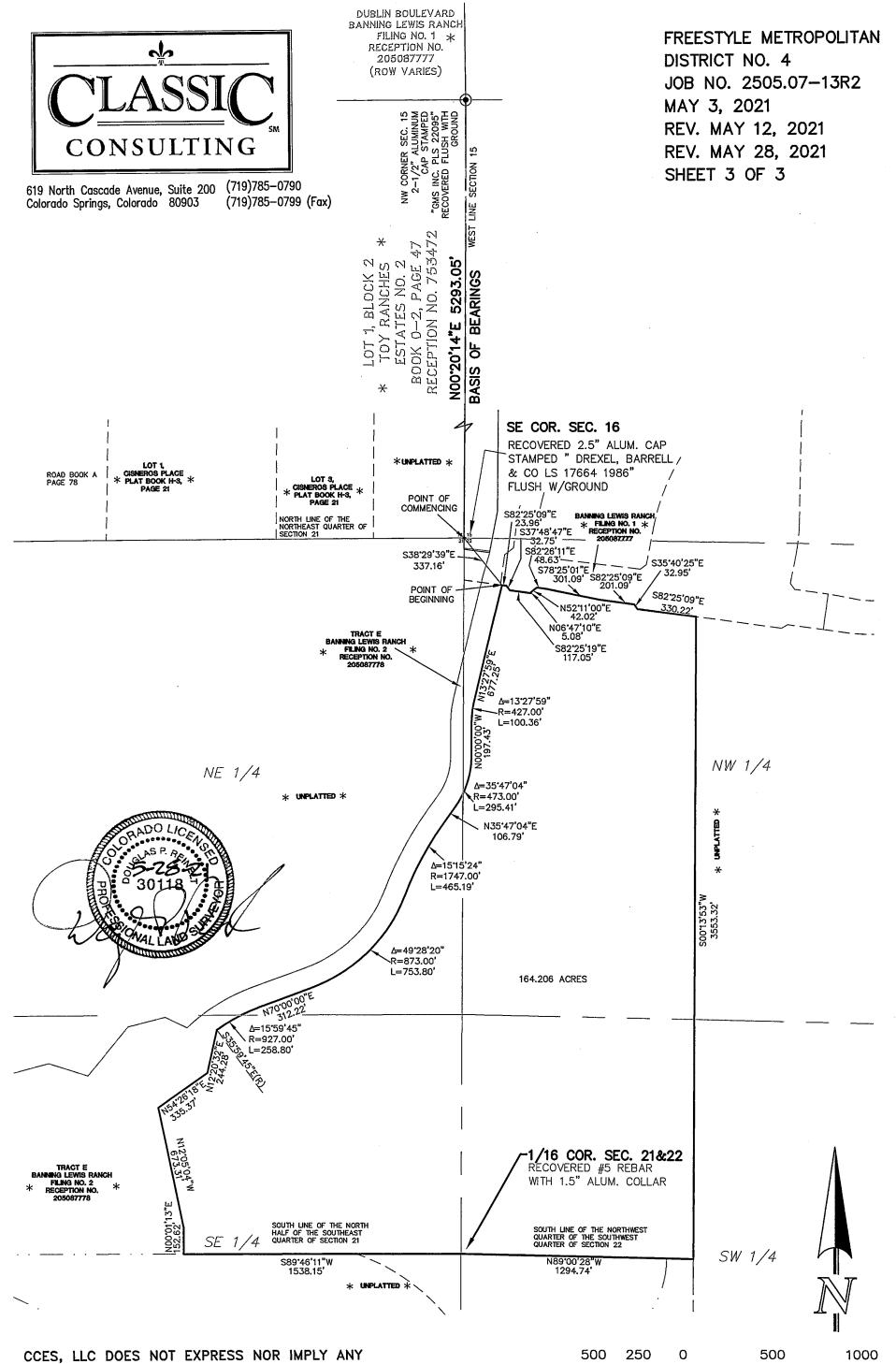
CONTAINING A CALCULATED AREA OF 164.206 ACRES.

LEGAL DESCRIPTION STATEMENT:

I, DOUGLAS P. REINELT, A LICENSED PROFESSIONAL LAND SURVEYOR IN THE STATE OF COLORADO, DO HEREBY STATE THAT THE ABOVE LEGAL AND ATTACHED EXHIBIT WERE PREPARED UNDER MY BESTERIES CHARGE AND ON THE BASIS OF MY KNOWLEDGE, INFORMATION AND BESTERIES OF RECT.

305-28 311 DOUGLAS P. REINEL NOR OFFSSIONAE AND SUP COLORADO P.L.S. NO COLORADO P.L.S. NO COLORADO P.L.S. NO COLORADO SUPPORT FOR AND ON BEHALF OF ODESCIONADO SULTING ENGINEERS AND SURVEYORS ND SURVEYOR

147 28, 2021



N:\250507\DRAWINGS\SURVEY\EXHIBITS\13R2-DISTR 4 BLH NO2 21 05-28.dwg, 5/28/2021 12:16:42 PM, 1:1

WARRANTY WITH THE ABOVE WRITTEN LEGAL DESCRIPTION AND EXHIBIT. THE LEGAL DESCRIPTION WAS WRITTEN FOR INFORMATIONAL PURPOSES ONLY AND DOES NOT DEPICT A MONUMENTED LAND SURVEY.

SCALE: 1" = 500' U.S. SURVEY FOOT

EXHIBIT B

Colorado Springs Vicinity Map

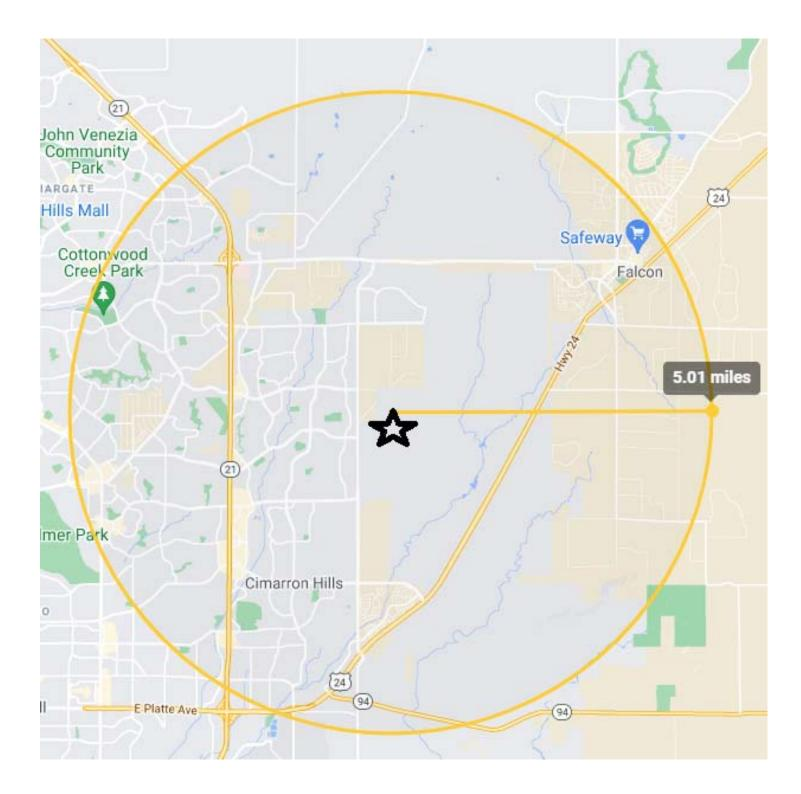
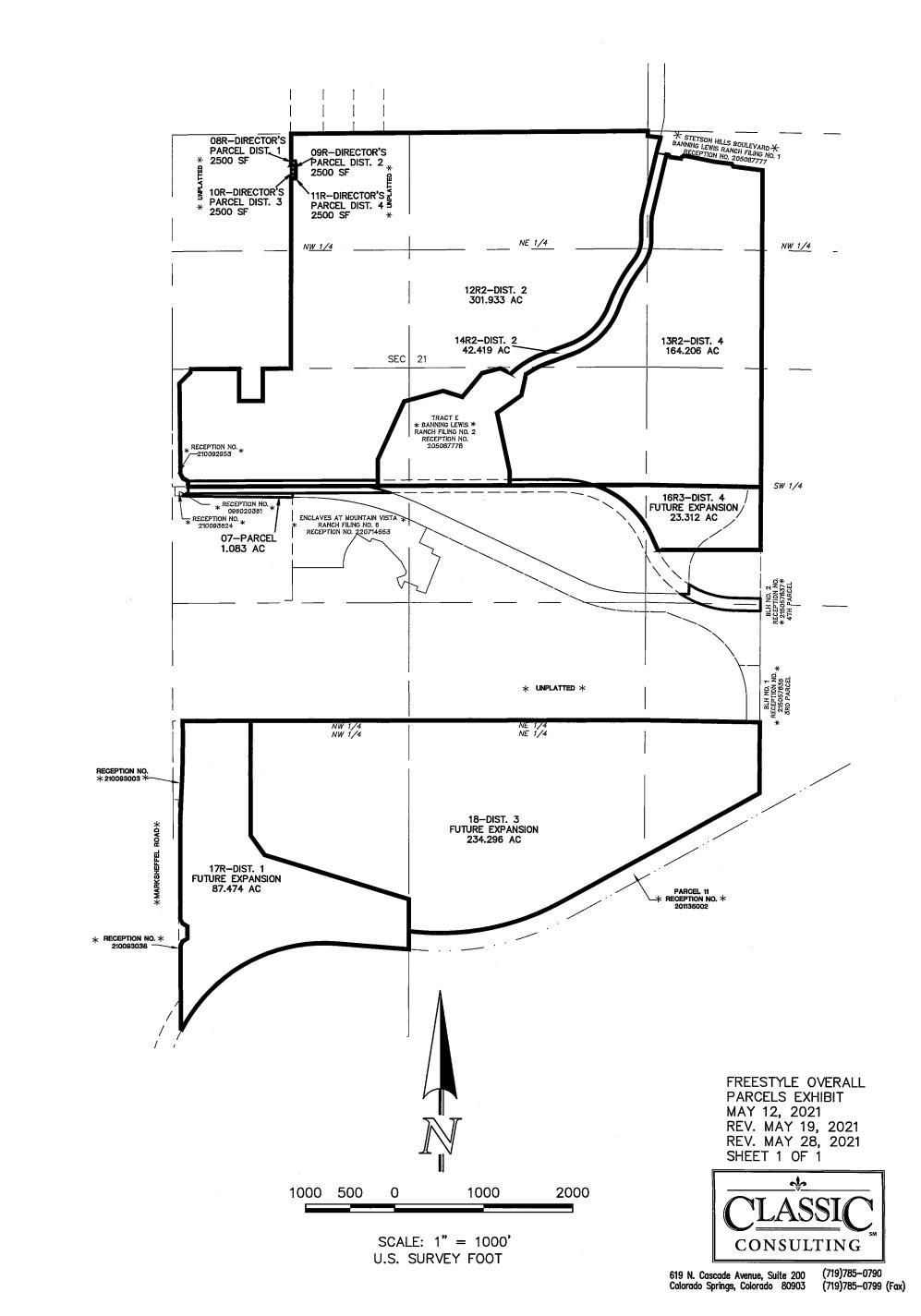


EXHIBIT C-1

Initial District Boundary Map



. 1 , 1 ,

)).)

1

101

107 10 1Am

J

7

ľ

2


)

200

ý

EXHIBIT C-2

Inclusion Area Boundary Map



. 1 , 1 ,

)).)

1

101

107 10 1Am

J

7

ľ

2

)

200

ý

EXHIBIT D

Description of Permitted Services to be Provided by the Districts

Description of Services	IGA Required?
Operation and maintenance services related to	No
landscaping, stormwater facilities,	
monumentation, and/or other improvements	
or property the Districts own	
Operation and maintenance of park and	No
recreational facilities within the Districts	
Streetscaping	No
Sidewalk and public space maintenance and	No
amenities	
Covenant enforcement and design review	No
services	

EXHIBIT E

NOTICE OF SPECIAL DISTRICT DISCLOSURE

(to be provided to every purchaser of real property within the boundaries of the District)

Name of Districts:	Freestyle Metropolitan District Nos. 1-4
Contact Information for Districts:	c/o Spencer Fane LLP 1700 Lincoln Street, Suite 2000 Denver, CO 80203
Type of Districts: (i.e. if dual or three districts concept - insert language regarding limited rights of property owners)	Metropolitan Districts organized pursuant to C.R.S. 32-1-101, <i>et seq</i> . The Districts will provide operating and maintaining services of certain public improvements within the Project.
Identify District Improvements Financed by Proposed Bonds (List by major categories, i.e. Roads – Powers Blvd):	Any and all improvements authorized to be planned, designed, acquired, constructed, installed, relocated, redevelopment, and financed as generally described in the Special District Act.
Identify Services/Facilities Operated/Maintained by Districts:	Operations and maintenance services related to landscaping, stormwater facilities, monumentation, and/or other improvements the Districts own; operation and maintenance of park and recreational facilities within the Districts; streetscaping; sidewalk and public space maintenance amenities; covenant enforcement and design review services
Mill Levy Cap: (Describe Procedure for any Adjustments to Mill Levy Cap) (Note: This District may or may not be certifying a mill levy at the time of your purchase. Please verify by contacting the District.)	Maximum Debt Mill levy For Residential Districts: 30 mills Maximum Debt Mill Levy for Commercial Districts: 50 mills Maximum Operations and Maintenance Mill Levy: 10 mills If there are changes in the method of calculating assessed valuation or any constitutionally mandated tax credit, cut, or abatement, the mill levy limitations set forth above may be increased or decreased to reflect such changes so that to the extent possible, the actual tax revenue generated by the mill levy, as adjusted for changes occurring after January 1, 2006, are neither diminished nor enhanced as a result of such changes.
Authorized Debt of the Districts per Service Plan:	\$185,000,000

Voter Authorized Debt per Election:	
District Boundaries:	See attached map

Sample Calculation of Mill Levy Cap for a	Sample Calculation of Mill Levy Cap for a
Residential Property	Commercial, Office or Industrial Property
Assumptions:	Assumptions:
Market value is \$400,000	Market value is \$750,000
Mill levy cap is 40 mills	Mill levy cap is 60 mills
Calculation:	Calculation:
\$400,000 x .0715 = \$28,600 (Assessed Valuation)	\$750,000 x .29 = \$217,500 (Assessed Valuation)
\$19,900 x .040 mills = \$1,144 per year in taxes	\$217,500 x .060 mills = \$13,050 per year in
owed solely to the Special District	taxes owed solely to the Special District