

## PEAK METROPOLITAN DISTRICT NO. 3 PROPOSED FINANCE PLAN FOR BONDS AND PROPOSED NEW ORGANIZATIONS PEAK METROPOLITAN DISTRICT NOS. 4-7

## BUDGET COMMITTEE SESSION – JUNE 28, 2022



# **FINANCING REQUEST**

- Approve Bond Finance Plan to Authorize Peak MD No. 3 Issuance of:
  - \$<u>69,600,000</u>\* Limited Tax General Obligation Bonds, Series 2022A-1
  - \$ <u>29,391,643</u>\* Convertible Capital Appreciation Limited Tax General Obligation Bonds, Series 2022A-2
  - ANTICIPATED PROCEEDS: 74,800,000\*

\*Approximate amount – subject to change based upon final sales terms

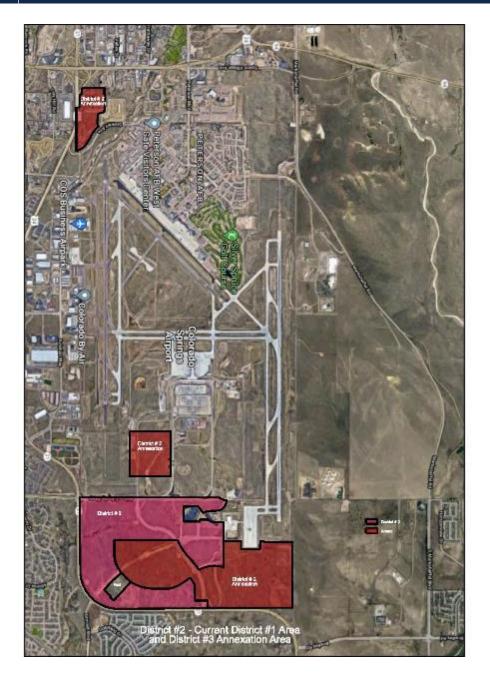
# **DISTRICT STRUCTURE REQUEST**

- Peak MD No. 3
  - Financing District for current phase, Series 2022 Bonds
- Peak MD No. 2:
  - Overlapping Operations District
  - Responsible for Managing Operations and Maintenance of District Public Infrastructure throughout Service Area of <u>all</u> Districts
- <u>Peak MD No. 1</u>:
  - Financing District for first phase of development
  - Issuer of Series 2021 Bonds
- PROPOSED Peak MD Nos. 4-7:
  - Future Financing Districts



OVERALL D1, D3 – D7 BOUNDARIES AND SERVICE AREA - PROPOSED





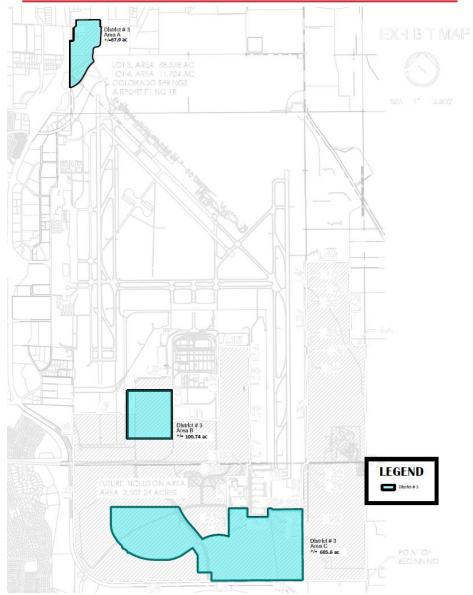
# <u>CURRENT AND</u> <u>FUTURE D2</u> <u>BOUNDARY -</u> <u>PROPOSED</u>



- Peak MD No. 1
  - Includes approximately 485 acres of proposed Office, Hospitality, Retail, and Light Industrial/Distribution Land Uses. 4.3 million square feet of buildings have been completed.
  - Approximately \$27m of Public Infrastructure has been constructed to date, with an anticipated additional \$10m to deliver projects in process.
- Peak MD No. 3:
  - Will include approximately 854 acres of proposed Office, Retail, and Light Industrial/Distribution Land Uses. 1.9 million square feet of buildings are anticipated to be completed within the next 3 years.
- <u>Peak MD Nos. 4-7</u>:
  - Will include approximately 1,300 acres of proposed Office, Hospitality, Retail, and Light Industrial/Distribution Land Uses. Multiple Districts are proposed to accommodate project phasing, land use, and bond requirements for distinctly different infrastructure requirements.



#### DISTRICT 3 (Current Phase, 2022 Financing District) BOUNDARIES AT TIME OF ISSUANCE

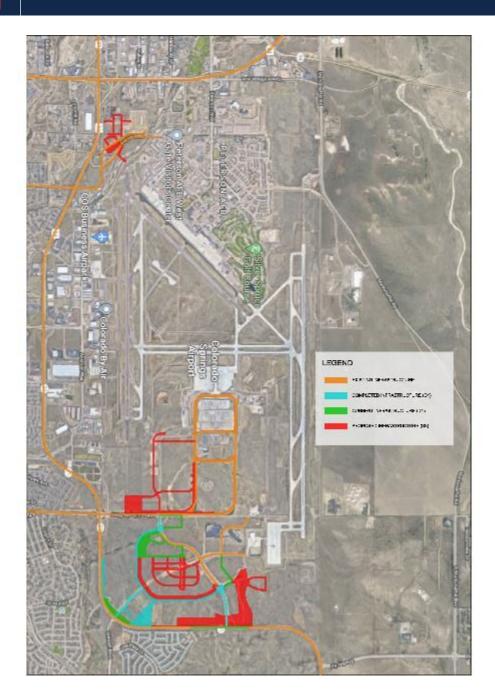


## **PROPOSED PEAK MD NO. 3 BONDS**


- Series 2022A-1:
  - Par Amount: \$69,600,000\*
  - Estimated Rate: 5.75%\*
- Series 2022A-2:
  - Par Amount: \$29,391,643\*
  - Estimated Rate: 6.25%\*
- Both Payable from:
  - -37 Debt Service Mills

–Specific Ownership Taxes from 37 Mills–PILOT Revenues from Exempt Property

• \*Estimate – Final amounts subject to change.



## CURRENT AND FUTURE INFRASTRUCTURE



### **D3 PUBLIC INFRASTRUCTURE COSTS –**

### NORTH\*

#### Area A (North)

Description:		TOTAL Estimated Cost:
Sanitation Improvements:		
<ul> <li>Extension to Phase 1 and 2 Development Areas</li> </ul>		\$ 639,000
Water Improvements:		
<ul> <li>Relocation of Existing and Extension to Phase 1 and 2 Areas</li> </ul>		\$ 1,723,000
<ul> <li>Street and Safety Protection:</li> </ul>		
<ul> <li>Loop Road in Phase 1, Sidewalks and Streetlights</li> </ul>		
<ul> <li>Phase 2 Extensions</li> </ul>		\$ 3,210,000
Drainage:		
<ul> <li>Regional Detention Pond, Phase 1 Storm Drainage</li> </ul>		
<ul> <li>Storm Drainage Phase 2</li> </ul>		\$ 2,414,000
<ul> <li>Park And Recreation Improvements:</li> </ul>		
<ul> <li>Landscape Existing Public Road Tree Lawns</li> </ul>		
<ul> <li>Restoration of Disturbed Areas</li> </ul>		<u>\$ 380,000</u>
то	DTAL:	\$ 8,366,000

### **D3 PUBLIC INFRASTRUCTURE COSTS –**

### **CENTER\***

#### Area B (Center)

Description:	TOTAL Estimated Cost:
Sanitation Improvements:	
<ul> <li>Extension to Phase 1 Development Area</li> </ul>	\$ 1,063,000
Water Improvements:	
<ul> <li>Extension of Potable Water Main and Lines to Phase 1 Areas</li> </ul>	\$ 1,856,000
<ul> <li>Street and Safety Protection:</li> </ul>	
<ul> <li>Extension of Peak Innovation Pkwy, Peak / Proby Traffic Signals,</li> </ul>	
Widening of Proby at Peak Intersection	\$ 5,951,000
Drainage:	
<ul> <li>Regional Detention Pond, Regiona Pond Outlet, Storm Drainage Lines</li> </ul>	
for Phase 1	\$ 29,966,000
<ul> <li>Park And Recreation Improvements:</li> </ul>	
<ul> <li>Landscape at Regional Detention, Landscaping along Phase 1</li> </ul>	
Roadways	<u>\$ 1,625,000</u>
TOTAL:	\$ 40,461,000

### **D3 PUBLIC INFRASTRUCTURE COSTS –**

### **SOUTH\***

#### Area C (South)

Description:	TOTAL Estimated Cost:	
Sanitation Improvements:		
<ul> <li>Extension to Phase 1 East Development Area</li> </ul>		
<ul> <li>Construction of Peak Lift Station and Force Main</li> </ul>	\$ 5,393,000	
Water Improvements:		
<ul> <li>Extension of Potable Water Main and Lines to Phase 1 East Area</li> </ul>	\$ 1,508,000	
<ul> <li>Street and Safety Protection:</li> </ul>		
<ul> <li>Extension of Integration Loop to Serve Phase 1 East Area,</li> </ul>		
Construction of Logistics Point	\$ 4,174,000	
Drainage:		
<ul> <li>Construction of Storm Drainage Lines to Serve Phase 1 East</li> </ul>		
<ul> <li>Regional Detention Pond and Storm to Serve PA-7</li> </ul>		
<ul> <li>Regional Detention Pond and Storm to Serve PA-3</li> </ul>	\$ 12,896,000	
<ul> <li>Park And Recreation Improvements:</li> </ul>		
<ul> <li>Landscape along Roadways that Serve Phase 1 East, Monument and</li> </ul>		
Directional Signage	<u>\$ 1,970,000</u>	
TOTAL:	\$ 25,941,000	



## D3 PUBLIC INFRASTRUCTURE COSTS – SUMMARY FOR INITIAL ISSUANCE\*

## AREA A (NORTH): AREA B (CENTER): AREA C (SOUTH):

- \$ 8,366,000
  - \$ 40,461,000
- <u>\$ 25,941,000</u>

TOTAL: \$74,768,000



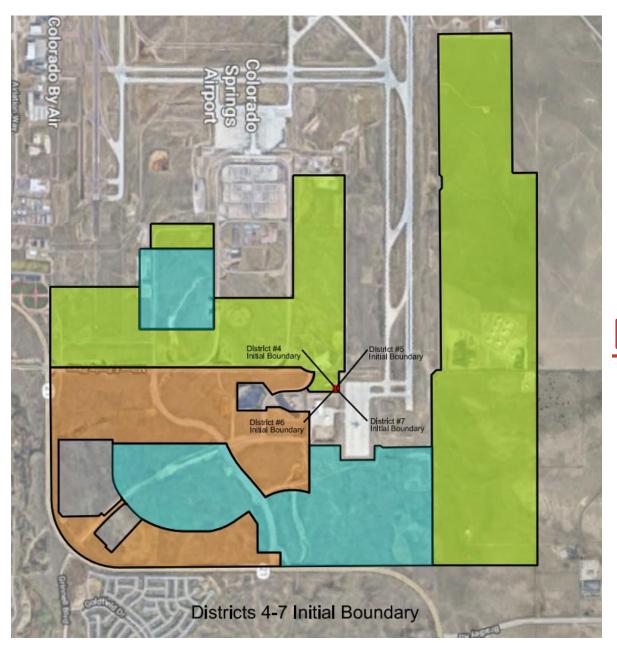
## PEAK MD NO. 3 REQUEST

- Approve Bond Finance Plan to authorize Peak MD No. 3 issuance of Series 2022A-1 and 2022A-2 Bonds
- Boundaries to secure proposed Bonds as noted in attached map
- Amounts are estimated and may be more or less depending upon final pricing terms
- Bonds issued in compliance with maximum debt authority of Service Plan - Currently, maximum of \$200,000,000 authorized
- Mill levy pledge is less than maximum authorized pursuant to Service Plan – Currently 50 debt mills maximum

# **ADDITIONAL DISTRICT REQUEST**

- Approve Consolidated Service Plan for proposed Peak Metropolitan District Nos. 4 - 7
  - Districts 4-7 will act as additional Financing Districts for future phases of the Peak Development Project
  - Approximately 1,388 Acres in Service Area
  - Approximately \$100 Million in Public Infrastructure Costs





PROPOSED PEAK 4-7 SERVICE AREA AND INITIAL BOUNDARIES

# **DISTRICT NOS. 4-7 SERVICE PLAN**

- Service Plan is Materially the same as existing Service Plan for Peak MD 1-3
- Additional \$200 Million as Aggregate Maximum Debt Authority for Peak MD 4-7
- Same Maximum Mill Levies:
  - Max Debt Service Mills:
    - 30 Mills for Residential\*
      - Maximum of 40 Years
    - 50 Mills for Commercial\*
- Maximum Operations Mills 10 Mills\* \*Adjusted for any legislative changes from January 1, 2006

# **MULTIPLE DISTRICT STRUCTURE**


- <u>Two (2) Existing, Four (4) Additional Financing Districts Proposed:</u>
  - Anticipated to cooperate in providing debt service mill levy, operations mill levy, bond proceeds and/or other revenue to the Management District, which revenue will be applied to the payment of: (i) the acquisition, construction, and financing of the public infrastructure; and (ii) the costs of administration, operation and maintenance of the public infrastructure within the development.
- One (1) Overlapping Operations and Maintenance District:
  - Peak MD No. 2 To overlap entire Peak Development.
  - Anticipated to coordinate Operations and Maintenance Services throughout service area.
- **Board Composition:** 
  - Each Board comprised of five (5) board members, initially to be members of the development team
  - One (1) Ex Officio Board Member: Colorado Springs Airport Director of Aviation, or its designee



# QUESTIONS?



Brooke Hutchens Kyle Thomas Tim Morzel D.A. Davidson & Co. (303)764-5764 <u>bhutchens@dadco.com</u>



Garrett Baum Bill Branyan Urban Frontier gbaum@urbanfrontier.com wrb@urbanfrontier.com



Megan Becher, Esq. McGeady Becher P.C. (303)592-4380 <u>mbecher@specialdistrictlaw.com</u>