ORDINANCE NO. 25 - 15

AN ORDINANCE ANNEXING TO THE CITY OF COLORADO SPRINGS THAT AREA KNOWN AS KARMAN LINE ADDITION NO. 5 ANNEXATION CONSISTING OF 17.83 ACRES LOCATED ALONG EXISTING BRADLEY ROAD.

WHEREAS, pursuant to Article II, Section 30 of the Colorado Constitution and Section 31-12-101, *et seq.*, C.R.S., known as the Municipal Annexation Act of 1965, as amended (the "Annexation Act"), persons comprising one hundred percent (100%) of the landowners and owning one hundred percent (100%) of that certain territory known as the Karman Line Addition No. 5 Annexation, more specifically described in Exhibit "A" attached hereto and incorporated herein by reference (the "Property") filed a Petition for Annexation with the City Clerk of the City of Colorado Springs; and

WHEREAS, the City Council of the City of Colorado Springs, after proper notice as required by Section 31-12-108 C.R.S., held a hearing on January 14, 2025, pertaining to the annexation of the Property in accord with Section 31-12-109; and

WHEREAS, in accord with Section 31-12-110 of the Annexation Act, the City Council determined, by resolution, that the applicable provisions of Section 30 of Article II of the Colorado Constitution and Section 31-12-104 and 105 of the Annexation Act have been met, an election is not required under Section 31-12-107(2) of the Annexation Act, and no additional terms and conditions are to be imposed on the annexation of the Property; and

WHEREAS, the City Council has determined that said area should be annexed forthwith as part of the City of Colorado Springs.

NOW, THEREFORE, BE IT ORDAINED BY THE CITY COUNCIL OF THE CITY OF COLORADO SPRINGS:

Section 1. The Property, known as the Karman Line Addition No. 5 Annexation and more specifically described on the attached Exhibit "A", is hereby annexed to the City of Colorado Springs.

Section 2. When this annexation is complete, the Property shall become a part of the City of Colorado Springs for all intents and purposes on the effective date of this ordinance, provided that the conditions of Section 31-12-113(2) C.R.S. are satisfied, with the exception of general taxation, in which respect said annexation shall not be effective

until on or after January 1 next ensuing.

Section 3. This ordinance shall be in full force and effect from and after its passage and publication as provided by the City Charter.

Introduced, read, passed on first reading and ordered published this 14th day of January 2025.

Finally passed: January 28, 2025

Randy Helms/Council President

LEGAL DESCRIPTION KARMAN LINE ADDITION NO. 5

December 12, 2024

The City of Colorado Springs, Colorado, a home rule city and Colorado Municipal Corporation, being the petitioner of the following described tract of land to wit:

A portion of the Northeast 1/4 of Section 11 and the North 1/2 of Section 12, Township 15 South, Range 65 West and the North 1/2 of Section 7, the North 1/2 of Section 8 and the North 1/2 of Section 9, Township 15 South, Range 64 West of the Sixth Principal Meridian, being more particularly described as follows:

COMMENCING at the North 1/4 Corner of said Section 11; thence along the North-South center line of said Section, S00°10'13"E (Basis of Bearings is the North-South Centerline of the North 1/2 of Section 11, Township 15 South, Range 65 West of the Sixth Principal Meridian, being monumented at the North 1/4 Corner of said Section by a 3-1/4" aluminum cap, properly marked, stamped PLS 23044, flush with grade and at the Center 1/4 Corner of said Section by a 3-1/4" aluminum cap, properly marked, stamped PLS 23044, flush with grade and measured to bear S00°10'13"E, a distance of 2642.17 feet), a distance of 1392.61 feet, to the northwest corner of Bradley Road Right-of-Way as described in the Quitclaim Deed recorded on August 4, 2022 as Reception Number 222103960 in the records of the El Paso County, Clerk and Recorder, Colorado, also being the POINT OF BEGINNING; thence leaving said Center line along the following three (3) courses:

- 1. N76°49'30"E, a distance of 5868.34 feet;
- 2. along the arc of a curve to the right, having a radius of 4931.09 feet, a central angle of 13°09'59", a distance of 1133.16 feet;
- 3. N89°59'29"E, a distance of 3913.56 feet, to a point on the east line of Bradley Road as described in Reception Number 222103960;

thence leaving said east line, N89°59'29"E, a distance of 12202.94 feet; thence S89°42'25"W, a distance of 12202.32 feet to a point on said east line of Bradley Road; thence leaving said east line along the following three (3) courses:

- 1. S89°42'25"W, a distance of 3930.14 feet;
- 2. along the arc of a curve to the left, having a radius of 4931.09 feet, a central angle of 14°09'40", a distance of 1218.77 feet;
- 3. S75°32'45"W, a distance of 5798.59 feet, to the southwest corner of said Bradley Road Right-of-Way, also being a point on said center line of Section 11;

thence leaving said center line along the following six (6) courses:

- 1. N75°21'00"E, a distance of 5783.37 feet;
- 2. along the arc of a curve to the right, having a radius of 4931.09 feet, a central angle of 13°47'51", a distance of 1187.47 feet;
- 3. N89°08'51"E, a distance of 1682.73 feet;
- 4. N89°26'07"W, a distance of 1563.73 feet:

230709 Annex 5 www.clarkls.com Page 1 of 1

- 5. Along the arc of a curve to the left, having a radius of 4931.09 feet, a central angle of 13°32'32", a distance of 1165.50 feet; S77°01'21"W, a distance of 5882.93 feet, to the POINT OF BEGINNING.
- 6.

Containing 776,725 Sq. Ft. or 17.831 acres, more or less.

Stewart L. Mapes, Jr. Colorado Professional Land Surveyor No. 38245

www.clarkls.com Page 2 of 1 230709_Annex 5

ANNEXATION PLAT KARMAN LINE ADDITION NO. 5

A PORTION OF THE NET/4 OF SEC. 11, 11/2 OF SEC. 12, 1155, R65W AND THE M1/2 OF SEC. 7, 11/2 SEC. 3, 11/2 SEC. 9, 1155, R64W OF THE SMITH P.M., TO THE CITY OF COLORADO SPRINGS, COUNTY OF EL PASO, STATE OF COLORADO

		PRESENTS:

A parson of the Number 1/A of Excise II and the form 1/2 of Excise 12 (Section 12) Section Range 85 meet that find of Section 12 and the Number 1/2 of Section 12 and the Number 1/2 of Section 13 and

mount, over one personal process or the text of the control of the

- The Comm. Can will have been been as they in 1960 of 1960 been away as them by any first transport of the Comm. In 1960 been as the Comm. In 1960 be

OWNER

Francis In Statement

ATTEST:



- Base of Bearing is the force fluid Contacts of the force filly of basis in 1, having 1, bearing the stand of the flow for the fill of the force of the fill of the
- Applied page of insecured to pre-INVENTLY controls of the VIII for a format proving response on fight or any of proving response on fight or any of proving response or fight or any of proving representations of the viii of

- E FEETER, Lite STACK WANGEST AND FEETER FROM HEAVEN WHEN MAN THE TOPIC COLOR WIN WIN WHICH GROWS AT F. 27-2 Industry on some of many of and a feeter of some a might of Early 1 feeter at more fined hazard.

SURVEYOR'S CERTIFICATION

UNLY \hat{x}^{-1} | diagon, x^{-1} , a formed participant and survivor x the extra of Cartain, in the ratio of the first production participation of the extra of a constraint of a constraint of the extra of the

Should a Walle of Company to 2015 for and an area of the Sanger to 2015

RECOPDING:

o latrodic fee you must be less bosed syden, only then howevers at the less feeling or no reset may no any direct or him to the less proper from the think his proper from the see these meson. Mode comment of the first of th

2

TOTAL COMMENSATION OF THE PARTY OF THE PARTY

ANNEXATION PLAT, KARMAN LINE ADDITION NO. 5

A PORTION OF THE (1974). SEC. 11, 141/12, 12, 1155, R65W.

N1/2 EC. 7, 11/2 E, 1155, R64W, GHP P.M.,
COUNTY OF IL, PAGE, CROGODO

COUNTY OF IL, PAGE, CROGODO

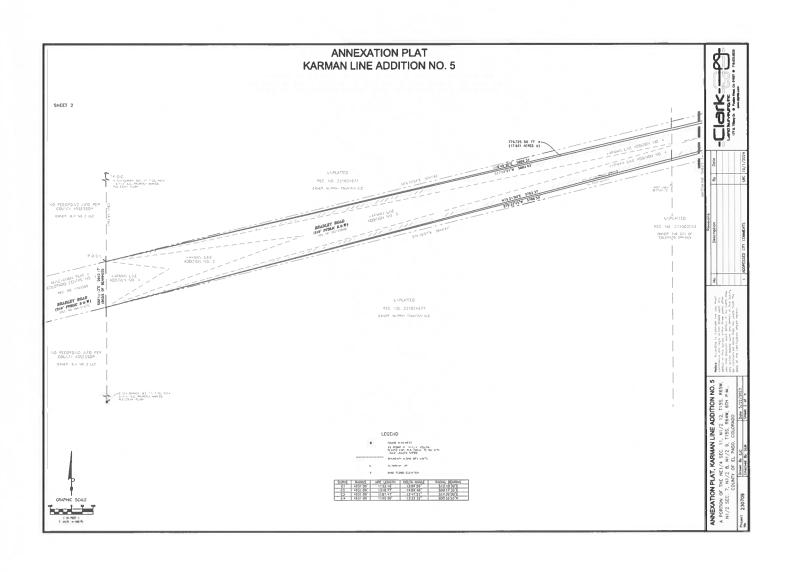
THE COUNTY OF IL, PAGE, CROGODO

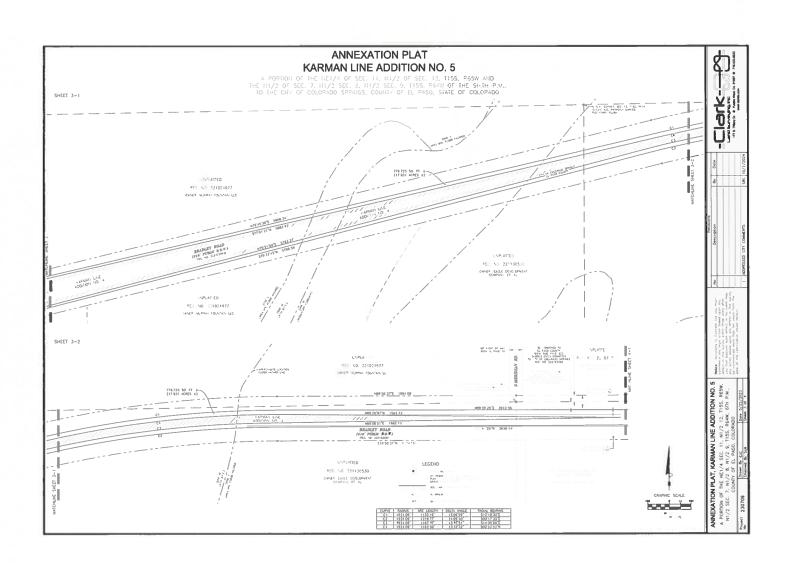
THE COUNTY OF THE PAGE


THE COUNT

un Bradf of the CPs of Essentis Springs. The union operation objects for Fing the papers string proceeding and to Trafferent LME (COSTON NO. 1)

The provides of the rise precents which see this public paramet subsect to us unbodies note to bothed by the City of Country Georgia Shreep, D. Press Confy, Country, or province or a configuration for the American Shreep, Shreep,







<u>Mayo</u>	or's Action:			
	Approved on	, based on the following objections:		
	4			
			200	
	<u> </u>	Blessing +	Solale.	
		Blessing A. Mobolade,	Mayor	
<u>Coun</u>	cil Action After Disapproval:			
	Council did not act to override the Mayor Finally adopted on a vote of	, on		
	Council action on	_ failed to override the f	Mayor's veto.	
ATTE	ST:	Randy Helms, Council	President	
Sarah	B. Johnson, City Clerk	S A BAILLY		

CAO: <u>Ms</u>

TO THE CITY OF COLORADO SPRINGS THAT AREA KNOWN AS KARMAN LINE ADDITION NO. 5 ANNEXATION CONSISTING OF 17.83 ACRES LOCATED ALONG EXISTING BRADLEY ROAD." was introduced and read at a regular meeting of the City Council of the City of Colorado Springs, held on January 14, 2024; that said ordinance was finally passed at a regular meeting of the City Council of said City, held on the 28thth day of January 2025, and that the same was published by title and in summary or in full, in accordance with Section 3-80 of Article III of the Charter, a newspaper published and in general circulation in the Gazette, at least ten days before its passage.

IN WITNESS WHEREOF, I have hereunto set my hand and affixed the seal of the City, 28th day of January 2025.

Sarah B. Johnson, City Clerk

1st Publication Date: **January 17, 2025** 2nd Publication Date: **February 3, 2025**

Effective Date: February 8, 2025

Initial: